Vermont Agency of Transportation

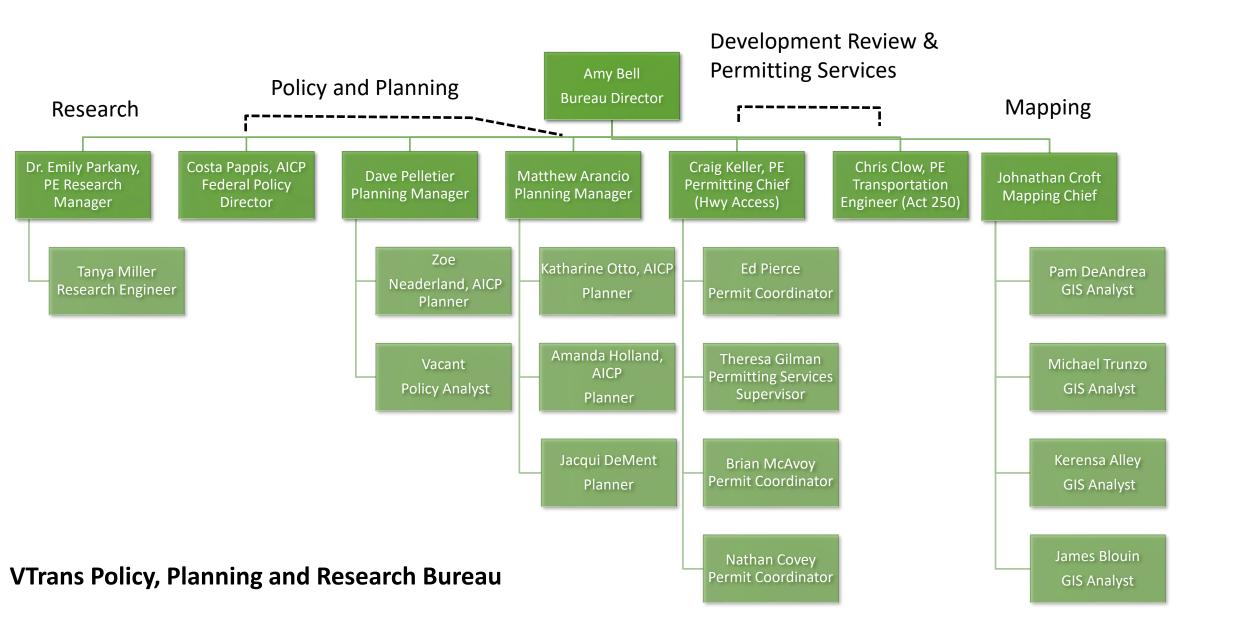
Policy, Planning & Intermodal Development Division

Policy, Planning and Research Bureau Overview

AMY BELL, BUREAU DIRECTOR

JANUARY 12,2023






Policy & Planning

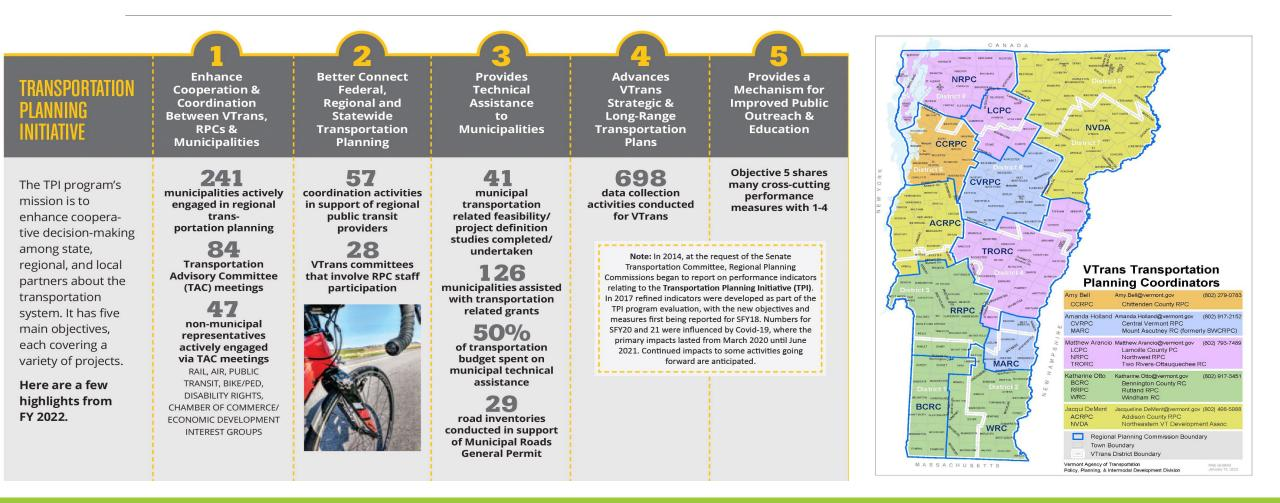
- Statewide Plans and Legislative Studies
- Federal Policy Development and Grant Applications
- Better Connections Grant Program
- Transportation Planning Initiative
- U.S. 2 Williston & Moretown-Middlesex & U.S. 4 (Hartford-Woodstock) Corridor Management Plans Underway
- Long Range Transportation & Park & Ride Plan updates Underway
- Transportation Equity Framework Underway
- National and International Coordination
- FAST Act & IIJA Rule Making Monitoring and Implementation

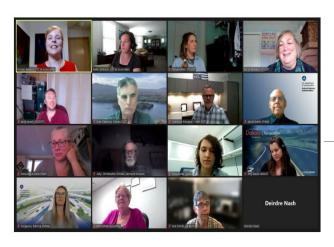
GUIDANCE DOCUMENT: ART INSTALLATIONS ON STATE TRANSPORTATION FACILITIES





Transportation Planning Initiative (TPI)






Eight State Virtual Research Peer Exchange

Dynamic Cone Penetrometer Data Analysis External Research Project

Final Report Available



Asphalt Stripping External Research Project Testing



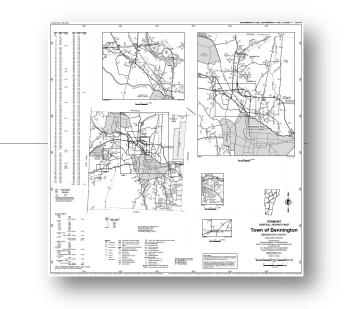
Hybrid Annual September Research and Innovation Symposium

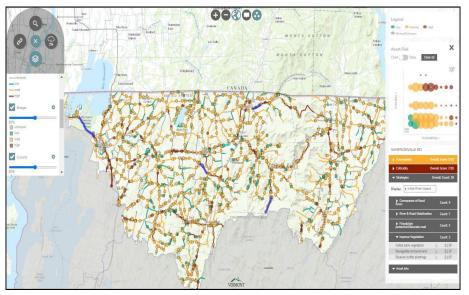
Research Section

- Federally mandated research program
- Five research projects completed this year, seven active projects
- Technical Transfer through Hybrid VTrans Research Symposium & Newsletter
- Transportation Research Collaborative, expanding to other VT Institutions
- New England Transportation Consortium, Transportation Research Board (TRB) and American Assoc. State Highway Transportation Officials (AASHTO) participation

Mapping Section

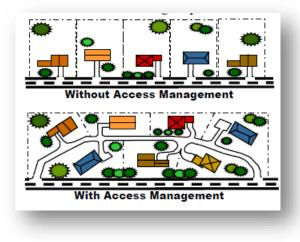
- Town Highway Maps
- Annual Town Highway Mileage Certificates
- Maintains statewide road centerline GIS data used by municipalities, regions and state
- GIS and data analysis to support other agency activities
- Town highway reclassification
- Maintain Transportation Resilience Planning Tool and expand to include rail corridors



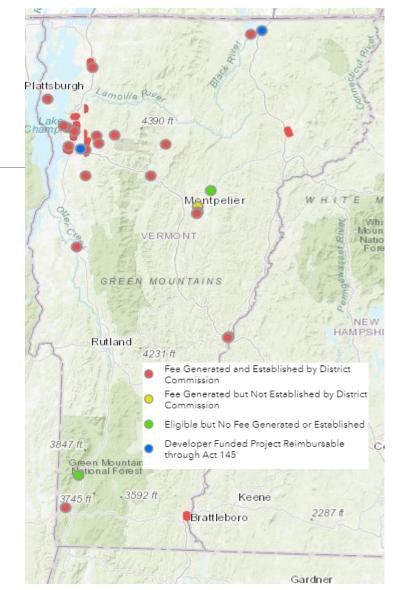


Development Review & Permitting Section

 Permits to Work in State Highway Right-of-Way (Section 1111 Permit)



- Act 250 Application Review
- Act 145 (2014)Transportation Impact Fee management



Location of Transportation Projects with Act 145 Impact Fees

Section Contacts & Topical Directory

Contact	Topics
Amy Bell Policy, Planning and Research Bureau Director 802-279-0783	 Bureau Management Automated Vehicles Legislative Studies
Amy.Bell@vermont.gov	
Dave Pelletier Policy Manager 802-595-9675 Dave.Pelletier@vermont.gov	 Statewide Transportation Planning Modal Plans National & International Policy Coordination Statewide Travel Demand Model
Matthew Arancio Planning Manager 802-793-7489 <u>Matthew.Arancio@vermont.gov</u>	 Transportation Planning Initiative Chittenden County RPC and Metropolitan Planning Organization Better Connections Program Corridor Planning
Costa Pappis, CPM, AICP CTP Federal Programs Manager 802-793-5049 <u>costa.pppis@vermont.gov</u>	 Federal Grants IIJA Rule Making Monitoring and Implementation Legislative Coordination
Johnathan Croft Mapping Section Chief 802-828-2600 johnathan.croft@vermont.gov	 Town highway maps and mileage certification Roadway re-classification GIS for Transportation
Craig S. Keller, P.E. Chief of Permitting Services 802-279-1152 <u>craig.keller@vermont.gov</u>	Permits to Work in State ROW (Section 1111 Permit)
Christopher Clow, P.E. Transportation Engineer 802-522-4901 <u>christopher.clow@vermont.gov</u>	 Act 250 Traffic Impact Study Review Act 145 Transportation Impact Fees
Dr. Emily Parkany, P.E. Research Manager 802-272-6862 emily.parkany@vermont.gov	 Agency research projects Research Project Management Northeast and US National Research Programs