# Wetland Acquisition and Restoration

Will Duane Land Acquisition Coordinator January 12, 2024



The mission of the Vermont Fish & Wildlife Department is the conservation of our fish, wildlife, plants and their habitats for the people of Vermont

- 150+ Wildlife Management Areas and Streambank Management Areas statewide
- 100 years+ of public land ownership totaling over 130,000 acres
- VDFW is the largest single owner of wetlands in Vermont
- Conservation for habitat, public access, water quality, and flood resiliency



#### **Types of Flood Resiliency Activities**

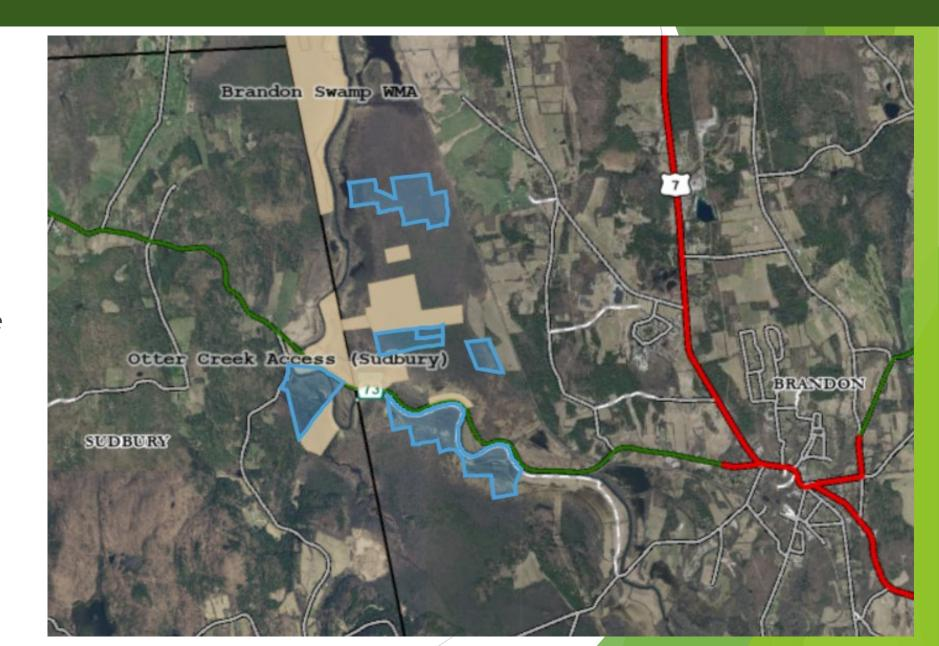
- Wetland Property Acquisition
- Floodplain Property Acquisition
- Wetland Restoration
- Streambank Property Acquisition
- Assessment and Technical Assistance for Municipalities
- VFWD State Wildlife Grants, Habitat Stamp funds and Watershed Grants to replace undersized culverts and to remove unwanted dams



#### Brandon Swamp WMA

- 600 Acres+ public land with a growing footprint
- Most biologically diverse swamp complex in New England
- VT Conservation Design as a Landscape Scale Site of highest priority for Interior Forest Blocks, Connectivity Blocks, Surface Water and Riparian Areas, and Wildlife Connectivity

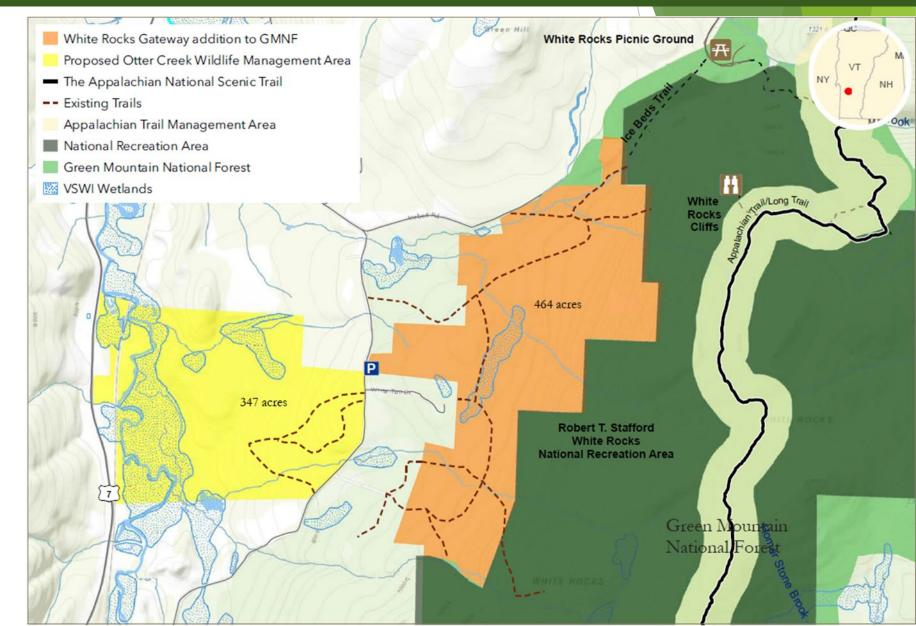




#### **Otter Creek WMA**

- 350 Acres Total
- 100 Acres of wetland and flood plain
- Upstream From Historic Wallingford Village.

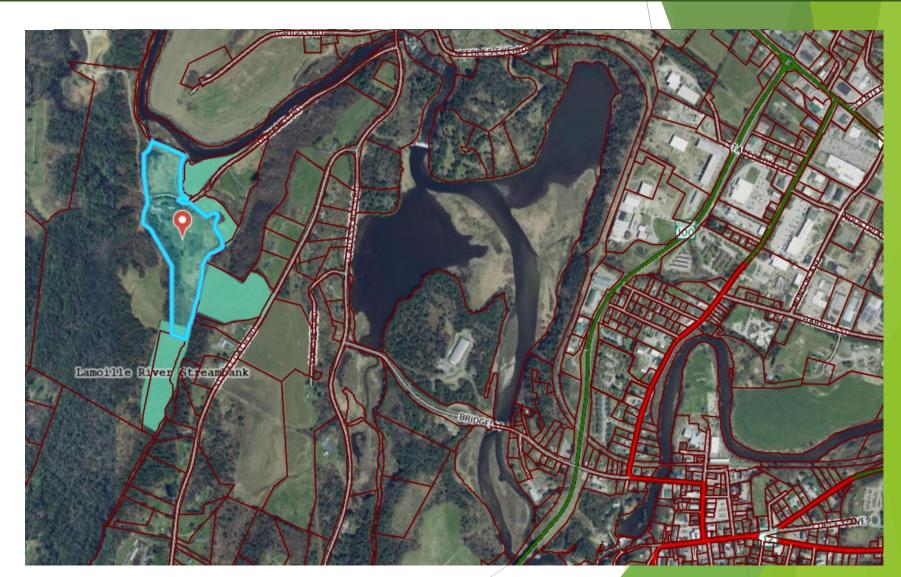




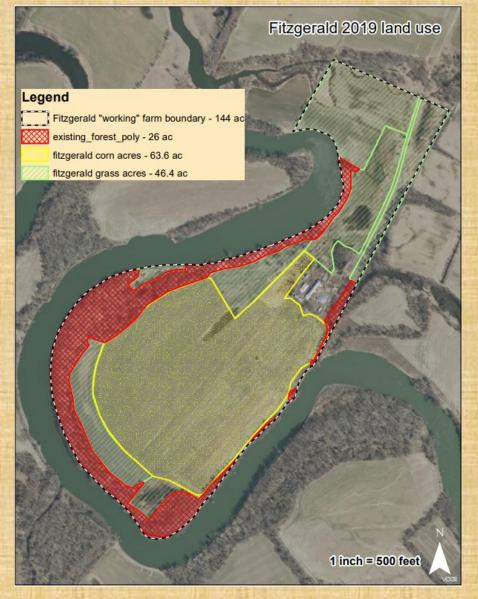
#### **Flood Buyouts**

- Upper Missisquoi in Troy - 78 Acre FEMA parcel and farmland
- 2 Parcels in Morristown on Lamoille River





#### <u>Intervale WMA – Fitzgerald Farm</u> <u>124 Acres – 100 Restorable</u> <u>Colchester, VT – Winooski River Sub-Basin</u>







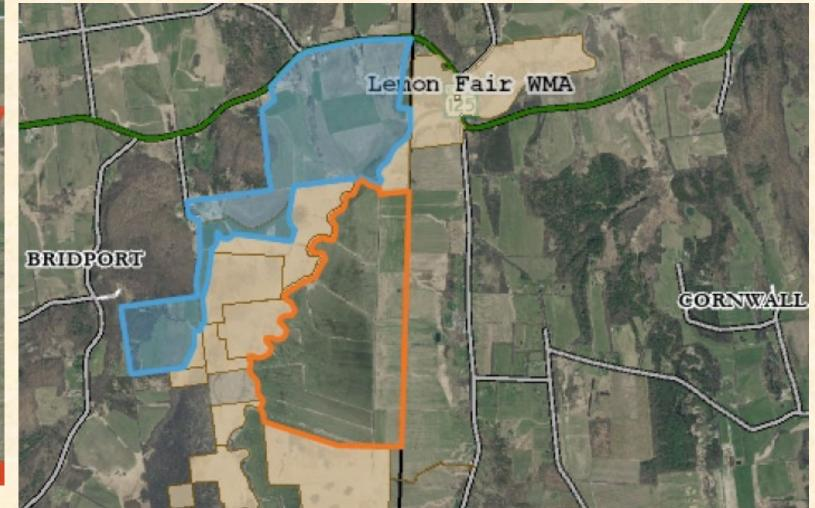


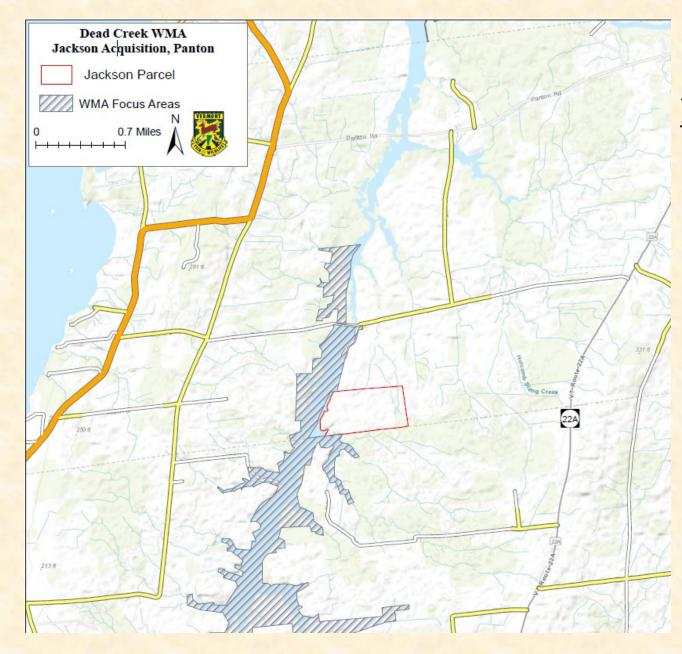




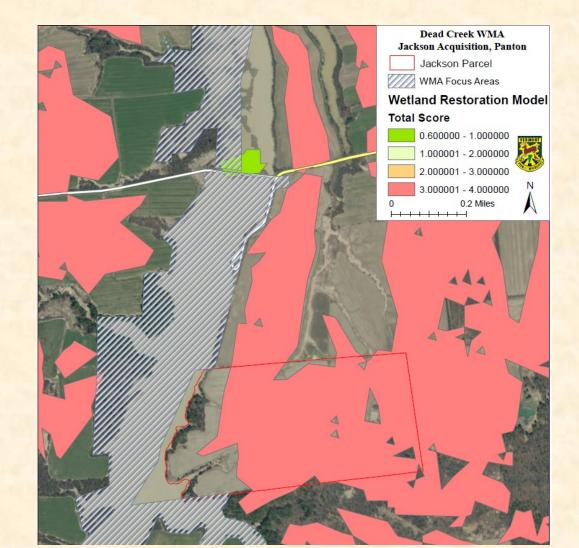


## <u>Lemon Fair WMA - Quesnel Parcel</u> <u>322 Acres – 322 Restorable</u> <u>Bridport, VT – Otter Creek Sub-Basin</u>



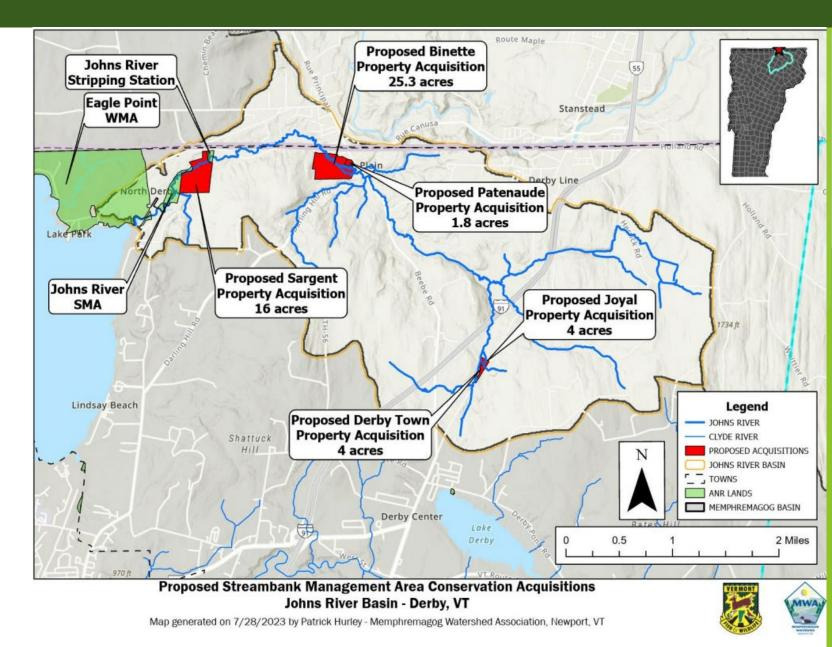


## Dead Creek WMA - Jackson Parcel <u>124 Acres – 119 Restorable</u> Panton, VT – Dead Creek Sub-Basin



#### Johns River

- 6 planned cquisitions along the Johns River
- Restoring riparian areas, wetlands, and floodplain
- Increasing public access and resiliency





# Vermont Duck Stamp Program

- First stamp released 1986
- <u>\$4.5 million raised by stamp sales</u>
- <u>12,000 acres of wetlands conserved through</u> <u>nearly 100 projects</u>



THE VERMONT DUCK STAMP 1986 – 2016 11,992 acres conserved • \$4.5 million raised

(ter)

X





LCBP/EPA-Funded Wetland Acquisition and Restoration Grant





DEPARTMENT OF ENVIRONMENTAL CONSERVATION



## **Additional Wetland Conservation Funding**

- Vermont Habitat Stamp
- US FWS Pittman Robertson Act Funds
- Vermont Housing and Conservation Board
- Private Fundraising