Vermont's GIS / H.657

Senate Committee on Finance

John E. Adams Vermont Center for Geographic Information (VCGI) April 2024



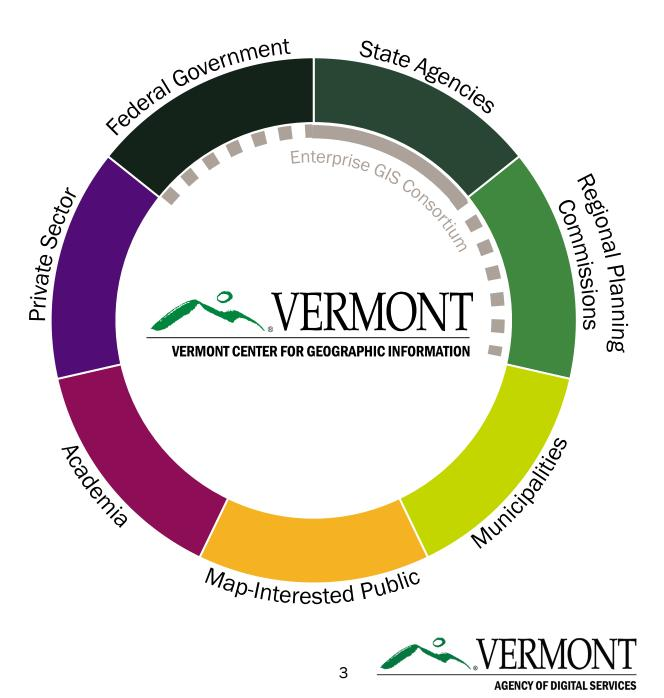
VOLUNTEERS Rich



Purpose

10 V.S.A. Chapter 8: Geographic Information

The Vermont Center for Geographic Information (VCGI) was created to develop and implement a "comprehensive strategy for the development and use of a geographic information system."





What VCGI Does



BUILD


Foundational Datasets (Spatial Data Infrastructure)

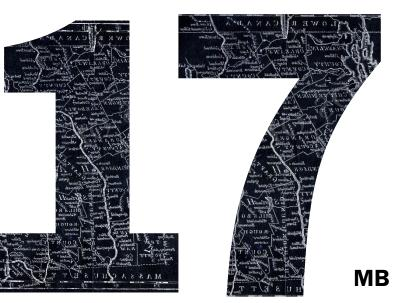
LEAD

Development and use of Statewide Geographic Information System (GIS) and the Coordination it requires

EMPOWER

Data access, visualization and use.



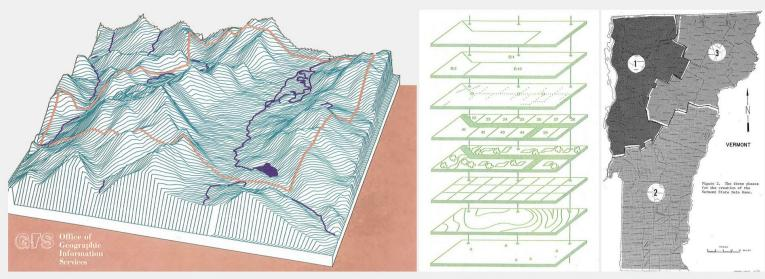






30 Years of Mapping

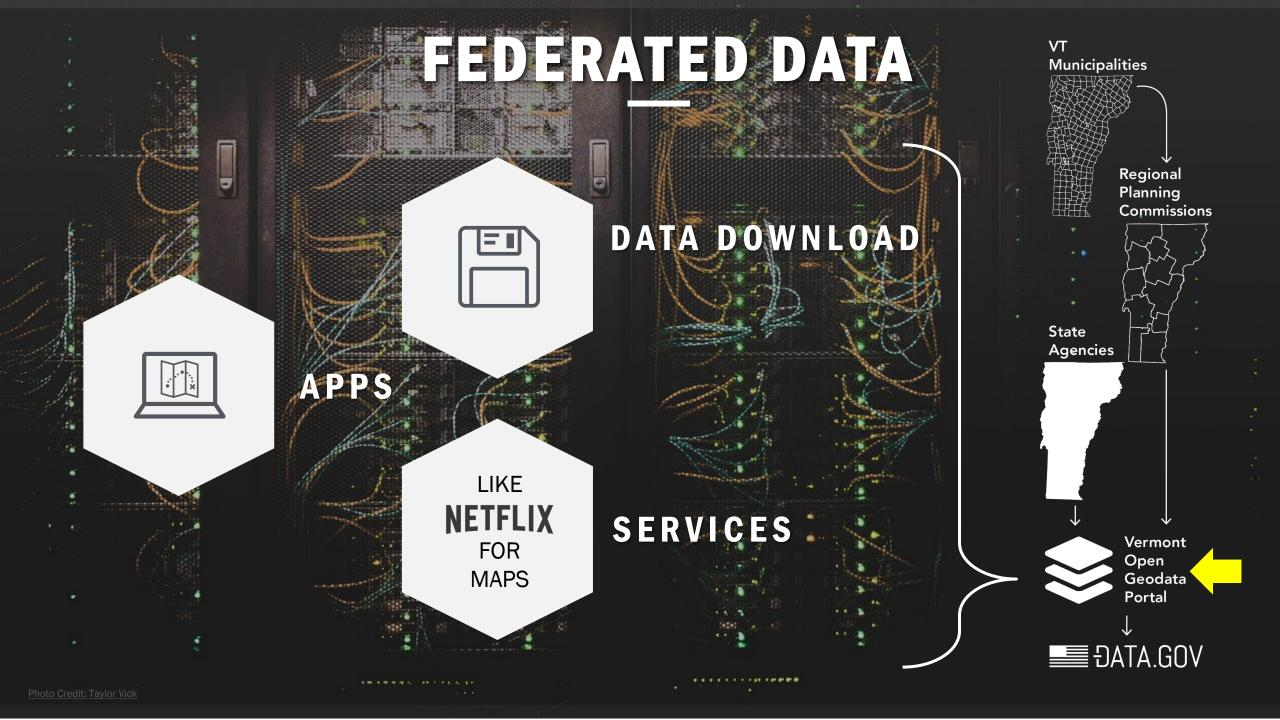
2022 marks the 30th anniversary of the passage of Act 258 which created the Vermont Center for Geographic Information, a part of the Data Division at the Agency of Digital Services. In 1992, staff (snail) mailed an average of three orders a week with floppy disks containing 17 MB of data. At the time, the Center estimated that demand for data over the next couple decades would grow a rate of 2%-10% annually, which (at the high end) would result in well under 2,000 users. These forecasts were off, as we now see over a half million visits a year from over 80,000 users accessing over 20TB of data. In three decades, maps and spatial data have expanded from the niche world of tech-savvy geographers in academia and physical maps to a basic government service expected by the public, easily accessible online. The growth and success of GIS in Vermont can largely be attributed to the collaboration of more than 20 different partner agencies, regional planning commissions, and others outside of government contributing to over 1000 datasets to the Open Geodata Portal. This group is now known as the Vermont Enterprise GIS Consortium.




Early Vermont GIS Work: 1990's GIS for Vermont Communities: Applications and Concepts (left), 1989's VGIS Report to the Legislature (center), and 1983's The Creation of the Vermont State Database are all available at the History of GIS in VT page at vcgi.vermont.gov.







Spatial Data Infrastructure



Digital Orthoimagery Elevation **Governmental Units Cadastral** (Parcels) Land Cover E911 Addresses (F911) Transportation (VTrans) Hydrography (ANR)





National States Geographic Information Council

See Geospatial Maturity Assessment Report Card

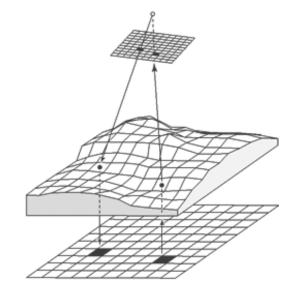



AGENCY OF DIGITAL SERVICES

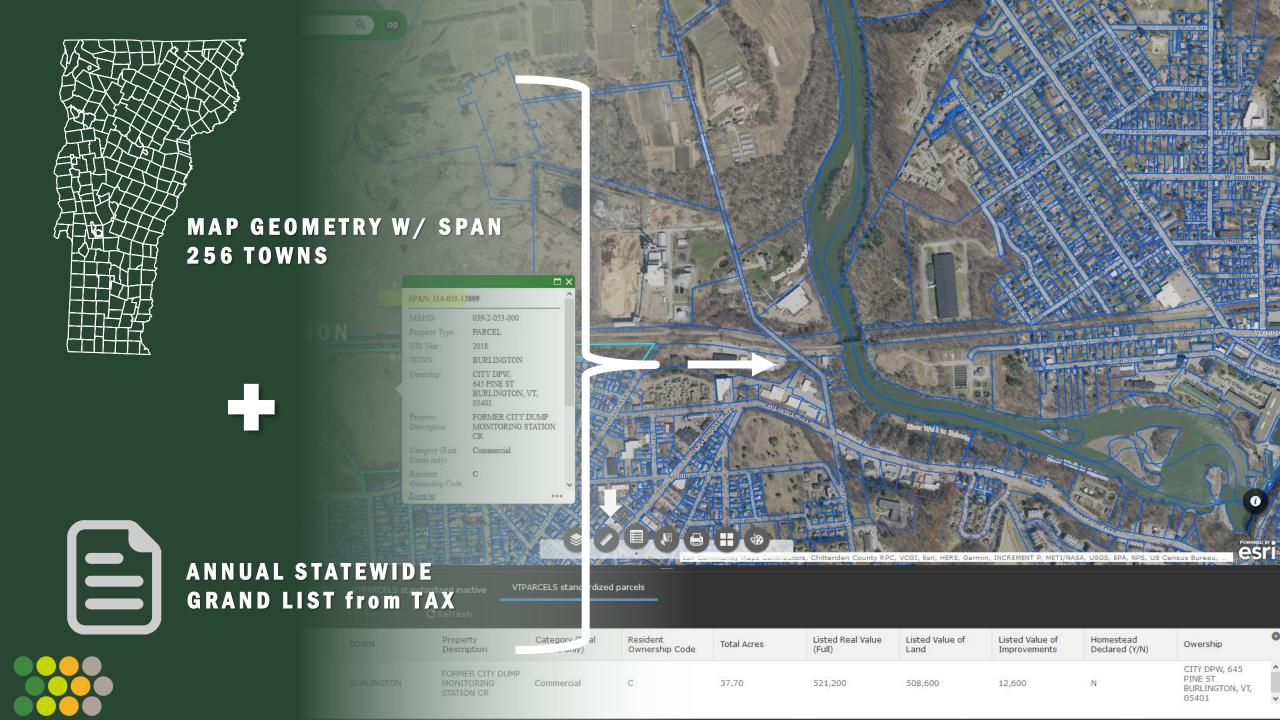
Orthophotographic Imagery

SPECIFICATIONS

- Color and Infrared
- Leaf-Off, No Snow, No Clouds

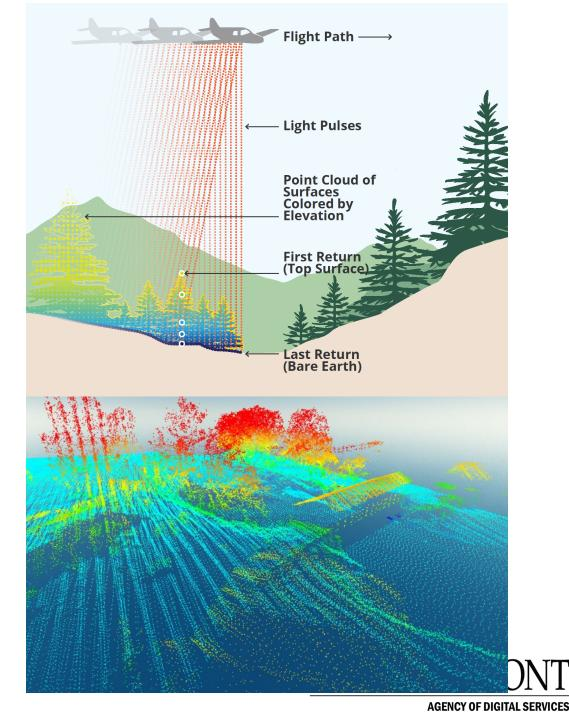





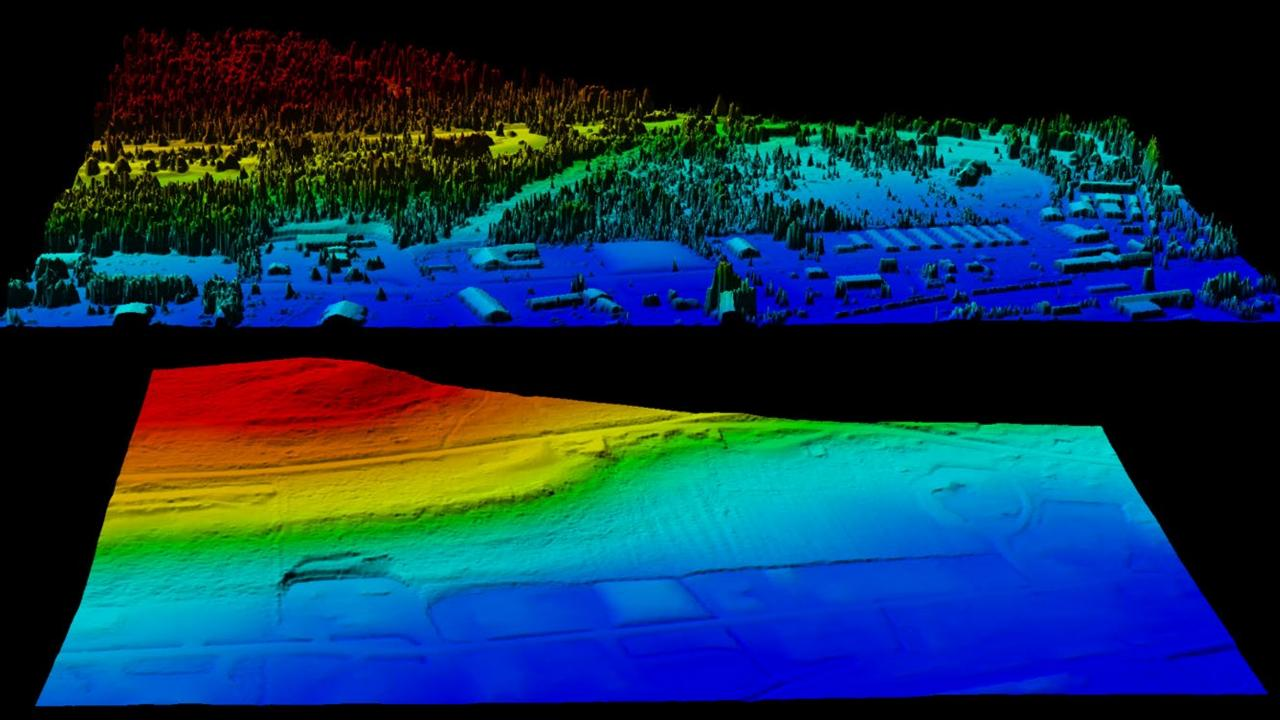


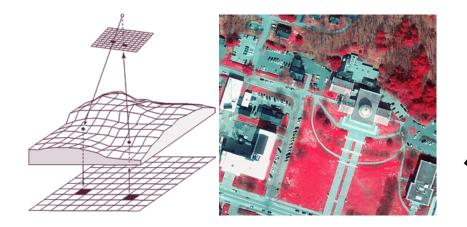
What is lidar?

Light Detection and Ranging (lidar) is a technology used to create highresolution models of ground and surface elevation. Lidar data are collected from aircraft using sensors that detect the reflections of a pulsed laser beam. The reflections are recorded as billions of individual points, which are processed into digital three-dimensional models of Vermont in formats readily accessible for use by state agencies, partners, and the public.

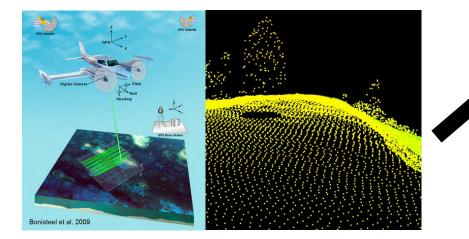








ORTHOIMAGERY











Thank

you Jarlath.

Thanks to the work of the <u>UVM Spatial Analysis Lab</u>, Vermont has the highest resolution land cover data in the country.



Vermont 2023 July Flood Map Viewer v.2.0 Internal Only

 $\vee \square \times$ Layers X Use this map to view before and after imagery of areas CAMBRIDGE, VT heavily impacted by the July 2023 flood. Layers may be **Oblique Photos** turned on or off to view more map features. How to use this tool: Enable the "Swipe" tool below by toggling the radio • button to view before and after imagery side-by-side. You Video may also recenter the map by clicking a preloaded location below. **Civil Air Patrol Imagery** Aerial Oblique Photo Points Swipe Leading layers Trailing layers July 11, 2023 1 of 1 Aerial Nadir Source: VOL ⊕ Zoom to < > = 2 of 4 Ground Photo Points Choose a location: Cabot - Main St. Ort.. East Barre - Landsli. Buildings - Residential/Non-Residential SINGLE FAMILY DWELLING MOBILE HOME MULTI-FAMILY DWELLING CONDOMINIUM Cambridge - Grand... Hardwick - Ortho P... OTHER RESIDENTIAL SEASONAL HOME Other Parcels Jeffersonville - Gra.. Hardwick - Lamoille. **Active Parcels** Flood Depth (ICEYE) 12' - 16.417' Londonderry - N. M... Johnson - Farm Pos... 9' - 12' 6'-9 3' - 6 1'- 3'



FEMA Region 1 Coordination | Flood Depth + Extent Not for Public Distribution



↓ GIS Data

3D View

2D View

2D Compare Pre-Post

Vermont 2023 July Flood Map Viewer v.2.0 Internal Only

2D View 2D Compare Pre-Post

↓ GIS Data

3D View



3D Impact Assessment | Building Type + Flood Extent Extruded E911 Buildings, Symbolized by Residential or Non-residential



Parcels & Right-of-Way Mapping







Telecommunications & Connectivity

Search, View and Use Telephone, Mobile Wireless, and Broadband Data



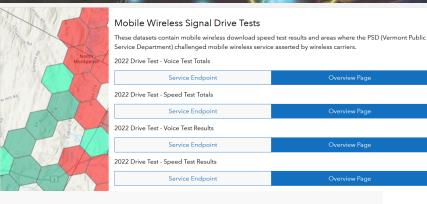
Utility Poles and Lines

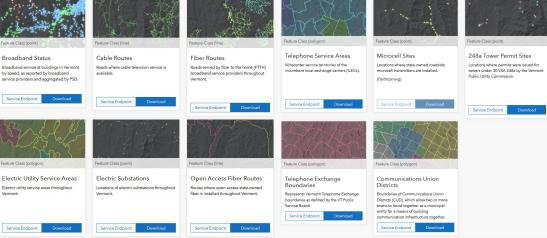
These datasets contain point and line features representing utility poles and lines as provided by their management entities.

Data reflect information made available to the Public Service Department and are maintained by each respective management entity--see individual items for details.

Green Mountain Power (GMP) Poles

Service Endpoint	Download Page		
Green Mountain Power (GMP) Lines (Includes Overhead and Underground)			
Service Endpoint	Download Page		
Vermont Electric Cooperative (VEC) Poles			
Service Endpoint	Download Page		
Vermont Electric Cooperative (VEC) Lines			
Service Endpoint	Download Page		
Washington Electric Cooperative (WEC) Poles			
Service Endpoint	Download Page		
Washington Electric Cooperative (WEC) Lines			
Service Endpoint	Download Page		







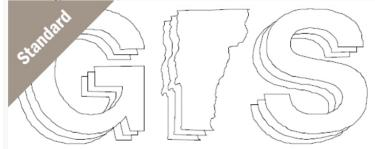
https://geodata.vermont.gov/pages/telecom

AGENCY OF DIGITAL SERVICES

Vermont Utility Pole GIS Data Standard

VT GIS Standard

Wednesday, December 9, 2020 - 12:00



The purpose of the VT GIS Pole Data Standard is to foster a uniform system for pole information. It is designed for all utilities and telecom organizations to effectively plan and manage their infrastructure over time. The Standard identifies the type and form of information about utility poles that are most useful. This can be used to guide decisions about what information to collect and maintain on these assets.

Applicability

This Standard is for use by all of Vermont's pole-owning utilities and telecom organizations and their consultants or contractors.

Maintenance

The Vermont Department of Public Service is the steward for the Standard. Individual pole owners are responsible for the datasets related to poles they own.

Adoption

Nothing in this Standard requires its adoption, either in whole or in part, by any entity, including pole owners or other users. File <u>VT Pole Data GIS Standard</u> (238.18 KB)

https://vcgi.vermont.gov/document/vermont-utility-pole-gis-data-standard

Fields

Field	Data Type	Description
Latitude	Double	Coordinate
Longitude	Double	Coordinate
OBJECTID	Object ID	Sequential
CREATIONUR	String	The user or designer who created the facility
DATECREATE	Date	The date that the facility was created
DATEMOD	Date	The date that the facility was last modified
LASTUSER	String	The last user or designer to modify the facility
POLETAG	Text	Unique code assigned by pole owner
LOCATIONID	Text	Unique code assigned by pole owner
OWNER	Text	Pole owner Acronym
POLEHEIGHT	Long Integer	Height above ground level in decimal feet
CLASS	Text	Pole class
POLEMAT	Text	Pole Material
INSTALLDAT	Date	Installation date mm/dd/yyyy
COLLECTDEV	Short Integer	1,2,3
DEVPREC	Short Integer	1,2,3
POLEUSE	Text	Pole Use
MAINTENANC	Text	Utility responsible for service
TELROUTE	Text	Unique code assigned by pole owner
TELPOLE	Text	Unique code assigned by pole owner
JCTPOLE	Text	Y/N (Is Pole a Junction) (Default N)
SHAPE	Geometry	Table Mandatory
TRANSFRMR	text	Y/N
TRANSEXESS	Text	Y/N (Is there extra loop cable hanging)
GUYS	text	Pole to pole, Down, or N
ANCHORNEED	text	Y/N
HDWRATTACH	text	Y/N (cable amplifier, DSLAM, etc.)
RISERS	text	Y/N
CUSTDROPS	short integer	Quantity
TPTATTACH	text	Y/N (Third-party, other than ILEC)





Learn More: 2023 Year in Review

