
The National Flood Insurance Program, Flood Hazard Mapping, and Climate Resilience



Prepared for the Senate Committee on Economic Development, Housing & General Affairs October 19, 2023

Prepared by: Rebecca Pfeiffer, CFM Vermont NFIP Coordinator River Corridor & Floodplain Protection Program VT Agency of Natural Resources (VTANR)

# National Flood Insurance Program (NFIP)

Flood Insurance policies available to residents Floodplain Regulations enforced by communities Flood Hazard Mapping completed by FEMA Flood Hazard Mitigation Grants available to communities

#### Communities must <u>adopt</u>, <u>implement & enforce</u> flood hazard area regulations

Protection of public safety

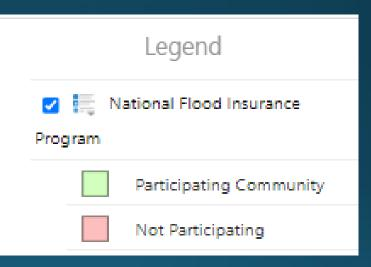
Photo credit: Bob Fitch @farminvt, from Montpelieralive.com

Reduce future flood damages & suffering

Photo credit: VTAO



#### Vermont NFIP Participation 7/2023



#### List of NFIP Participating communities available at: <u>https://www.fema.gov/cis/VT.html</u>

Map available from: <u>Flood Ready Vermont</u> Atlas

## State Role in Floodplain Management



Education & outreach

Provide recommended model regulations



Provide technical assistance to local communities



Assist towns to evaluate floodplain development compliance



Provide post-flood permitting and damage assessment assistance

# Getting Your Town Flood Ready



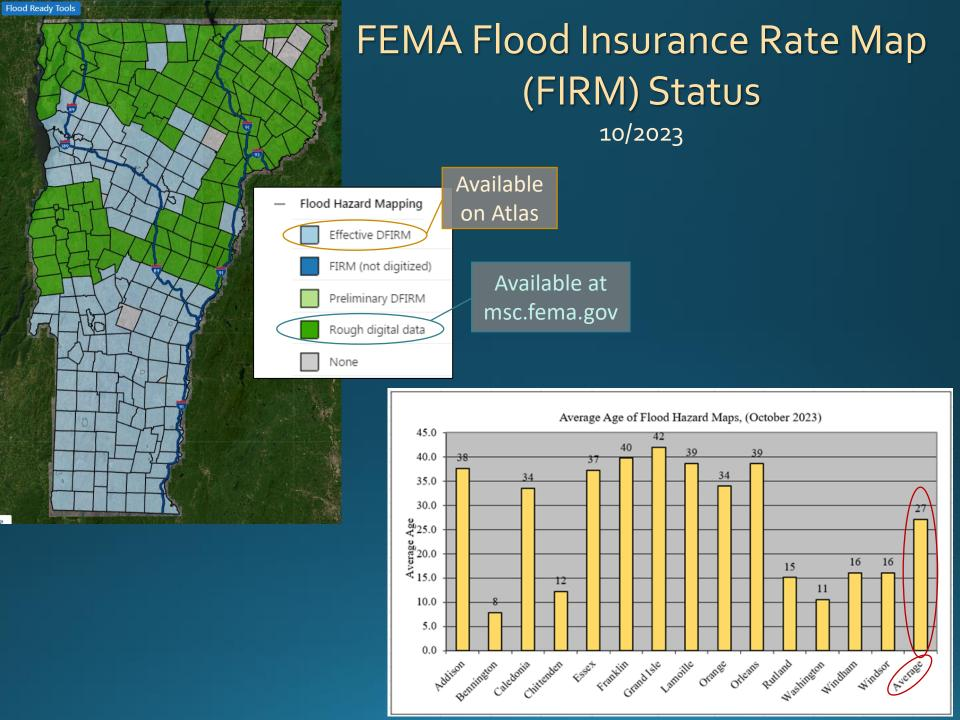
Come to discuss opportunities to make our communities safer.

# After flooding, communities <u>must:</u>

- Issue permits for all repair work
- Make Substantial Damage Estimates for buildings
- Require mitigation for substantially damaged buildings



- Substantial Damage is when the repairs needed to bring a building to its pre-damaged condition would equal or exceed 50% of the pre-damaged market value of the structure (not including land).
- Substantial Damage means that the building must meet the community's current flood hazard regulations.
- Substantial Damage Estimates are required even if the building doesn't have flood insurance!





## GET READY FOR **NEW FEMA MAPS**





In this example, the purple areas are current Zone A and the blue lined areas are proposed new Zone A. Notice that the new Zone A is more detailed and often changes which areas of land are considered at a high risk of flooding.


### \*Prep deadline is approximately 4 months prior to new map effective dates

https://floodtraining.vermont.gov/protection-tools/getready-new-fema-flood-insurance-rate-maps#status

## Protection of Floodplains & River Corridors

#### **ANR River Corridor**

- The Vermont Agency of Natural Resources has statewide mapping available of River Corridors
- River Corridors account for future river erosion and adjustment



ANR Natural Resource Atlas http://anrmaps.vermont.gov/websites/anra5/

Visit: MORE INFORMATION For complete details on Substantial Damage requirements, se

For complete details on Substantial Damage requirements, see FEMA's Substantial Improvement/ Substantial Damage Desk Reference Guide (P-758):

www.fema.gov/media-library/assets/documents/18562

For more resources for local officials, please go to VTDEC's *After the Flood* website:


https://dec.vermont.gov/watershed/rivers/rivercorridor-and-floodplain-protection/after-a-flood For questions, please contact your local VT DEC Regional Floodplain Manager at:

https://dec.vermont.gov/sites/dec/files/wsm/rivers/d ocs/floodplain\_mngr\_regions.pdf\_

Flood Ready Vermont (River Corridor FAQs, ERAF & More) : http://Floodready.Vermont.gov

Vermont Rivers Program (Municipal Assistance): http://watershedmanagement.vt.gov/rivers/htm







Rebecca Pfeiffer, CFM Vermont NFIP Coordinator; State Floodplain Manager Rebecca.Pfeiffer@Vermont.gov, 802-490-6157