Vermont Agency of Transportation

Operations & Safety Bureau (OSB)

JOSHUA SCHULTZ, OSB DIRECTOR

JANUARY 2023



Agency Strategic Plan

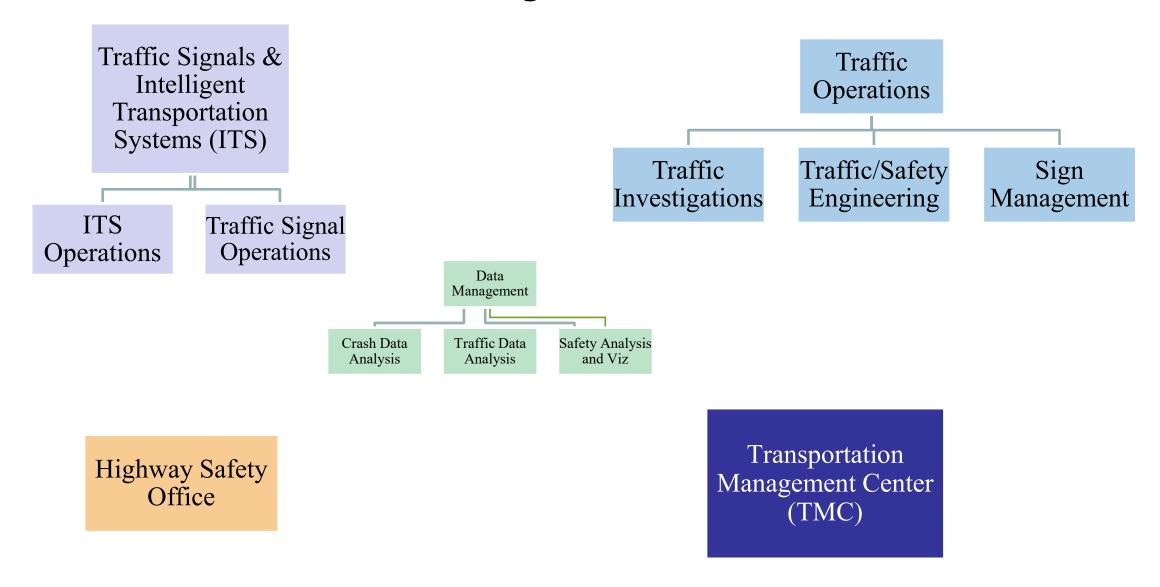
MISSION

Provide for the safe and efficient movement of people and goods.

VISION

A safe, efficient and multimodal transportation system that promotes
Vermont's quality of life and economic wellbeing

OSB Organization



Key OSB Principles



- Customer focused
- Data Driven
- Use existing footprint
 - Efficiency
 - Preserving capacity
- Safety
- Multimodal
- Cross-jurisdictional

Key Initiatives

 Development of Data Analysis and Production Section

- Revamped Highway Safety Improvement Program (HSIP)
 - Data-driven, solutions focused on where the problems are
- Improved Traveler Information System via VT511



Highway Safety Improvement Program (HSIP)





Data Driven Funding Allocation

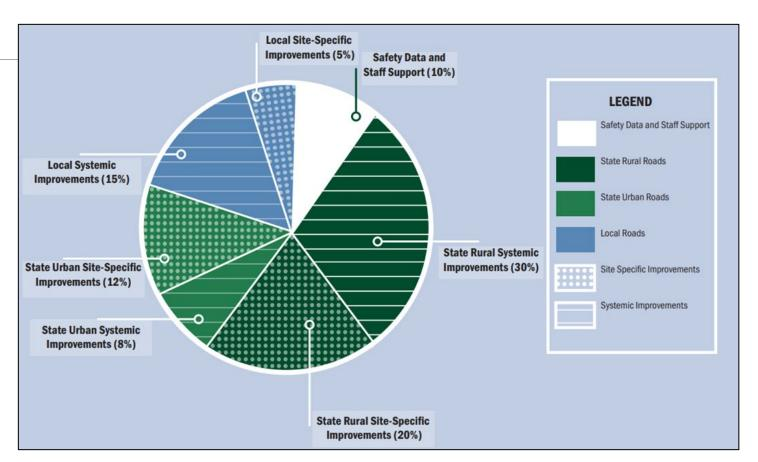
Goal: 90% Construction/10% Non-Construction

Change in safety project origination and selection,

Data light in the past (VPSP2 Adjacent)

Balanced and aligned portfolio of project funding

- Systemic & Site-specific
- Urban & Rural Split
- State & Local Split





Transportation Management Center & ATMS/511



- 24/7/365 Operational Awareness, Warning, Maintenance Support
- •Greatly enhanced public support tool: navigation, data layers, camera access
- •Key element of AOT's Emergency Response profile



Objectives for Typical Operating Conditions









Every Day

- Provide timely and accurate traveler information
- Optimize the operation of existing traffic controls (signals, signs, lines) to reduce delay

Challenging Weather

 Use technology to better manage snow and ice control

Objectives for Unanticipated Travel Disruptions



- Provide timely and accurate traveler information and advance warning
- Develop/improve situational awareness of <u>real time</u> operating conditions
- -Quickly deploy response/mitigation
- Minimize duration of travel restrictions and closures
- Reduce potential for secondary <u>crashes</u>

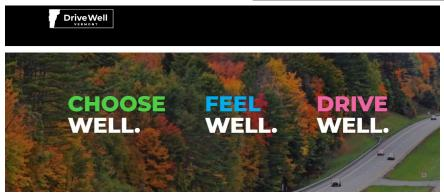
State Highway Safety Office

- Media Campaigns
- Law Enforcement Liaisons, Impaired Driving
- Coordinator, Traffic Safety Resource Prosecutors
- Drug Recognition Expert (DRE) program
- Vermont Forensic Laboratory Program
- Education
- Distracted Driving
- Data

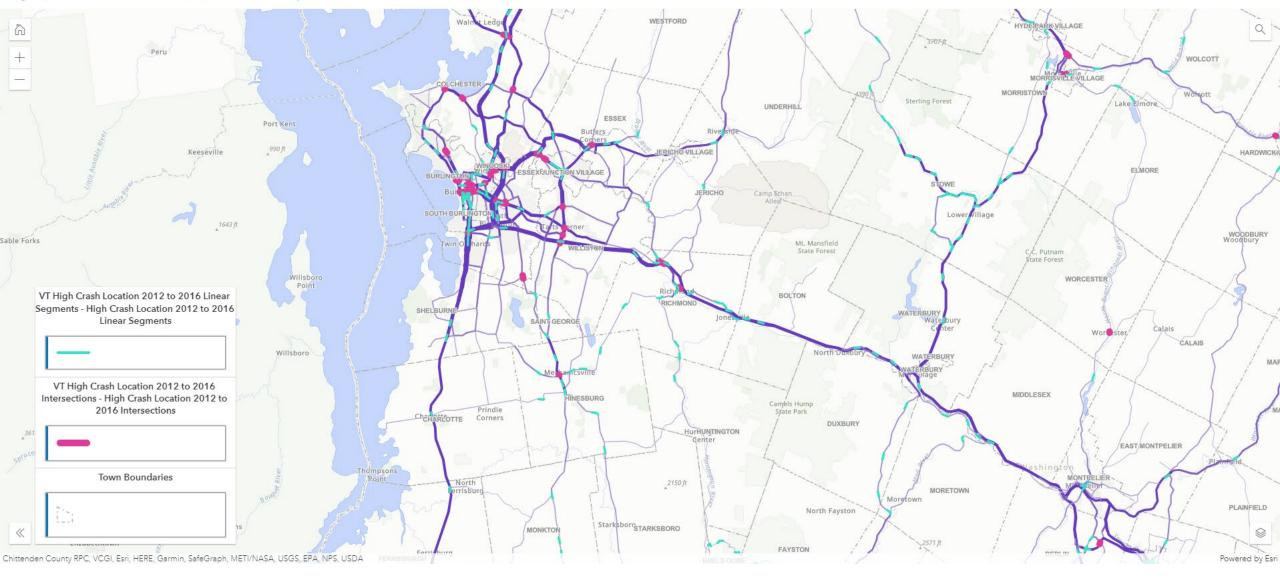








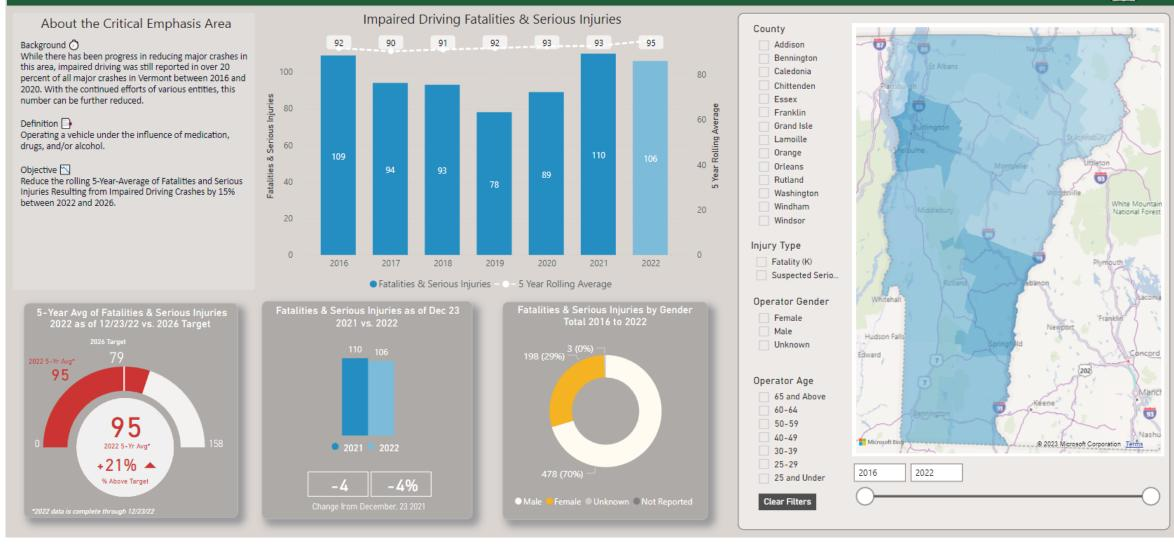
High Crash Locations 2012-2016 Interactive Map



This is an interactive map built from High Crash Location Intersections and Road segments. The feature layer hosting the segments was put together by the mapping unit but the application was constructed by OSB Data and Analysis section. The application is an alternative to the large PDF and table used previously. The interactive map index layers can be toggled on and off to show only intersections or road segments, Or both.

Impaired Driving - CEA 6 | Last Updated 12/23/2022





The Strategic Highway Safety Plan is a five-year plan put together by the State Highway Safety Office. The static nature of the plan does not always give planners and policy makers the up to the minute data needed for decision making. The OSB Data and Analysis team created the SHSP Dashboards to address these issues and to provide accessible, continuously updated data around the clock.

- Stowe area
 Presidents' Day
 big data (INRIX)
 probe data
 congestion and
 travel time
 study story map
- Built with Esri's ArcGIS Online Story Map platform
- Shows travel times and congestion score along VT-100 and VT-108 corridors over holiday weekend
- Includes interactive maps, charts, and other graphics
- Data is hosted in ArcGIS Online

Where was there congestion during the week?

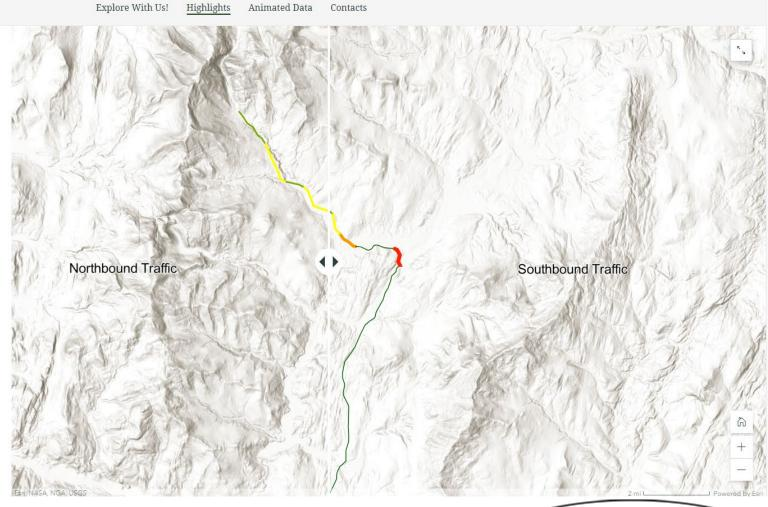
This map shows how often sections of VT100 and VT 108 were congested during February 17 to 23, 2022 (Presidents' Day week).

Sections of southbound VT-108 through Stowe village were congested for up to 18% of the active part of the day (6 AM - 8 PM) during the week.

Use the slider bar to look at northbound (left) and southbound (right) traffic.

Congested up to 18% of the week
Congested up to 10% of the week
Congested up to 5% of the week
Congested up to 2.5% of the week
Congested up to 1% of the week

Percent of the week that road section is congested during the daytime (6am-8pm).





Traffic Signals & ITS









Questions?

Joshua Schultz, PE Operations & Safety Bureau Director

Joshua.Schultz@Vermont.Gov

(802)371-8133