
### ORTHOPHOTOGRAPHY ACQUISITION

2/18/2022 John E. Adams, VCGI Director Agency of Digital Services Senate Committee on Corrections & Institutions



VERMONT CENTER FOR GEOGRAPHIC INFORMATION

VERMONT CENTER FOR GEOGRAPHIC INFORMATION





Orthophotographic Imagery An orthophoto is an aerial photograph or geometrically corrected ("orthorectified") such that the scale is uniform: the photo or image follows a given map projection. Unlike an uncorrected aerial photograph, an orthophoto can be used to measure true distances, because it is an accurate representation of the Earth's surface, having been adjusted for topographic relief, lens distortion, and camera tilt.



### Orthophotographic Imagery

#### 2021-2025 ACQUISITION PLAN

• Annual request of \$125k

### SPECIFICATIONS

- Color and Infrared
- Leaf-Off, No Snow, No Clouds
- Accuracy within 73.4cm meeting NSSDA accuracy
- 30cm resolution (15cm targeted area)
- Independent QA/QC

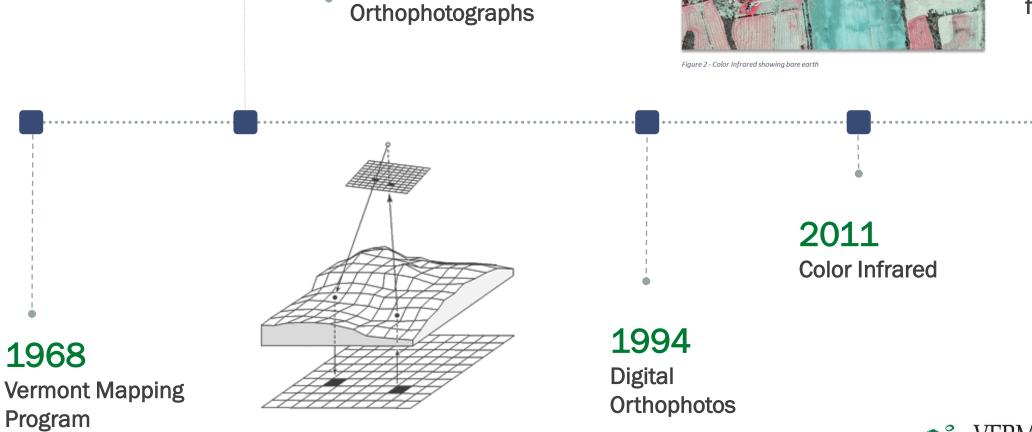
# History of Orthophotos in Vermont

1974



### 2016

VCGI Officially takes over duties from Tax Dept

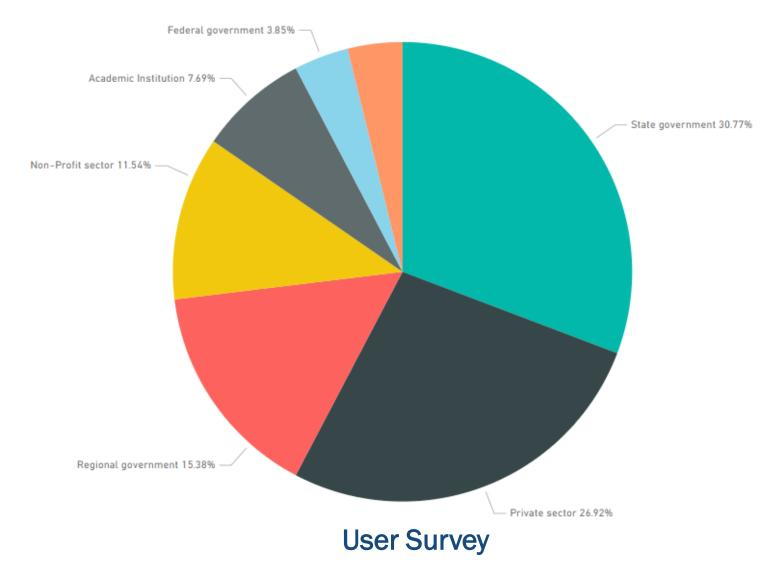




# Orthophotography Workgroup

### Members

- Steve Sharp VCGI
- Erik Engstrom ANR
- Johnathan Croft + Brad Herring -VTrans
- Jeremy McMullen + Tyler Hermanson
  E911
- Pam Brangan VADPA/Regional Planning Commissions
- Jarlath O'Neil-Dunne (UVM)
- Bill Hegman (Middlebury)
- Mark Day Vermont Society of Land Surveyors





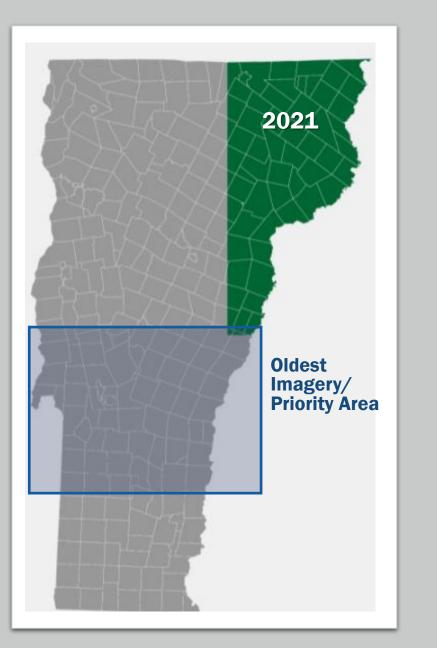


50cm resolution



# 15cm resolution





## **2021 Acquisition**

### 2022?

Weather and ground conditions (snow/leafout/flooding) will determine what we can collect.

## **Availability and Users**

### AVAILABILITY


- Free for use by all (including commercial uses)
- Imagery available for download & web service
- Uncompressed available on hard drives
  USERS
- State Agencies (AOT, DPS, Tax, ANR, AHS, E911, PSD, ACCD)
- Municipalities, RPCs and Federal Agencies
- Academia
- Private Sector (Engineers, Surveyors, Foresters, Attorneys, Landscape Architects Ecologists, and many more.)



**Download Imagery** 



### **Historic Imagery**



Learn more & access 1962 imagery



# Historic Imagery

VCGI is working with VTrans and VSARA to scan historic aerial photos. The focus is currently on holdings held by VTrans, which includes statewide 1:20,000 scale photos from 1974. Work on this project is planned for this summer.



# **Spatial Data Infrastructure**

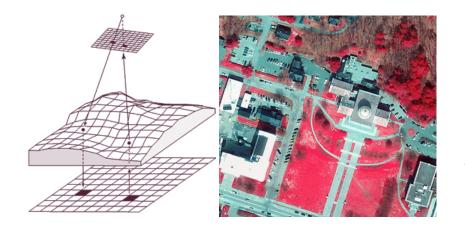


Elevation **Governmental Units** Cadastral (Parcels) Land Cover E911 Addresses Transportation Hydrography **Orthophotography** 









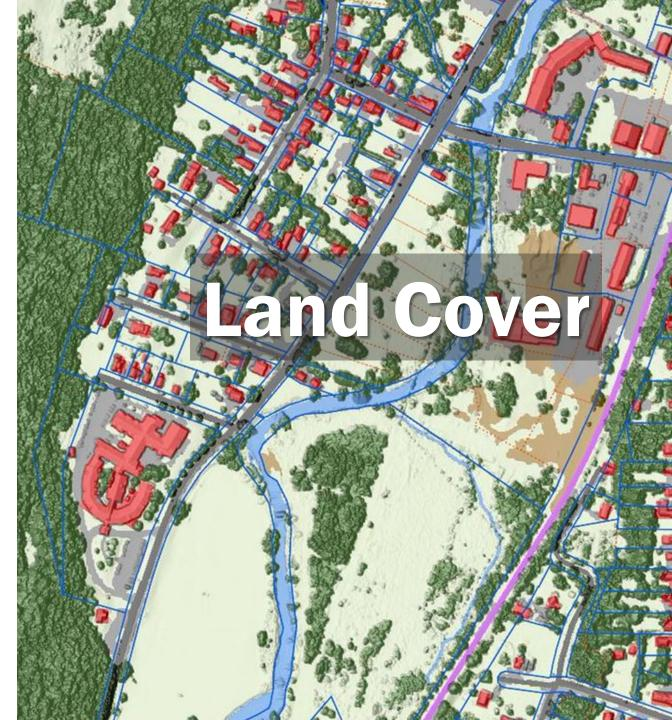


ORTHOIMAGERY

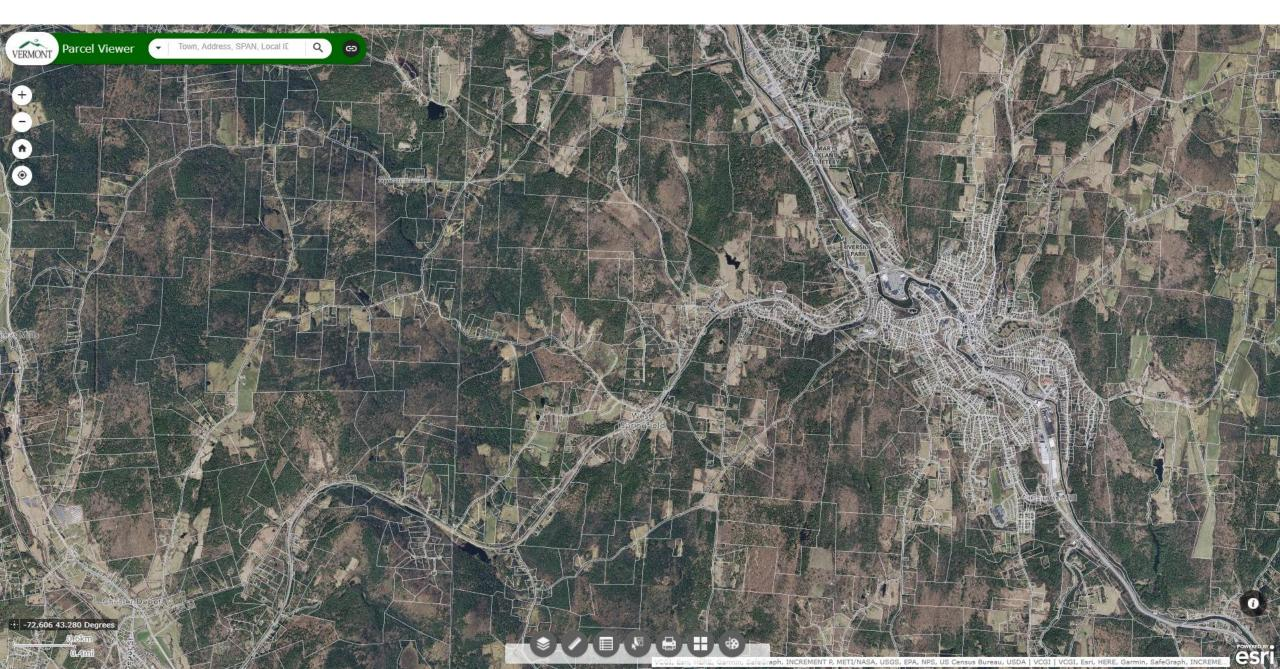








#### Access Parcel Viewer with Orthoimagery (zoom in to see imagery)



#### **SPAN Finder**

An Official Vermont Government Website

#### Agency of Administration

**Department of Taxes** 

Contact ~ Careers File Pav ~ Refunds ~ Forms ~ myVTax ~

#### **COVID-19: RESOURCES FOR TAXPAYERS**

Home

#### School Property Account Number (SPAN) Finder

COVID-19 Resources

#### Individuals

Forms & Instructions

Check My Refund Status

Who Needs to File?

Types of Filers

Filing Season Updates

How to File

Free File

Free Tax Preparation Assistance

File an Extension

Paying Tax Owed

1 BALDWIN ST, MONTPELIER, VT, 05602

Results:1

Multiple results may appear below, particularly for condominium properties. If this is the case, please review the list and identify your particular unit. Please contact your landlord if you can't find your unit.

**Property Information** ~

**1 BALDWIN ST, MONTPELIER** SPAN: 405-126-13202

DESCRIPTION: 0.27 AC & OFFICE BLDG

# X Clear search location -----STATE S

VERMONT

Q

# Learn More

- 2021 GIS Year in Review
- Interactive Map Viewer
- Tax Parcel Data Viewer
- Census: High Cost of a Low Count
- Historic Imagery
- Download Imagery
- vcgi.vermont.gov

john.e.adams@vermont.gov



