

Rob Evans Rivers Program Manager VT Department of Environmental Conservation







### Recap:

- 1. Flood hazard areas vs. river corridors
- 2. Current state of river corridor regulation
- 3. Gaps in regulation

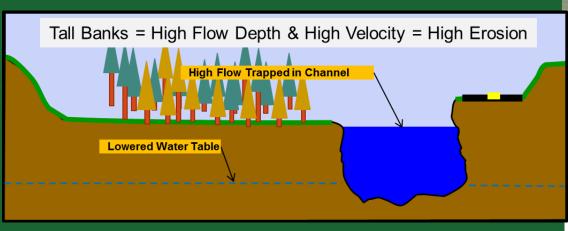


### Flood Hazard Areas: Inundation

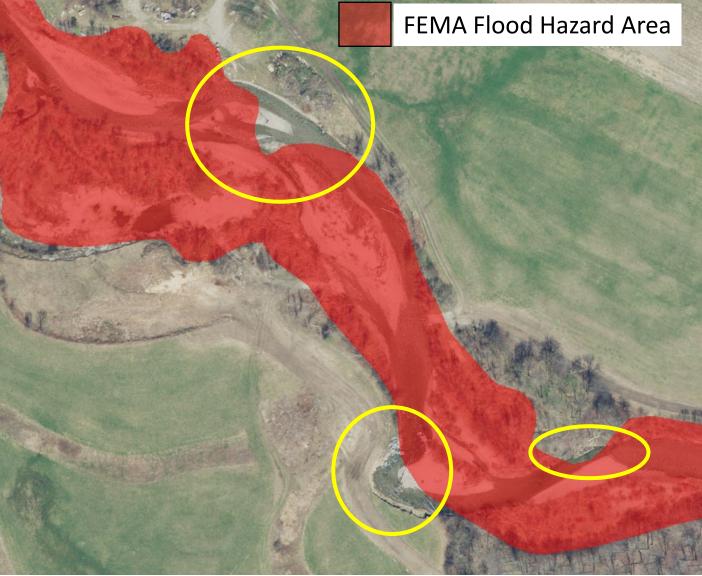


#### 厚

### Inundation Flood Hazard Maps Underrepresent flood risk



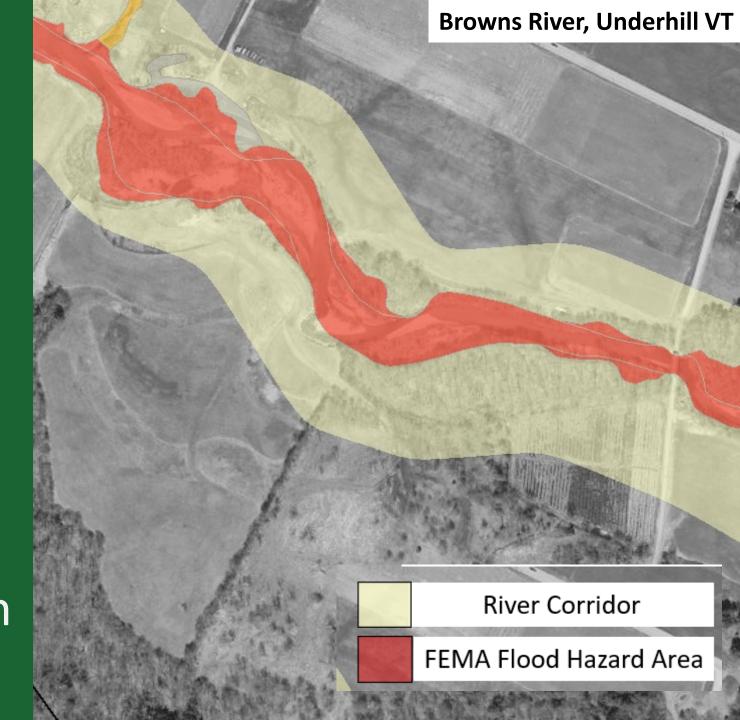
#### **Browns River, Underhill VT**





### River Corridors

factors the dynamic nature of rivers into planning and regulation







### Flood-related Erosion





**New encroachments** 

=

new bank armoring to protect to new encroachments...

=

Increased erosion to adjacent properties and infrastructure



Avoidance Strategies
& No Adverse
Impact Standards

 Act 250: Criterion 1D – Floodways
 River Corridor considerations since 2003



Avoidance Strategies
& No Adverse
Impact Standards

#### 1. Act 250 – Criterion 1D Floodways

 Flood Hazard Area & River Corridor Protection Procedure

### 2. State Flood Hazard Area & River Corridor Rule (2015)

- State-owned buildings and facilities,
- Required Agricultural and Silvicultural Practices, and
- Power generation/transmission facilities subject to the PUC Section 248 Process.

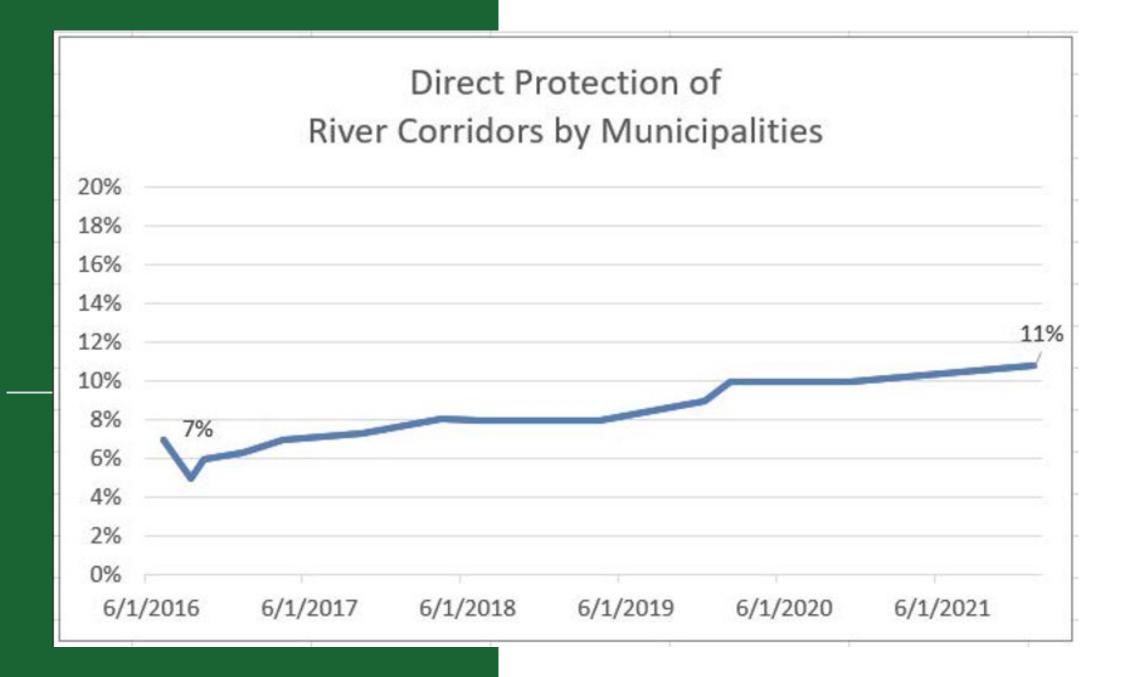


Avoidance Strategies
& No Adverse
Impact Standards

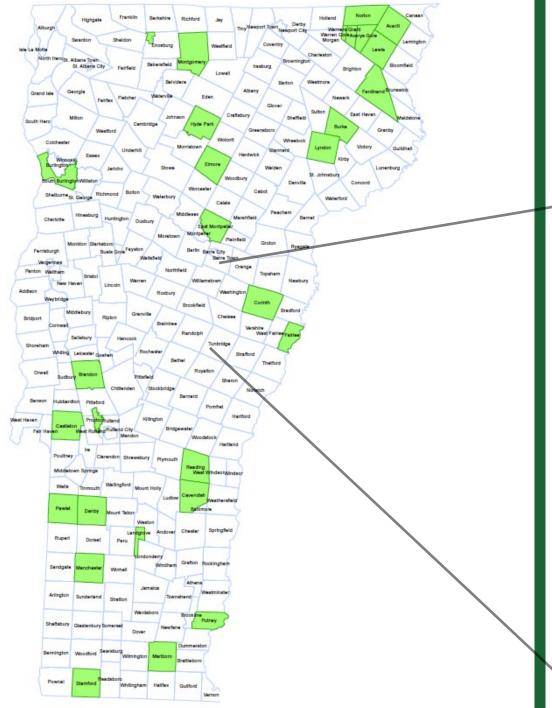
- 1. Act 250 Criterion 1D Floodways
- 2. State Flood Hazard Area & River Corridor Rule (2015)
- 3. Municipal Permits (state model bylaws)
  - 29 Towns have currently adopted town-wide river corridor bylaws





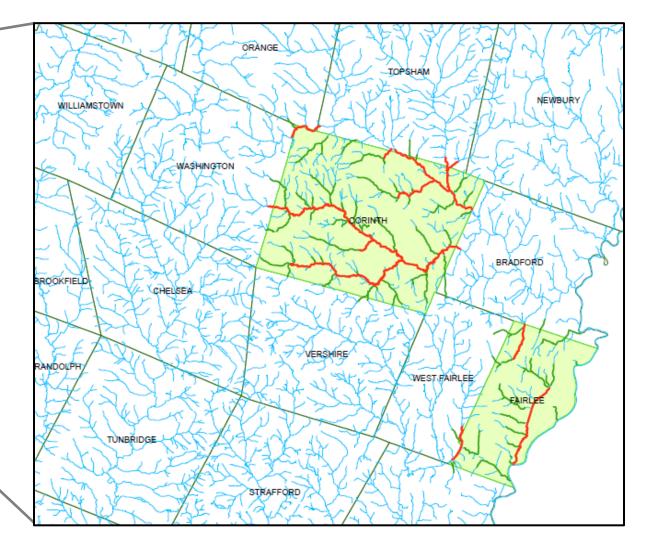







#### **Towns with adopted River Corridor bylaws**

- 29 Towns (town-wide regulation)
- 9 % of perennial stream miles





#### **Towns with adopted River Corridor bylaws**

- 29 Towns (town-wide regulation)
- 9 % of perennial stream miles

