Thirty-First Report on the Status of the Petroleum Cleanup Fund

10 VSA § 1941

January 2019



This report includes a review of Petroleum Cleanup Fund receipts and disbursements for the fiscal year 2018, an evaluation of the financial stability of the fund and its effectiveness in meeting its legislative intent, as required by 10 V.S.A. §§ 1941(e), 1942(a), and 1942(b). This report also includes an evaluation of assistance related to underground farm and residential heating fuel storage tanks and aboveground storage tanks, and the need for continuing assistance, and includes recommendations.

Prepared by: The Petroleum Cleanup Fund Advisory Committee

PETROLEUM CLEANUP FUND ADVISORY COMMITTEE MEMBERS

Julie Moore: Secretary, Agency of Natural Resources

Chuck Schwer: Designated representative of the Commissioner,

Department of Environmental Conservation (DEC)

Kevin Gaffney: Designated representative of the Commissioner,

Department of Financial Regulation

Joseph Choquette: Vermont Petroleum Association

Senator: Mark MacDonald

Representative: Mike Marcotte

Scott Bigger: Designated representative of Lowell T. Spillane,

Retail gasoline dealer

Dick Browne: Global Montello Group Corp., a licensed gasoline distributer

Matt Cota: Vermont Fuel Dealers Association

Peter Bourne: Bourne's Energy, a licensed fuel dealer

Peter Tucker: A licensed real estate broker

Cover photos:

(Left) Poultney, VT – Seem rupture from basement aboveground storage tank being pressurized during fill caused by blocked non-compliant vent pipe.

(Right) Bradford, VT – Basement oil contamination from basement aboveground storage tank rupture due to non-compliant narrow vent pipe blocked with ice during fill.

Executive Summary

This is the 31st annual report of the Petroleum Cleanup Fund (PCF) Advisory Committee. This report will provide a review of receipts and disbursements for fiscal year 2018, in accordance with 10 V.S.A. § 1941 and will evaluate the effectiveness of the PCF in meeting its legislative intent. This report will also highlight financial challenges within the fund and will provide recommendations.

In fiscal year 2018 the PCF continued to be the primary financial responsibility mechanism for Vermont underground storage tank (UST) owners, which is required by state and federal law. The PCF also provided financial resources necessary to remediate petroleum contamination at schools, homes, businesses, farms, churches, public works facilities and many other locations. The PCF provides a means to remediate releases that threaten public health and the environment. Since the inception of the fund, petroleum releases have been discovered at more than 4,000 properties, with contamination discovered in drinking water wells, in the indoor air of homes and businesses, seeping into surface water and at dangerous levels in public utility lines. Without the PCF many Vermont businesses, homeowners and public entities would struggle to pay for expensive cleanups. Critical site cleanup work remains at nearly a thousand properties contaminated by releases from petroleum USTs and aboveground storage tanks (ASTs). The continued success of the PCF depends upon the continued solvency of the fund.

On May 22, 2018, Governor Scott signed into law S.260 (Act 168), which extended the PCF sunset dates by 10 years. The sunset for making new claims and for collecting tank assessment fees was extended from July 1, 2019 to July 1, 2029. The sunset for collecting petroleum distributor licensing fees was extended from April 1, 2021 to April 1, 2031. The committee had recommended in its last report that the legislature push back the sunset by ten years rather than five, as had been done during each prior extension, based on the fund's successful track record coupled with the lack of available or affordable private insurance to replace the PCF for most Vermonters.

The heating oil account in fiscal year 2018 experienced its lowest level of cleanup expenditures since the legislature expanded heating oil PCF coverage in 2004. The primary reason for this was a decrease in AST cleanup costs by 36% from the prior year. This success is partially attributable to increased prevention efforts, through both new regulation and increased tank replacement financial assistance. The AST Rules were revised in response to Act 76 and require tank inspections every three years and include a delivery prohibition to tanks at high risk of a fuel release. The State of Vermont provided tank replacement and upgrade grants to low-income tank owners, and the Vermont Fuel Dealers Association provided financial incentives for heating oil and kerosene tank owners to replace a non-compliant tank through the Vermont Fuel Tank Rebate Program. Approximately 900 ASTs were replaced with new tanks through low-income assistance and incentives, and many more were replaced independently in response to the new inspection requirements. After August 2020, the deadline for all initial AST inspections, we anticipate significantly fewer costly AST releases.

The motor fuel account has significant financial risk associated with the backlog of 619 open motor fuel UST sites. Fortunately, the impact from the Jan. 1, 2018 deadline for the removal or replacement of the remaining unlined single-wall USTs was less than anticipated due to fewer loans requested by industry and fewer new releases discovered during tank closures. This allows us to reprioritize the motor fuel account funding to address the backlog. At least 528 sites on the backlog have groundwater contamination and are subject to the newly filed Groundwater Protection Rule and Strategy. This new rule requires both reclassification of groundwater to non-potable at sites where contamination has migrated beyond the property boundary, and cleanup of those sites back to potable conditions. ANR is currently determining exactly how many sites are subject to this reclassification and cleanup requirement. Historically, ANR has prioritized cleanup based risk to human health and the environment.

Description and Purpose

This is the 31st annual report on the status of the PCF. This report will look at the effectiveness of the fund in meeting its intended purpose, review the status of cleanups from motor fuel and heating oil releases from both aboveground and underground heating oil storage tanks, review the farm and residential UST and AST financial assistance programs and provide future PCF projections and recommendations, if needed.

In 1985, the General Assembly enacted Vermont's first law to regulate the construction, maintenance and operation of underground steel tanks used for the storage of petroleum products. Act 66 of the 1985 session established standards for new construction, and set a deadline of June 30, 1998, later amended to Dec. 22, 1998, for the removal or replacement of unprotected USTs.

In 1988 the legislature created the PCF, and appointed this advisory committee to oversee the financing, effectiveness and conduct of the program. The primary purpose of the PCF is to protect public health and the environment by paying for cleanup and restoration of contaminated soil and groundwater caused by releases from underground petroleum storage tanks, and to compensate third parties for property damage and bodily injury. Many changes have been made since 1988, such as the inclusion of pollution coverage for ASTs and farm and residential USTs (1998) and the addition of the AST financial assistance program (2004). The Fund also provides loans to fuel tank owners for tank removal, replacement, and upgrade of equipment. The current deadline for filing a claim against the fund is July 1, 2029.

The PCF provides financial assurance to UST owners, who are required by state and federal law to provide coverage for up to \$1 million for cleanup and \$1 million for third party liability. Since such affordable comprehensive insurance coverage continues to be difficult or impossible to find for tank owners, the PCF enables tank owners to meet their financial responsibility (FR) requirements. By law, the U.S. EPA must approve the operation and viability of a state fund before it may serve as a financial responsibility mechanism for UST owners. U.S. EPA accepted Vermont's fund as a financial assurance mechanism in 1990, with the requirement that a minimum balance of \$1 million be maintained. U.S. EPA annually reviews and assesses the soundness of Vermont's cleanup fund. The most recent report was filed in September 2018, and on November 21, 2018 U.S. EPA reported no concerns from their assessment.

In 2004, the Legislature extended coverage to homeowner heating oil tanks and enacted a fee on heating fuel to create a revenue source for the heating oil related activities covered by the PCF. The PCF was also divided into two separate accounts: a motor fuel account and a heating oil account, with both revenue and expenditures to be managed within each account. In 2010, the fee on heating oil, kerosene and dyed (off-road) diesel was increased from a half cent per gallon to a full cent.

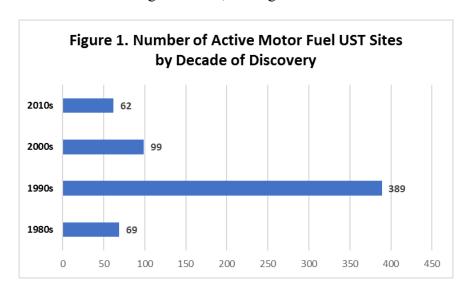
Revenue for the motor fuel account comes from an annual assessment fee of up to \$100 per tank on most underground tanks, (\$250 for combination systems where the single-walled tank is lined) and a "distributor licensing fee" of one cent per gallon of motor fuel sold in the state. Additional revenue comes from the repayment of loans, recovery of some costs from responsible parties and interest accruing upon any cash balance in the fund. The sunset date for collection of tank assessment fees is July 1, 2029, and for the motor fuel and heating fuel licensing fees is April 1, 2031.

Expenditures include the cost of cleanup, third party payments, loans to tank owners, financial assistance to homeowners to assist in the removal of heating oil USTs and replacement or upgrade of

ASTs, and administrative expenses. Each uninsured cleanup undertaken in the state becomes eligible for fund assistance after the party responsible for the tank meets a certain "deductible," a co-insurance payment based on the circumstances of ownership. For commercial entities, the deductible is set at \$10,000 per occurrence, although single-walled tank owners pay a higher deductible, and commercial heating oil USTs less than 1,100 gallons pay a \$250 deductible. For homeowners, a deductible of \$250 must be met. Owners of commercial heating oil ASTs meet a \$1,000 deductible.

Risks to Fund Solvency

Active Site Backlog. The large number of contaminated properties that are eligible for reimbursement is the most significant risk to the solvency of the PCF. These are comprised of motor fuel and heating oil USTs and ASTs, with motor fuel USTs posing the greatest financial risk as further described below. To date, the PCF has made disbursements at 2,957 properties. Attachment 2 and 3 provide a detailed list of properties that have received reimbursements from the PCF. Currently, there are 917 open PCF eligible cases of which 173 are spills and 744 are sites; most of the sites have contamination present crossing property boundaries. Spills are generally smaller and less complex releases that can be remediated and closed within 1-2 years, whereas sites are normally from larger and more complex releases that are costlier to cleanup and can take decades to reach closure. The most common open spill is from a residential AST release, and the most common open site is from a filling station motor fuel UST release. Of the 744 active PCF eligible sites, 619 are from motor fuel USTs with most of these releases discovered during the 1990s; see Figure 1 below.



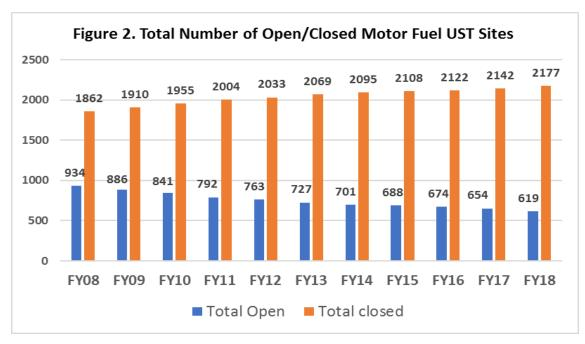
The large backlog of sites in the 1990s is attributable to the U.S. EPA tank removal deadline. All commercial motor fuel single-walled steel tanks that lacked spill, overfill and corrosion protection needed to either be removed or upgraded by December 22, 1998. This was an important step in removing thousands of tanks in Vermont that were at high-risk of costly releases. The legacy from these unprotected tanks is that we still have an estimated motor fuel tank liability of nearly \$50M based on a 2016 actuarial study. Fortunately, we are continuing to make considerable progress with prevention. One illustration is to compare the number of motor fuel UST releases discovered in 1998 (the year of the U.S. EPA deadline) with the number of motor fuel UST releases discovered in 2017; this deadline is discussed further below. In 1998, a total of 163 motor fuel UST releases were discovered versus only nine discovered in 2017 with only three of these from active filling stations.

Despite progress, every year there are still numerous new PCF eligible releases. Many of these releases were preventable and the cleanup costs limit the resources that can be allocated to addressing the backlog. In fiscal year 2018, petroleum releases were discovered at another 126 PCF eligible properties. Of these, 73 releases were from ASTs, and the other 53 releases were from USTs.

Of the 73 AST releases, 68 were from heating fuel, three were from motor fuel, and two were from hydraulic oil. Of the 68 heating fuel AST releases (seven fewer than the prior year), 14 were from outdoor kerosene tanks and 54 were from indoor tanks. The reported causes for the 73 AST releases were as follows: 35 were from a leaking tank, 26 were from leaking fittings (at least one due to ice falling off a roof and one from a fuel line corroded by the basement concrete floor), seven were from tanks tipping over (three due to unstable foundations, two due to vehicle accidents, one from a building demolition, and one from flooding in a basement), and five were from miscellaneous reasons. Finally, three of the indoor basement releases were from driver error filling tanks with no functioning vent alarm – two had obstructed vents and the pressure ruptured the tanks and in the other case the tank was disconnected, and the driver delivered fuel directly to the basement floor.

Of the 53 UST releases, 46 were from heating oil tanks and seven were from motor fuel tanks. Thirty of the heating oil UST releases were residential and the other sixteen were commercial. Three of the motor fuel UST releases were at active filling stations (two during closures to comply with the Jan. 1, 2018 single-wall tank deadline and one during a routine piping replacement for a double-walled system), two were at former filling station releases discovered during property transactions and two were farm tanks.

This large number of newly contaminated properties will result in significant disbursements from the PCF. The costliest of these are from the gasoline UST releases. Though the number of these is low, many older sites remain that will require remediation and hence future PCF disbursements. These older sites tend to be the most expensive sites to clean up in part due to the size and complexity of the release. The U.S. EPA Office of Underground Storage Tanks has made addressing the site backlog a priority, and just this year has set a stretch goal for states to increase annual cleanups by 25%. Of the 917 active sites where PCF eligible work needs to be completed, 619 were from leaking motor fuel USTs. In the past decade, the number of these sites has been reduced by 315 sites, as shown below in Figure 2. This figure also shows that we have closed over 2,100 motor fuel UST sites since program inception.

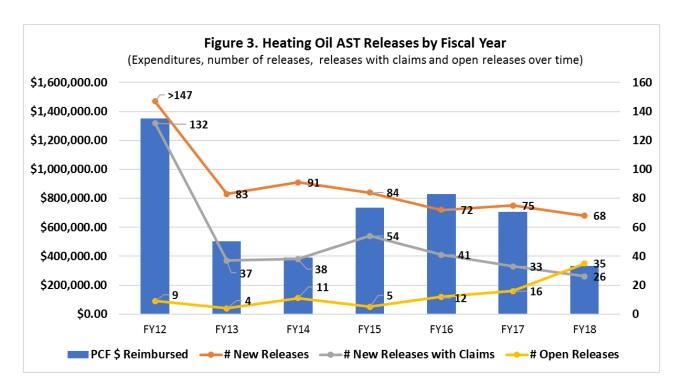


A 2016 actuarial study found that the average severity of PCF claims for motor fuel UST releases over the past decade was approximately \$70,000. This equates to approximately \$43M for addressing the remaining motor fuel UST backlog. This estimate may be low since sites on the backlog are some of our most complex and costly sites to cleanup.

Groundwater Protection Rule and Strategy. The newly filed Groundwater Protection Rule and Strategy is anticipated to become effective in early 2019; it passed the Interagency Committee on Administrative Rules in mid-December. This rule has the most bearing on our motor fuel UST backlog. Currently, there are at least 528 such sites that have groundwater contamination subject to this rule. New requirements include both reclassification of groundwater to non-potable at sites where contamination has migrated beyond the property boundary, and cleanup of those sites back to potable conditions. ANR is currently determining exactly how many sites are subject to this reclassification and cleanup requirement. Historically, ANR has prioritized cleanup based risk to human health and the environment, and contaminated groundwater beyond a property boundary was not in isolation a trigger for a cleanup. ANR is beginning to consider cost effective strategies for addressing these new cleanup requirements. ANR already conducted a LEAN event to streamline the reclassification process.

Heating Oil Account and the Aging Residential AST Population. Historically, the heating oil account has been unsustainable since its creation on July 1, 2004. In order to keep it from running a deficit, several transfers have been needed from the motor fuel account. As detailed in last year's report, \$3.35 million was transferred between fiscal year 2005 and fiscal year 2010. Things improved after raising the distributer licensing fee from a half cent per gallon of heating fuel to a full cent in 2010, though the account still periodically required the influx of additional monies. For example, a total of \$1.05 million was transferred from the General Fund in fiscal years 2011 and 2012 to help handle flood events. From fiscal year 2013 through 2017, the account ran a deficit in four of the five years and finally required a \$120,000 transfer from the motor fuel account at the end of fiscal year 2017. Given this situation, in fall 2015 the committee resolved that rather than raising additional revenue the best course of action was to strengthen prevention efforts, particularly for ASTs as many of the releases were preventable. Independently, Rep. Dan Conner approached the committee about legislation he was proposing for strengthening prevention requirements in the AST Rules, which was supported and became Act 76 in the spring of 2016. The new AST Rules in response to Act 76 require tank inspections every three years and include a delivery prohibition to tanks at high risk of a fuel release. Details on this effort are included below under the section, "Investing in Prevention."

Since AST release prevention efforts are a key strategy for the overall health of the PCF, release dynamics will be closely followed, at a minimum, through the initial three-year inspection phase-in period for all ASTs that ends August 15, 2020. For last year's report, the committee added a new chart (Figure 3) to assist with better communicating AST releases. This figure was revised in this report from calendar year to fiscal year. Figure 3 shows AST cleanup expenditures by fiscal year irrespective of the release year, as well graph lines showing by fiscal year the number of new releases, the number of those releases that have resulted in claims to date, and the current number of open releases. Expenditures for most fiscal years are primarily comprised of cleanup costs related to releases from the current and past fiscal year as there is often a lag period between the release date and when cleanup occurs, and the claim is filed and processed.



For example, for fiscal year 2016, 42% of all expenditures were for cleanup of releases that happened in prior years. Similarly, for fiscal year 2018, 49% of expenditures were from releases predating the fiscal year.

One positive trend to highlight is that the number of new releases each year is trending downwards as shown by the orange trend line in Figure 3 for new releases. This is a trend the committee believes should significantly accelerate after the three-year inspection phase in. The other two lines in Figure 3 are more dynamic, as data for each year changes with time. The grey line showing cumulative releases resulting in claims will continue to increase until plateauing about two years after the release year. The number of new claims for 2018 releases is expected to grow in 2019 and beyond. Conversely, the yellow line showing open releases will continue to decrease over time as spill sites are cleaned up and closed.

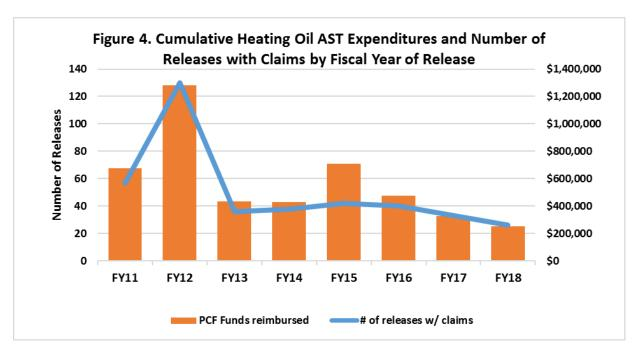


Figure 4 presents data in a very different way, showing cumulative expenditures related solely to the releases from that same fiscal year. One illustration of how to look at these two figures is looking at data for fiscal year 2015. From Figure 3, the graph shows that there were 54 new releases that resulted in claims – a high for the past five years. Due to the lag in expenditures for those claims into the next fiscal year, it follows that fiscal year 2016 had the most expenditures in the past five years, but that is not readily apparent from just Figure 3. By looking at Figure 4, it becomes clearer that the spike in claims from releases in fiscal year 2015 did result in a commensurate spike in expenditures, i.e., the bar for FY15 on Figure 4 shows the highest level of expenditures since the FY12 bar, affected by Tropical Storm Irene.

Another notable example would be fiscal year 2014, the only year besides fiscal year 2018 where the year-end balance was positive. Figure 3 shows that there were fewer releases resulting in claims in both fiscal year 2013 and 2014 that would predominately comprise expenditures in fiscal year 2014. These lower expenditures were coupled with a colder winter, greater fuel oil consumption and the highest revenue on record from the heating oil distributor licensing fee.

Figure 4 highlights an important aspect to the vulnerability of the fund. In fiscal year 2012, Tropical Storm Irene alone caused more than 90 AST releases costing the PCF more than \$800,000 in cleanup expenses. The legislature provided \$750,000 in funds to help cover these costs. Without this additional income, the fund could not have absorbed these higher costs. Notably, 2018 has been another record year for hurricanes and tropical storms and some models predict an increased risk of another Irene type event in Vermont. One measure taken to address this risk is that the revised AST Rules require all new indoor ASTs in flood hazard areas to meet requirements to prevent tanks floating and spilling their contents during a flood. Similar steps are recommended but not required for outdoor tanks in flood prone areas.

Looking to the future, we anticipate a decrease in both cost and number of releases given our efforts at prevention through the residential and farm AST financial assistance program and the addition of the tank inspection requirements to the AST rules that went into effect Aug. 15, 2017. All ASTs are required to be inspected by August 15, 2020. Inspections are being phased in over this period of three years. As more and more tanks are upgraded to the current standards, fewer and fewer new tank releases should occur, allowing us to repay the motor fuel account for past transfers and help address the backlog of older motor fuel UST sites.

High Priority Sites. The PCF's most important priority is to protect human health and the environment from exposure to petroleum from tank releases. This was highlighted in 2012 at a Barre site where explosive gasoline vapors were discovered in the town's sewer system and in homes causing unhealthy exposure to the residents. In addition, hundreds of people were at risk of injury and death had there been an explosion in the sewer system. Immediate corrective action eliminated this significant risk to public health.

Of the more than 4,000 properties where petroleum contamination has been discovered, many of these have affected drinking water wells, contaminated indoor air of homes and businesses, have migrated into surface water bodies and have been found at dangerous levels in public utility lines. For example, more than 200 sites have been discovered where nearly 1,000 public or private drinking water wells have been contaminated. Attachment 4 provides a list of the number of sites discovered each year that have had a direct effect on a sensitive receptor. To address human health and environmental exposures to releases the fund has authorized proactive measures which include rapid initial response to

releases, providing bottled water and point-of-entry treatment for contaminated drinking water, aggressively recovering free product, protecting surface water bodies, indoor air remediation and mitigation of dangerous petroleum vapors.

Sites that have a direct effect on public health and the environment are the program's most critical priority and demand the greatest level of effort. These same sites also present the greatest risk to fund solvency. Over the history of the program, the sites that have affected public water supplies or sensitive environmental areas have required extensive remediation at a high cost to the PCF. A site discovered in Killington had more than 80 private wells that were contaminated with a gasoline additive, MTBE. One home even had to endure significant disruption to the use of its well, as the well was so contaminated that at one point it was used as a remediation well. It is important to maintain a sufficient balance in the PCF, in excess of the required \$1 million federally mandated reserve, to ensure there are adequate funds to provide an immediate and effective response where public health is at risk.

Projected Liability Funding Gap. PCF Income and Expenses for both the motor fuel and heating oil accounts are tabulated in Attachment 6, which captures each calendar year from 1988 through 2015, and then transitions to fiscal year reporting in 2016. The table showing expenses highlights the shortfalls in the heating oil account from 2005 until the present, as years 2005 -2009 required a transfer of \$3,400,000 from the motor fuel account, another \$750,000 was legislatively transferred from the General Fund to help with Tropical Storm Irene, and another transfer from the motor fuel account was needed at the end of fiscal year 2017 to avoid a negative balance. This table also displays other transfers of funds, including those out of the fund by the legislature since the fund was established in 1989.

Actuarial studies completed in 2005 and 2016 each found that the fund was "technically insolvent" since "projected liabilities exceeded assets of the fund" through 2015 and 2026, respectively. A notable difference between these two studies is that the gap between projected assets and liabilities has significantly grown over time. The actuarial study in 2005 was completed only one year after the legislature enacted a fee on heating oil, so there was very limited data to help project how these new risks would play out. There is now an additional decade of data under this new funding and expenditure framework, which in part is why the PCF Advisory Committee requested ANR moving forward with a second actuarial study in 2016. Technical insolvency involves evaluating whether all outstanding claims can be met by assets and income. Given past data, we have a very good understanding of the average cost to clean up our various types of open sites, e.g., motor fuel UST, heating oil UST, heating AST, etc., so given our existing open site backlog the actuary can assess existing liabilities to the fund. In 2005, the actuary projected that PCF would have a \$10.5 million deficit on Dec. 31, 2005. By comparison, the latest study projected a deficit of \$26.2 million on June 30, 2016. Legislative transfer of funds is an additional risk to fund solvency. In fiscal year 2009, \$2.8 million was transferred out of the PCF, expanding the gap between projected liabilities and fund assets. This transfer also resulted in some cleanups being delayed. Maintaining a healthy cash balance above the federally mandated \$1 million reserve is important to the long-term success of the fund and ensures that motor fuel tank owners can clean up a catastrophic release.

Review of Receipts to the Fund

A review of fund receipts for fiscal year 2018 is summarized in Attachment 1. In fiscal year 2018, total fund receipts for the motor fuel account were \$5,180,604. This represents an increase in revenue of \$865,811 as compared to fiscal year 2017. The largest source of the increase was attributable to a \$522,951 insurance cost recovery action. The distributor licensing fee, a one cent per gallon assessment of all motor fuels sold in the state, contributed \$3,843,003, an increase of \$24,693 over the prior year. Owners of "Category One" storage tanks paid \$181,825 in tank assessment fees, a decrease of \$23,025

over fiscal year 2017. Overall tank assessment revenue peaked in fiscal year 2015, when higher tank fees began being assessed on tank systems that are not fully double walled to incent their removal. As previously projected, this revenue continued decreasing through fiscal year 2018, as tanks with higher assessment fees were removed. Additionally, the overall tank population is beginning to trend down. Repayment of motor fuel UST loan income increased significantly again, totaling \$535,838. This is an increase of \$181,457 over fiscal year 2017, and over \$248,149 since fiscal year 2016. This reflects increasing outstanding loan balance that is from increased loan demands to help tank owners meet the single-wall tank system closure deadline. Loan interest totaled \$16,854, a minor decrease from fiscal year 2017. The state successfully recovered funds totaling \$542,706 in fiscal year 2018, a large jump from fiscal year 2017 when recoveries totaled \$21,399. Interest paid on the PCF account was \$60,079, an increase of \$42,156 from the prior year.

In fiscal year 2018, total fund receipts for the heating fuel account were \$1,364,671, a minor increase of \$3,193 compared to fiscal year 2017. The Vermont Fuel Assistance Program also supports our prevention efforts and provided \$262,000 in fiscal year 2018 to supplement the PCF funded residential tank removal and replacement assistance program.

Review of Disbursements from the Fund

A review of fund disbursements for fiscal year 2018 is summarized in Attachments 1, 2, and 3. In fiscal year 2018, motor fuel account disbursements totaled \$3,342,030, a decrease of \$821,901 from fiscal year 2017. Motor fuel expenditures were down due to less loan demand and less cleanup work. Most tank owners who still needed to meet the Jan. 1, 2018 single-wall combination tank removal deadline elected to not replace tanks, and cleanups of older sites were slowed as a precaution due to much higher anticipated impacts from the single-wall deadline. Heating fuel disbursements totaled \$888,387, a decrease of \$507,849 over fiscal year 2017. Heating fuel cleanup expenditure costs totaled \$613,914, a decrease of \$296,135 from fiscal year 2017. Significantly, this was the lowest level of heating oil cleanup expenditures since the legislature expanded heating oil PCF coverage in 2004. Heating fuel tank assistance expenditures totaled \$274,474, a decrease of \$205,334 from the prior fiscal year. This decrease in assistance expenditures did not reflect a decrease in demand, which remained high due to the new inspection requirement in the AST Rules. The decrease was by design to correct spending levels in fiscal year 2017 as described below in the section, "Effectiveness of the Fund in Meeting Its Purpose." Demand was still able to be met by increased assistance funding provided by the Vermont Department of Children and Families (DCF) Fuel Assistance Program.

A more detailed breakout of expenditures from the motor fuel account included \$667,879 for the UST replacement loan program (a decrease of \$233,974 from fiscal year 2017), and \$2,281,445 for remedial action at UST motor fuel sites (a decrease of \$718,894 from fiscal year 2017), which included both \$284,662 for 3rd party expenditures (a decrease of \$92,187 from fiscal year 2017) and \$195,510 for bulk storage remedial action (an increase of \$24,005 from fiscal year 2017). A more detailed breakout of expenditures from the heating fuel account included \$249,020 for remedial action for UST heating fuel sites (a decrease of \$86,795 from fiscal year 2017), \$17,514 for the residential UST removal program (a decrease of \$61,630 from fiscal year 2017), \$364,894 for remedial action for AST heating fuel sites (a decrease of \$209,340 from fiscal year 2017), and \$256,960 for the residential AST replacement grant program (a decrease of \$143,704 from fiscal year 2017).

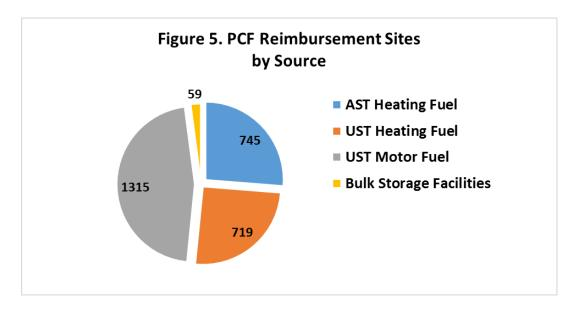
Overall, in fiscal year 2018 both cleanup expenditures and assistance spending where down by \$1,015,029 and \$439,308 respectively. Expenditures were down on the motor fuel side primarily due to the Jan. 1, 2018 single-wall combination tank removal deadline. Not only did loans sharply decline from the peak UST replacement demand from the prior year, but action on additional cleanups was slowed due

to expectations of a much higher loan demand as we approached the final deadline and due to an expectation that we would find several more leaking tanks during the closure of single-wall systems, including possible catastrophic releases. Only two new releases were discovered in fiscal year 2018 during closure of the single-walled systems, and neither were catastrophic. Heating oil expenditures were down on the assistance side to offset spending above the cap during the prior year. Notably overall assistance spending was up from last year when factoring in federal monies from DCF's fuel assistance program; this is discussed in more detail in the "Investing in Prevention Activities" section below.

Third party claims continue to represent a small portion of overall disbursements (less than five percent historically). As of the end of fiscal year 2018 the PCF has paid \$7,397,806 for all third-party claims, with \$284,662 paid out in fiscal year 2018.

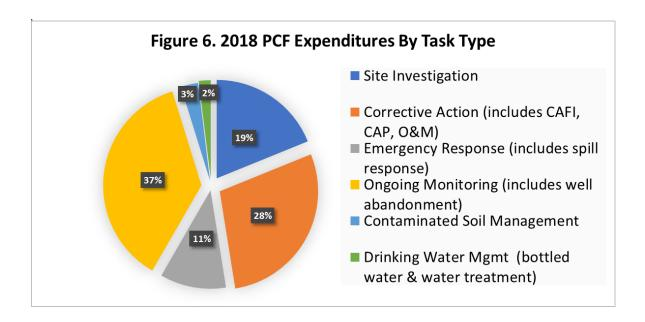
Since the inception of the PCF in 1988, the Fund has disbursed money across a total of 2,957 properties (Attachment 2 & 3), which includes sites where remediation occurred in prior years. Attachment 2 provides a detailed list of properties that have received reimbursements from the PCF for motor fuel tank releases. This primarily consists of retail filling stations, but also includes bulk storage facilities, farm and other non-retail commercial properties, residences and other locations. Attachment 3 provides a detailed list of properties that have received reimbursements from the PCF for heating fuel tank releases. This includes schools, homes, businesses, farms, churches, public works facilities and many other locations.

Figure 5 below provides a breakdown of the sources that comprise our PCF reimbursement sites. These sites are located throughout Vermont in 240 towns. Attachment 5 shows the distribution of these sites throughout the state.



In Figure 6 below, expenditures on contaminated sites in 2018 are broken out by task type. A total of 42 percent of expenditures were cleanup related, of which eleven percent was for emergency spill response, 28 percent for site corrective action, and three percent for contaminated soil management. Ongoing monitoring costs comprised 37 percent of costs. In the future, monitoring will be broken out to differentiate between monitoring to help determine the cleanup remedy, and "monitored natural attenuation," which is an actual remedy when biodegradation, dilution, dispersion and other natural processes are adequate for bringing a site to closure. The other major expenditure type was "site

investigation," which accounted for 19 percent of expenditures. A total of two percent of expenditures were for bottled water and drinking water treatment.



Investing in Prevention Activities

Fiscal year 2018 had prevention milestones for both the motor fuel and heating fuel accounts. On the motor fuel side, all unlined single-wall USTs were subject to the Jan. 1, 2018 removal deadline. These single-wall systems pose a greater risk of an undetected leak due to the lack of secondary containment and can cause considerable harm in the environment. On the heating fuel side, the new AST Rules went into effect on August 15, 2017, which required inspections of all petroleum ASTs and a fuel delivery prohibition for non-compliant tanks using a physical and electronic "red tag." Both prevention activities have had significant impacts and are each discussed below.

Single-Wall Motor Fuel UST Removal Deadline. For background, all commercial single-wall motor fuel USTs lacking protection (corrosion, overfill and spill protection) were required to be removed in 1998. Most of these tanks were replaced with double-walled USTs. The remaining "protected" single-walled USTs were required to be permanently taken out-of-service or removed by Jan. 1, 2018, and any tanks taken out-of-service required removal within one year of having been taken out-of-service (by 12/31/18 at the latest). A smaller number of these tanks were also lined. Due to lined tanks having an added level of protection, they do not require removal until Jan. 1, 2018, or within ten years of the date the tank was lined, whichever is later. The last tanks to be lined were in 2013, therefore we expect the last lined tanks to be closed by the end of 2023; this date could be extended since lined tanks may have their life extended by 5 years if they pass an inspection at the end of the ten years. In Dec. 2017, the remaining 42 unlined single-wall UST systems were either taken out-of-service or removed. Of those taken out-of-service, as of Dec. 2018 there were still 16 USTs requiring removal, though nine received a variance to be removed after Dec. 31, 2018. In the past five years, 220 single-walled USTs were removed or taken out-of-service. Other than the small number of lined single-walled USTs with corrosion, overfill and spill protection, all active commercial motor fuel UST systems are now doublewalled systems that have both leak detection and spill prevention safeguards. We have now reached the point where most newly discovered releases from motor fuel USTs are no longer from active filling stations. The majority are now from either smaller single-wall farm or residential tanks, or from historic releases at filling stations that closed decades ago prior the inception of ANR's tank program.

Up until last year, these single-walled motor-fuel underground storage tank (UST) systems were still viewed as a significant risk to the solvency of the motor fuel account. To help offset that risk, beginning on July 1, 2014, owners of single-walled tanks began paying a higher annual tank assessment fee and were subject to a higher deductible in the event of a release. Despite this measure, an actuarial study at the end of Dec. 2016 projected that the PCF balance would still fall below the \$1 million minimum required for meeting financial assurance at filling stations by sometime in fiscal year 2018. At the end of fiscal year 2016, the available fund balance was just \$2.2 million (after including the \$1 million encumbrance), and the additional projected fiscal pressure from the removal deadline was projected to significantly exceed this. Projections through Dec. 2018 for additional loan demand was \$3.6 million (based on surveys of tank owners to gauge loan interest) and for additional cleanups from newly discovered releases was \$1.2 million (12 releases at \$100,000 per release). Loan assistance is provided to tank owners who desire to replace their tanks with double-walled ones. Each year, ANR may be requested to fund up to the statutory limit of approximately \$1.9M in loans, which could assist up to 12 facilities in upgrading their tanks based on the tank replacement loans being capped at \$150,000 per facility by statute. With respect to the cost per UST release, the 2016 actuarial study showed that the average severity of claims for all UST releases over the past decade is approximately \$70,000 and, as past reports have discussed, releases from single-wall systems can easily be at least 40 percent costlier (or \$100,000 per claim). This is because undetected releases from these systems can be substantially larger than at systems with secondary containment. In response to the actuarial study projections, the PCF Advisory Committee approved limitations on loan eligibility and ANR paused any new cleanups that were not critical for protection human health and the environment. The approach taken was conservative, but other reasons also mollified the actual impact of the removal deadline. The actual loan demand ended up being well below anticipated as many tank owners decided not to replace their tanks. For fiscal years 2017-2019, actual loan expenditures will likely not exceed \$2 million, far below projections. Also, during this same period only five new releases rather than twelve were discovered during the tank removals. One of these sites has already been closed without a claim, leaving potential liabilities on only four releases. Given the success of prevention activities related to the motor fuel account, we are now well positioned financially to ramp up cleanup work related to the backlog of 619 motor fuel UST sites.

New AST Rules. The new AST Rules went into effect on August 15, 2017 and require inspections of all petroleum ASTs and a fuel delivery prohibition for non-compliant tanks using a physical and electronic "red tag." The Vermont Fuel Dealers Association has estimated that there are approximately 120,000 residential heating oil ASTs and many are aging tanks that are several decades old. As previously detailed under "Risks to Fund Solvency," the heating fuel account has not been sustainable. Since, most cleanup costs are from preventable AST releases emanating from older tank systems that do not meet standards. It was evident that either more revenue was needed or more action was needed to prevent releases. Act 76 was passed in fiscal year 2016, which led to new rules being promulgated on Aug. 15, 2017. Aside from the routine inspections and "red-tagging" of non-compliant tanks, the Rules also require inspector training and training certification. With the lack of sustainability in the heating fuel account, these new rules are critical to reducing the number and severity of annual AST spills. The new rules require that all tanks be inspected by Aug. 15, 2020, a three-year phase in period.

ANR created and maintains an online list of red-tagged tanks, which records tanks that should not receive deliveries due to high risk of a release. Inspectors are required to not only physically tag a non-compliant tank, but also utilize ANR's online "red tag" form to add tanks to the red-tag list. Expanded usage of this red-tagged tank list began in fiscal year 2018 in response to routine inspections being required by the new rules. In May, ANR's Tanks Program began collaborating with ANR's Environmental Compliance Division to follow-up on ASTs that had been red-tagged for cracks/leaks/rust etc. (one of five reasons an inspector would affix a red-tag, and the most likely to result in

environmental/human health impact). There were 157 instances (from summer 2017 to May 2018) where ANR had no notice of repairs or replacement of a red-tagged AST. ANR sent follow-up letters requesting information about whether necessary work had been done. The letter also contained information about possible financial assistance. Finally, the letter indicated if there were no response, then there would be follow-up to determine if there were any violations, e.g., releases. After a second letter was sent, a 40% response rate was achieved. Most of the ASTs have been repaired or replaced; the remainder have either discontinued use (switched fuels to either wood or gas) or await repair. The remaining cases will be divided among ANR investigators for follow-up. A second group of tanks (red-tagged between May and September 4) will go through the same process, with first letters mailed out in the fall. The plan is to evaluate the results of the second phase in Jan. 2019. Initial results are showing excellent progress. As the remaining inventory of ASTs is inspected for the first time through Aug. 20, 2020, a great deal of additional repairs and replacements are anticipated. We are optimistic that the number and severity of AST releases will significantly be reduced after 2020.

There has also been a great deal of outreach and coordination to assist with the implementation of the new AST Rules. Direct communications with homeowners by fuel dealers and outreach to the media including television interviews and public service announcements have been used to educate the public on the state's AST regulations. This outreach has occurred without taxpayer expense, thanks to the partnerships with businesses and non-profits such as VFDA, VPA and the VT Association of Realtors. These partnerships will continue to be used for outreach and education of new regulations. One important outreach in late fall 2017 involved discouraging routine inspections during the heating season to minimize any heating emergencies. To that end, ANR collaborated with industry to develop a joint guidance sent out to all fuel dealers and inspectors via VFDA. In addition, ANR issued a press release to provide general guidance on inspection timing, and where to get assistance on any required repairs or replacements. Another effort involved ANR collaborating with DCF's Weatherization Program, including meeting with their community action partners and assisting with development of their internal guidance for administering DCF funds for responding to "heating emergency" situations that may result from red-tagged tanks during the winter. This guidance has also helped them in responding to AST related calls from their clientele. They have an additional \$750,000 available for other types of heating emergencies, e.g., heating appliance repairs. ANR also developed our own policies for responding to any heating emergencies, which included establishing criteria for waiving competitive bids to expedite necessary tank upgrades or replacements.

Grants and Loans. Though prevention efforts are still peaking due to deadlines for AST inspections and single-walled commercial UST removals, leak-prevention activities have been funded by the PCF for over a decade and have helped to mitigate risks and reduce future costs. These include providing financial assistance awards to farm and residential properties to remove and replace aging aboveground and underground heating oil tanks and providing interest free loans to upgrade underground storage tanks. AST Rules were first adopted in October 2011, which recommended routine inspection of old tanks. This initially increased demand for the AST replacement grant, and that demand spiked significantly beginning in fiscal year 2017 after passage of Act 76 requiring inspections and red-tagging of non-compliant tanks. The AST requirements have also increased the cost of new tank installation. This includes installing a concrete pad for all tanks, and a roof for outside tanks that are not under the gable end of a building.

Financial assistance was implemented for removal of home heating oil USTs (in 1998) and replacement or upgrade of ASTs (in 2004) to encourage the repair or removal and replacement of non-compliant tanks before leaks and releases occur. The average cleanup cost for home heating USTs has been approximately \$15,000 and AST cleanup costs have averaged approximately \$11,000. The

committee believes this assistance has been an excellent investment, as millions of dollars in cleanup costs have been avoided by removing or repairing tank systems before they leak.

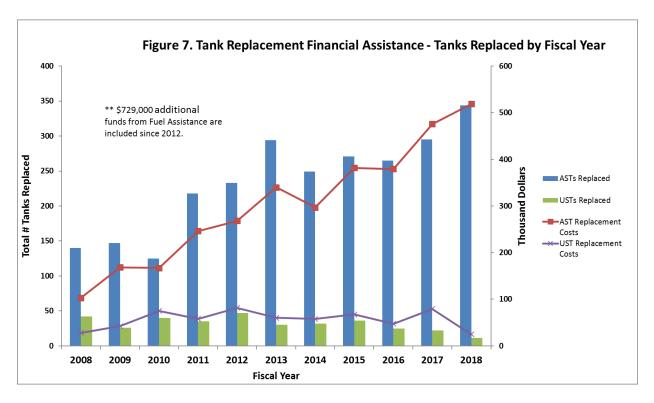
Grants for Residential Heating Oil USTs (Removal). A total of nine assistance awards were approved in fiscal year 2018 for the closure of residential heating oil USTs; the average award was \$1,950. A total of 13 USTs were removed. For heating source replacement, nine of these tanks were replaced by ASTs, two had ASTs installed prior to the UST removal, one converted to natural gas, and one replaced with a heat pump. Three award recipients did not do work, attempts to reach them were unsuccessful and the awards expired. Four other award recipients opted out, with two citing that the work was still unaffordable even after the award. Total PCF reimbursement in FY18 for UST assistance was \$17,514, which brings the total amount awarded for USTs since the program began to \$1,184,362. In addition to PCF expenditures, ANR also provided two assistance awards in fiscal year 2018 totaling \$7,124.59 using federal monies from DCF to help Vermonters also eligible for fuel assistance.

Grants for Residential Heating Fuel ASTs (Replacement or Upgrade). A total of 219 assistance awards were paid in fiscal year 2018 for the replacement or upgrade of residential heating fuel (kerosene or heating oil) ASTs using PCF monies. During the same period, ANR awarded 125 additional replacement awards using DCF assistance monies. Total PCF reimbursement in fiscal year 2018 for AST financial assistance was \$256,960, which brings the total amount awarded since the program began to \$2,995,477. PCF expenditures were below the statutory cap for reasons described below under "Effectiveness of the Fund in Meeting Its Purpose." DCF provided ANR with an additional \$262,000 to fully cover AST replacements for tank owners who qualify for fuel assistance. Demand for assistance has spiked since AST inspection requirements became effective Aug. 15, 2017. Meeting that demand has been helped by the annual spending caps being legislatively increased from \$350,000 to \$400,000. See 2016 Act 66 §1, coupled with additional non-PCF assistance from DCF's Heating Fuel Assistance program. In fiscal year 2019, ANR will only be receiving \$75,000 from DCF due to a lack of available federal fuel assistance dollars. Demand has outstripped available funding since fiscal year 2017, so awards since that time have been prioritized by leaking tanks and those that are red-tagged. In addition, at the start of fiscal year 2018 we lowered the annual household income eligibility cap from \$74,000 to \$65,000 and changed the award sliding scale to better assist a greater number of tank owners.

Beyond assistance monies that DCF provided to ANR, DCF's Weatherization Program also assisted with AST repairs and replacements during the winter through their community action partners throughout the state. Through these partners they spent \$87,805 for repair or replacement of 47 ASTs owned by heating assistance eligible tank owners in heating emergencies due to leaking or red-tagged tanks.

In addition to state assistance programs, 460 Vermonters participated in the Vermont Fuel Tank Rebate Program in 2018. The program was operated by the Vermont Fuel Dealers Association (VFDA) with a safety grant from the National Oilheat Research Alliance (NORA). The program distributed a rebate check of \$250 to those applicants that installed a new fuel oil tank and had it inspected by a Vermont certified tank inspector. In total, \$115,000 was distributed to qualified rebate applicants between March 15, 2018 and October 31, 2018.

Total Grants for Residential Heating Fuel (USTs and ASTs). In total the PCF UST and AST financial assistance program has funded the removal, replacement and/or upgrade of 3,569 aging petroleum storage tanks; of this 2,869 ASTs have been replaced or upgraded with compliant tanks and 700 USTs have been removed. Figure 6 below depicts the annual fiscal year number of tanks removed and funds awarded from fiscal year 2008-2018.



Loans for Commercial Motor Fuel USTs (Removal or Replacement). In fiscal year 2018, disbursement for UST motor fuel loans totaled \$667,879; a decrease of \$233,974 from fiscal year 2017. This included \$3,000 for the agency to contract for services with a certified accountant to review tank owner's financials for determination of ability to repay and suggested collateral for each loan. For each facility performing a tank replacement, the statutory cap for loans is \$150,000, whereas performing removals only are fully funded at an average of \$25,000 per facility. Though loan demand has decreased related to the single-wall combination tank deadline, we anticipate an increase in demand for required tank upgrade work. As of June 30, 2018, the amount of \$2,581,039 was the outstanding loan balance.

Loans for Non-Residential Heating Oil USTs (Replacement). The UST Program has received inquiries from owners of commercial buildings, churches and schools (public and private) who are seeking funding sources for the replacement of their large on-premises heating oil tanks. To date one school district (repaid), one private school (repaid), one town library, and two residences (repaid) have received interest—free loans. The outstanding loan balance at the end of fiscal year 2018 was \$7,850.

Effectiveness of the Fund in Meeting Its Purpose

The fund was effectively able to meet its purpose of funding cleanups and providing required financial assurance for permitted UST owners in Vermont in fiscal year 2018. Throughout the year there was an adequate balance in the motor fuel account. Notably, a few motor fuel UST contaminated sites had approved corrective action plans that were on hold due to perceived limited resources in the motor fuel account - a significant number of new releases from motor fuel USTs were anticipated in association with single-wall UST removal deadline and a significantly higher demand for replacement UST loans was anticipated from owners of those tanks systems. Since these conservative projections did not play out, some less time critical cleanups have moved forward, and ANR plans to more aggressively pursue cleanups on the motor fuel UST backlog.

The heating oil account was able to meet its purpose of funding cleanups and providing financial assistance to low income tank owners for removal and replacement of tanks at increased risk of a release. The account ended the year with a healthy balance of \$534,268. At the end of fiscal year 2017, the PCF Advisory Committee transferred \$120,000 from the motor fuel account to the heating oil account to help maintain a positive balance. This transfer was made with the requirement that the money be transferred back once the three-year AST inspection phase-in period is completed in August 2020. The annual statutory PCF tank assistance cap of \$400,000 was exceeded in fiscal year 2017 by \$79,808, and therefore in fiscal year 2018 we intentionally underspent to correct this. The intention was to spend a maximum of \$320,192 (a reduction of \$79,808), but the actual expenditures were \$274,474, a further reduction of \$45,718. This difference was due to approximately 20 applicants never having completed work and claiming their assistance awards. Given the increased demand for assistance spurred by the new inspection requirements, this correction was only made possible by DCF's Fuel Assistance Program increasing its support of prevention efforts by boosting funding assistance from \$75,000 in fiscal year 2017 to \$262,000 in fiscal year 2018. DCF funding assistance is returning to \$75,000 in fiscal year 2019.

Reasonableness of the Cost of Cleanup

In past years, the committee has reviewed the written policies and procedures of the DEC related to UST replacement, eligible costs and reimbursement procedures. In assessing the reasonableness of the cost of cleanup, the committee has reviewed national averages and comparative data from other states. The PCF Advisory Committee has concluded that agency staff responsible for this program has exercised prudent cost containment measures. A review of the latest national survey (2017) of all tank fund managers conducted by Vermont in collaboration with the Association of State and Territorial Solid Waste Management Officials shows that Vermont's average cost of cleaning up contaminated sites is below almost all other states, including the lowest in New England. The continued efforts of Agency staff have helped to maintain reasonable cleanup costs in Vermont.

Recommended Statutory Changes to Chapter 59

No changes recommended at this time.

Attachment 1. PCF Balance Report (Motor Fuel) Fiscal Year 2018

							Motor Fuel						
	Distributor Licensing Fees	Other Income ¹	Small Fund Interest	Interest paid on Loans ²	Tank Assessment Fees	Loan Payments	Cost Recovery	Total Income	Sites Expenditures	UST Loan ³	WM Expenditures	Enforcement Expenditures	Motor Fuel Balance
Balance Forward as of 6/30/2017	109,751,615	(120,000)	2,937,162	34,816	9,562,533	7,947,053	7,907,905	137,797,298	131,180,857	901,853	1,953,560	395,340	3,365,688
July	324,800		877		300	14,326	1,717	342,020	200,953	100,000	17,822		3,388,933
August	337,654		3,271	2,385	10,625	45,984	250	400,169	82,312		327,393		3,379,397
September	365,384	300	3,307	1,601	140,250	32,207	267	543,315	179,776	50,000	(46,563)		3,739,500
October	319,176	522,951	3,248	1,580	20,825	33,276	467	901,523	355,016	175,000	24,736		4,086,271
November	266,847		3,480	1,560	2,675	41,307	10,267	326,135	198,585	60,000	22,204		4,131,617
December	279,998		3,807	850	675	70,124	534	355,987	139,482		26,838		4,321,284
January	410,626		4,393	1,526	750	25,161	267	442,722	277,072	121,879	33,130		4,331,926
February	279,326		5,206	1,506	225	35,274		321,536	140,319	25,000	32,487		4,455,657
March	329,233		4,637	1,485	500	109,524	1,067	446,447	343,873	500	35,127		4,522,603
April	308,670		6,563	1,470	4,400	32,078	3,087	356,268	127,309	80,500	19,800		4,651,262
Мау	283,603		6,641	1,454	300	59,355	1,334	352,688	148,683	55,000	(103,855)		4,904,122
June	337,685		14,648	1,439	300	37,222	500	391,794	88,066		3,587		5,204,263
Transfer													
Fiscal Year Total	3,843,003	523,251	60,079	16,854	181,825	535,838	19,755	5,180,604	2,281,445	667,879	392,706	0	2,506,453
Fund Grand Total (1988-2018)	113,594,618	403,251	2,997,241	51,670	9,744,358	8,482,891	7,927,660	142,977,902	133,462,302	1,569,732	2,346,265	395,340	5,204,263

¹ These columns were added in 2016 and are only cumulative since that time.
² These columns were added in 2015 and are only cumulative since that time.
³ These columns were added in 2017 and are only cumulative since that time.

Attachment 1. PCF Balance Report (Heating Fuel) Fiscal Year 2018

	Dietributen					Heating Oil	- 6140030410						
	Distributor Licensing Fees ³	Cost Recovery ³	Other Income ³	Total Income	AST ³	AST Assistance ³	UST ³	UST Assistance ³	UST Loans ³	Other ³	Total Expenditures	Heating Fuel Balance	Total Fund Balance
Balance Forward as of 6/30/2017	1,361,478	1,158	124,309	19,912,957	574,234	400,664	335,815	79,144	0	6,379	19,854,973	57,984	3,423,673
July	53,766	83	167	54,016	52,001	884	14,832				67,717	44,284	3,433,217
August	39,426		317	39,742	3,855	19,806	5,278	500			29,440	54,586	3,433,983
September	56,108	125	167	56,400	2,048	44,803	9,190	11,114			67,155	43,831	3,783,330
October	63,526	125	408	64,059	57,123	38,950	45,234	5,900			147,207	(39,317)	4,046,954
November	70,598		75	70,673	8,229	58,384	(19,768)				46,845	(15,490)	4,116,127
December	117,725	83	241	118,050	83,670	31,731	13,951				129,352	(26,792)	4,294,493
January	187,904		1,670	189,574	2,101	16,275	40,405				58,782	104,001	4,435,927
February	248,704			248,704	32,862	12,735	60,690				106,287	246,418	4,702,075
March	162,376		75	162,451	44,654	22,491	43,668				110,813	298,055	4,820,658
April	169,171	333	64	169,568	15,920	7,650	9,071				32,641	434,982	5,086,244
Мау	118,402	10,418	502	129,322	36,037		11				36,048	528,256	5,432,378
June	61,946	167		62,113	26,394	3,250	26,457				56,101	534,268	5,738,531
Transfer				0									
Fiscal Year Total	1,349,650	11,335	3,686	1,364,671	364,894	256,960	249,020	17,514	0	0	888,387	476,284	2,982,737
Fund Grand Total (1988-2018)	2,711,129	12,493	127,995	21,277,628	939,128	657,623	584,835	96,658	0	6,379	20,743,360	534,268	5,738,531

³ These columns were added in 2017 and are only cumulative since that time.

5,738,530.65 Trial Balance

1,000,000 Federal Requirement 8,585 Encumbrances 4,729,946 Available Cash

e Location	PCF Site Name	Admin	PCF - 3rd Party	Remediation UST Loans	
Addison Addison	Addison Four Corners Store			36,459.33	36,459.
Addison Addison	Tri Town Water Treatment Facility			41,450.65	41,450.
Addison	W. Addison General Store Yankee Kingdom Landscaping			18,069.65 27,967.84	18,069. 27,967.
Albany	Black River Farm			2,768.71	2,768.
Albany	Chaffee General Store			7,621.08	7.621.
Alburgh	Alburg Country Store			21,350.56	21,350.
Alburgh	Alburg Mobil Short Stop		2,198.31	154,187.29	156,385.
Alburgh	Alburg Sunoco		,	39,789.23	39,789.
Alburgh	Crossroads Mobil			576,079.93	576,079.
Alburgh	Former Kestlers Market			35,464.75	35,464.
Alburgh	Medor Bulk Plant			22,280.45	22,280.
Alburgh	Miller Residence			0.00	0.
Alburgh	Poissant Auto			34,898.94	34,898.
Alburgh	Robinson's Quick Stop			76,276.93	76,276.
Alburgh	West Residence			1,698.10	1,698.
Andover	B & B Auto			41,651.87	41,651.
Arlington	LMC Service Center			28,555.61	28,555.
Arlington	Miles Fuels			52,426.69	52,426.
Arlington	Miles' Lumber			16,991.08	16,991.
Arlington	Moose Hollow IGA			2,486.44	2,486.
Arlington	Phyllis Warren Residence			18,517.30	18,517.
Arlington	Stewarts Ice Cream			14,685.08	14,685.
Arlington	Whelan Residence		262.15	40,251.14	40,513.
Bakersfield	Paul's			197,828.87	197,828
Barnard	Barnard General Store			285,736.77	285,736
Barnet	Barnet Town Garage			21,791.72	21,791
Barnet	Gilman Property			7,920.19	7,920.
Barnet	Passumpsic Village Store		2,082.99	99,325.44	101,408.
Barnet	Precision Metals			5,337.35	5,337
Barnet	Vermont Mold & Tool			11,243.58	11,243
Barnet	W. Barnet Garage		8,909.70	524,375.68	533,285
Barnet	W. Barnet General Store			119,398.11	119,398
Barnet	Websters Store			71,951.69	71,951
Barre City	199-205 North Main Street			8,386.30	8,386
Barre City	Atlantic		39,635.93	147,822.63	187,458
Barre City	Barre Army Navy Store			461.96	461
Barre City	Barre Coal Tar			8,869.93	8,869.
Barre City	Bellavance Trucking			32,783.16	32,783.
Barre City	Dailey Residence			1,465.00	1,465.
Barre City	Elmer Property			13,718.25	13,718.
Barre City	Fisher Auto Parts			11,602.29	11,602.
Barre City	Former Goodyear			20,432.37	20,432.
Barre City	Irving Oil Bulk Plant			9,950.67	9,950
Barre City	James Dente			180.00	180
Barre City	Johnson & Dix Bulk Plant			42,792.34	42,792
Barre City	McGoff's Sunoco			378,285.98	378,285
Barre City	North End Deli		584.81	517,711.83	518,296
Barre City	R&J Citgo			33,255.93	33,255
Barre City	Washington Apartments			9,795.30	9,795
Barre City	Z's Northern Properties			761.25	761
Barre City	Barre Jiffy Mart			2,466.66	2,466
Barre City	Stone's Service Center			5,492.97	5,492
arre Town	East Barre Roundabout			5,984.08	5,984
arre Town	Former Pratt Farm			3,387.39	3,387
arre Town	Green Mt Diesel			44,883.70	44,883
arre Town	Ladds Motor Transfer			22,853.38	22,853
arre Town	Lafirria Residence			0.00	0
arre Town	Marcell Ave			53,651.65	53,651
arre Town	Milan Residence			14,739.75	14,739
arre Town	Pacetti Property			19,660.40	19,660
arre Town	Pacetti Residence			14,719.40	14,719
arre Town	Quarry Hill Quik Stop			323,862.82	323,862
arre Town	Reynolds & Son Property		42,100.61	522,771.69	564,872
arton	Barton Motors		4,699.10		434,931
arton	Bickford Libby Residence		7,000.10	7,270.37	7,270
arton	Butlers Bus Service		77,291.65		557,172
arton	Croteau Property in Orleans Village		66,130.01	109,603.21	175,733
	Crystal Lake Outlet		-1,525.44		6,533
	D&C Transport		-1,020.44	25,415.06	25,415
	Maple Lane Nursing & Retirement Home		25,873.53		242,028
arton			20,013.53	17,814.80	242,026 17,814
arton arton					
Barton Barton Barton	Parkview Garage			37 <u>45</u> 7 12	
Barton Barton Barton Belvidere	Parkview Garage Tallsman Store			37,457.12 16,930,31	
earton Barton Barton Belvidere Bennington	Parkview Garage Tallsman Store 120 Benmount Ave			16,930.31	16,930
Barton Barton Barton Belvidere Bennington Bennington	Parkview Garage Tallsman Store 120 Benmount Ave 215 Benmont Ave			16,930.31 957.62	16,930 957
Barton Barton Barton Belvidere Bennington Bennington Bennington	Parkview Garage Tallsman Store 120 Benmount Ave 215 Benmont Ave Alcaro Motors			16,930.31 957.62 6,051.17	16,930 957 6,051
Barton Barton Barton Belvidere Bennington Bennington Bennington Bennington	Parkview Garage Tallsman Store 120 Benmount Ave 215 Benmont Ave Alcaro Motors Apollo Fuel Former Bulk Plant			16,930.31 957.62 6,051.17 7,959.27	16,930 957 6,051 7,959
Barton Barton Belvidere Bennington Bennington Bennington Bennington Bennington	Parkview Garage Tallsman Store 120 Benmount Ave 215 Benmont Ave Alcaro Motors Apollo Fuel Former Bulk Plant Apollo Industries			16,930.31 957.62 6,051.17 7,959.27 4,463.50	16,930 957 6,051 7,959 4,463
Barton Barton Barton Barton Belvidere Bennington Bennington Bennington Bennington Bennington Bennington Bennington	Parkview Garage Tallsman Store 120 Benmount Ave 215 Benmont Ave Alcaro Motors Apollo Fuel Former Bulk Plant			16,930.31 957.62 6,051.17 7,959.27	37,457 16,930 957 6,051 7,959 4,463 0 0 1,234

e Location	PCF Site Name	Admin	PCF - 3rd Party	Remediation UST Loans	Total
Bennington	Bennington Fish Culture Station			42,141.89	42,141
Bennington	Bennington Iron Works		3,716.60	28,352.17	32,068
Bennington	Bennington Town Offices			2,772.70	2,772
Bennington	Burgess Brothers Construction			3,271.61	3,271
Bennington	C & R Getty			13,779.43	13,779
Bennington	Charlie's Mobil			25,632.83	25,632
ennington	Cumberland Farms # 4006			9,547.35	9,547
Bennington	Davey Oil			2,573.97	2,573
ennington	Depot Properties		67.30	459.25	526
ennington	Fleming Texaco		2,068.38	70,858.28	72,926
ennington	Former Daniel Fager's Facility			43,619.82	43,619
ennington	Hemmings Motor News			33,260.77	33,260
ennington	Ideal Fuels & Fence			14,775.19	14,775
ennington	Johnsons Fuel Service			12,043.84	12,043
ennington	Kaplan Residence			19,948.80	19,948
ennington	Martin's Mini Mart			21,791.28	21,791
ennington	Mincer's Market			18,485.15	18,485
ennington	Morrison Property			0.00	(
ennington	Morse Block			25,248.09	25,248
ennington	Mount Anthony Union High School			10,616.39	10,616
ennington	Nemer Motors		202.00	44,256.32	44,256
ennington	Roadside		282.88	05 004 50	282
ennington	Robert Greene Inc			25,084.56	25,084
ennington	Sadie Sweet Residence			11,190.44	11,190
ennington	Sage City Syndicate			281,457.04	281,457
ennington	Sargents Short Stop			21,414.76	21,414
ennington	Sausville Residence			956.99	956
ennington	Tansitor Electronics			8,680.62	8,680
ennington	Tuttles True Value			7,011.41	7,011
ennington	Vermont Roofing			27,219.93	27,219
ennington	VT Liquor Store; Benn.			8,527.94	8,527
ennington	Westside Citgo			23,582.64	23,582
ennington	Willow Road Garage			5,123.60	5,123
ennington	Wolfe Property			6,262.83	6,262
ennington	Taraden B&B			1,287.24	1,287
enson	Benson Country Store			5,583.49	5,583
enson	Benson Town Garage			62,175.03	62,175
enson	Benson Village Store			8,013.79	8,013
			9 251 22		
enson	Chestna Residence		8,251.22	4,714.35	12,965
enson	Peter's Country Store			43,788.89	43,788
enson	Walker Farm			733.00	733
erkshire	Saint's Quick Stop			461,014.58	461,014
erlin	AOT Central Garage			18,024.47	18,024
erlin	Berlin Mobil Short Stop			24,829.40	24,829
erlin	Bowles Residence		1,563.74	858.70	2,422
erlin	Capital Chrysler			33,045.53	33,045
erlin	Central VT Hospital			28,644.29	28,644
erlin	Courtesy Motors			17,634.78	17,634
erlin	Crossway Motors			9,130.59	9,130
erlin	John Steinman Property			0.00	(
erlin	Lague Trailer Park			0.00	(
erlin	Maplewoods Store			27,084.93	27,084
erlin	Perry Bulk Fuel Storage Facility			11,168.88	11,168
erlin	Rossi Buick			24,878.91	24,878
erlin	Simons Berlin Store			10,590.11	10,590
erlin	Spillanes Petco			173,706.59	173,706
eriin erlin	Tri-Town Sunoco			21,680.98	21,680
	Twin City Plaza				
erlin orlin				31,470.67	31,470
erlin	VT Shopping Center			112,396.67	112,396
ethel	Dean's Mobil			188,227.18	188,227
loomfield	Kevin Kelley			13,095.08	13,095
olton	Bolton Peak Maintenance			127,672.30	127,672
olton	Bolton Valley Holiday Resort			4,393.02	4,393
radford	ARC Mechanical Contractors			8,491.20	8,491
radford	Bradford Auto Body & Auction House			19,223.60	19,223
radford	Bradford Mini Mart			22,593.80	22,593
radford	Bradford Oil Storage Facility			325,019.24	325,019
radford	CCM Sport Maska		95,508.10	28,305.27	123,813
radford	Former Bradford Oil		•	272,464.19	272,464
radford	George Huntington Estate			25,000.00	25,000
raintree	Zuefle Residence		1,775.50	2,434.27	4,209
randon	Brandon Exxon		.,5.00	14,562.00	14,562
randon	Brandon Falls			33,403.33	33,403
randon	Brandon Fuels			4,003.46	4,003
randon	Brandon Jiffy Mart			34,799.37	34,799
randon	Brandon Town Hall			4,438.06	4,438
randon	Otter Valley Union High School			35,915.12	35,915
randon	Wheldon Coal			13,750.56	13,750
rattleboro	176 Main Street			45,605.38	45,605
	233 Elliot Street			14,618.20	14,618
rattleboro rattleboro	Abbott Block			1,206.00	1,206

	PCF Site Name	Admin		Remediation UST Loans	Total
attleboro	AL Tayler & Sons		280.00	239,471.57	239,75
attleboro	Brattleboro Memorial Hospital			18,916.48	18,91
attleboro	Brattleboro Texaco			337,221.88	337,22
attleboro	C & S Grocery			28,803.00	28,80
attleboro	Coastal Saveway			24,803.77	24,80
attleboro	Country News Distributors			8,067.35	8,06
attleboro	Elinski Residence			0.00	
attleboro	Exit One Sunoco			803.30	80
attleboro	Fleming Canal Street Texaco			22,937.97	22,93
attleboro	Fleming Oil			346,372.15	346,37
attleboro	Fleming Texaco			10.854.29	10,85
	Former Crystal Ice & Fuel Company			-,	
attleboro	, , ,			3,014.73	3,01
attleboro	Former Thomas Garage			19,198.46	19,19
attleboro	Gale Residence			2,035.00	2,03
attleboro	High Street			191,518.38	191,51
attleboro	Kresges Auto			4,242.39	4,24
attleboro	Lacroix Property			919.24	91
attleboro	Leader Beverage			79,773.51	79,77
attleboro	Old Movie House			981.99	98
attleboro	Planet Gas			16,930.90	16,93
			77.75	•	
attleboro	Rice Oil		77.75	761,643.39	761,72
attleboro	Robert Banford Residence			2,892.22	2,89
attleboro	Sonnys Sunoco			3,419.84	3,41
attleboro	Speciality Paperboard			216,090.73	216,09
attleboro	Stafford Residence			307.00	30
attleboro	Steve Macie Residence			0.00	0.0
attleboro	Thomas St John Property			5,362.84	5,36
attleboro	Triple-T-Trucking			4,587.39	
attleboro	Whetstone Brook			4,567.59 67,757.53	4,58
					67,75
attleboro	WKVT Radio			10,158.47	10,15
idgewater	Bridgewater Corner Store		1,772.44	161,066.08	162,83
idgewater	Hickory Residence		256.00	9,896.08	10,15
idport	Boise's Citgo Mini Mart			49,514.84	49,51
idport	Pratt's Store			176,423.79	176,42
ighton	Brighton Garage			113,204.79	113,20
righton	Island Pond Mainway			1,665.34	1,66
ighton	LaTouche Service Station			45,852.22	45,85
ristol	Bristol Flats		5,360.59	520.00	
			5,300.59		5,88
ookfield	Allen Residence			1,950.75	1,95
ookfield	Hammond Residence			16,701.96	16,70
ownington	Brownington General Store			60,441.01	60,44
ownington	Evansville Trading Post			51,626.80	51,62
ownington urke	Burke Mountain Academy			51,626.80 2,746.56	
ırke				2,746.56	2,74
ırke ırlington	Burke Mountain Academy 14 Browns Court			2,746.56 14,624.51	2,74 14,62
urke urlington urlington	Burke Mountain Academy 14 Browns Court 151-161 St Paul			2,746.56 14,624.51 319,387.39	2,74 14,62 319,38
urke urlington urlington urlington	Burke Mountain Academy 14 Browns Court 151-161 St Paul 20 Rock Point Circle			2,746.56 14,624.51 319,387.39 8,710.63	2,74 14,62 319,38 8,71
urke urlington urlington urlington urlington	Burke Mountain Academy 14 Browns Court 151-161 St Paul 20 Rock Point Circle 266 Champlain St			2,746.56 14,624.51 319,387.39 8,710.63 58,442.06	2,74 14,62 319,38 8,71 58,44
urke urlington urlington urlington urlington urlington urlington	Burke Mountain Academy 14 Browns Court 151-161 St Paul 20 Rock Point Circle 266 Champlain St 281 Pearl Street			2,746.56 14,624.51 319,387.39 8,710.63 58,442.06 40,854.05	2,74 14,62 319,38 8,71 58,44 40,88
urke urlington urlington urlington urlington urlington urlington urlington	Burke Mountain Academy 14 Browns Court 151-161 St Paul 20 Rock Point Circle 266 Champlain St 281 Pearl Street 351 Pine Street			2,746.56 14,624.51 319,387.39 8,710.63 58,442.06	2,74 14,62 319,38 8,71 58,44 40,85 88,86
urke urlington urlington urlington urlington urlington urlington	Burke Mountain Academy 14 Browns Court 151-161 St Paul 20 Rock Point Circle 266 Champlain St 281 Pearl Street			2,746.56 14,624.51 319,387.39 8,710.63 58,442.06 40,854.05	2,74 14,62 319,38 8,71 58,44 40,85 88,86
urke urlington urlington urlington urlington urlington urlington urlington urlington	Burke Mountain Academy 14 Browns Court 151-161 St Paul 20 Rock Point Circle 266 Champlain St 281 Pearl Street 351 Pine Street A & D Automotive			2,746.56 14,624.51 319,387.39 8,710.63 58,442.06 40,854.05 88,867.49 4,996.27	2,74 14,62 319,38 8,71 58,44 40,88 88,86 4,98
urke urlington urlington urlington urlington urlington urlington urlington urlington urlington	Burke Mountain Academy 14 Browns Court 151-161 St Paul 20 Rock Point Circle 266 Champlain St 281 Pearl Street 351 Pine Street A & D Automotive Battery Street Extention		2.626.25	2,746.56 14,624.51 319,387.39 8,710.63 58,442.06 40,854.05 88,867.49 4,996.27 34,684.95	2,74 14,62 319,34 8,7' 58,44 40,88 8,86 4,99 34,68
urke urlington	Burke Mountain Academy 14 Browns Court 151-161 St Paul 20 Rock Point Circle 266 Champlain St 281 Pearl Street 351 Pine Street A & D Automotive Battery Street Extention Burlington Public Works Garage		2,626.25	2,746.56 14,624.51 319,387.39 8,710.63 58,442.06 40,854.05 88,867.49 4,996.27 34,684.95 86,402.22	2,74 14,63 319,33 8,7* 58,44 40,85 88,86 4,99 34,66 89,02
urke urlington	Burke Mountain Academy 14 Browns Court 151-161 St Paul 20 Rock Point Circle 266 Champlain St 281 Pearl Street 351 Pine Street A & D Automotive Battery Street Extention Burlington Public Works Garage Burlington Wastewater Treatment		2,626.25	2,746.56 14,624.51 319,387.39 8,710.63 58,442.06 40,854.05 88,867.49 4,996.27 34,684.95 86,402.22 18,211.09	2,74 14,66 319,33 8,7' 58,44 40,85 88,86 4,99 34,66 89,00
urke urlington	Burke Mountain Academy 14 Browns Court 151-161 St Paul 20 Rock Point Circle 266 Champlain St 281 Pearl Street 351 Pine Street A & D Automotive Battery Street Extention Burlington Public Works Garage Burlington Wastewater Treatment Champlain Farms 60-B6		2,626.25	2,746.56 14,624.51 319,387.39 8,710.63 58,442.06 40,854.05 88,867.49 4,996.27 34,684.95 86,402.22 18,211.09 6,116.05	2,74 14,62 319,34 8,7" 58,44 40,85 88,86 4,95 34,66 89,02 18,2°
irke irlington	Burke Mountain Academy 14 Browns Court 151-161 St Paul 20 Rock Point Circle 266 Champlain St 281 Pearl Street 351 Pine Street A & D Automotive Battery Street Extention Burlington Public Works Garage Burlington Wastewater Treatment Champlain Farms 60-B6 Charlesbois		2,626.25	2,746.56 14,624.51 319,387.39 8,710.63 58,442.06 40,854.05 88,867.49 4,996.27 34,684.95 86,402.22 18,211.09 6,116.05 280.00	2,74 14,62 319,38 8,7' 58,44 40,8t 88,86 4,99 34,66 89,02 18,2' 6,1'
urke urlington	Burke Mountain Academy 14 Browns Court 151-161 St Paul 20 Rock Point Circle 266 Champlain St 281 Pearl Street 351 Pine Street A & D Automotive Battery Street Extention Burlington Public Works Garage Burlington Wastewater Treatment Champlain Farms 60-B6 Charlesbois City Market		2,626.25	2,746.56 14,624.51 319,387.39 8,710.63 58,442.06 40,854.05 88,867.49 4,996.27 34,684.95 86,402.22 18,211.09 6,116.05 280.00 14,915.75	2,74 14,62 319,36 8,7' 58,44 40,8t 88,86 4,96 34,6t 89,02 18,2' 6,11 21
urke urlington	Burke Mountain Academy 14 Browns Court 151-161 St Paul 20 Rock Point Circle 266 Champlain St 281 Pearl Street 351 Pine Street A & D Automotive Battery Street Extention Burlington Public Works Garage Burlington Wastewater Treatment Champlain Farms 60-B6 Charlesbois City Market Cumberland Farms # 4018		2,626.25	2,746.56 14,624.51 319,387.39 8,710.63 58,442.06 40,854.05 88,867.49 4,996.27 34,684.95 86,402.22 18,211.09 6,116.05 280.00 14,915.75 35,147.39	2,74 14,62 319,35 8,7' 58,44 40,85 88,86 4,99 34,66 89,02 18,2' 6,11' 25 14,9' 35,14
urke urlington	Burke Mountain Academy 14 Browns Court 151-161 St Paul 20 Rock Point Circle 266 Champlain St 281 Pearl Street 351 Pine Street A & D Automotive Battery Street Extention Burlington Public Works Garage Burlington Wastewater Treatment Champlain Farms 60-B6 Charlesbois City Market		2,626.25	2,746.56 14,624.51 319,387.39 8,710.63 58,442.06 40,854.05 88,867.49 4,996.27 34,684.95 86,402.22 18,211.09 6,116.05 280.00 14,915.75	2,74 14,62 319,35 8,7' 58,44 40,85 88,86 4,99 34,66 89,02 18,2' 6,11' 25 14,9' 35,14
irke irlington	Burke Mountain Academy 14 Browns Court 151-161 St Paul 20 Rock Point Circle 266 Champlain St 281 Pearl Street 351 Pine Street A & D Automotive Battery Street Extention Burlington Public Works Garage Burlington Wastewater Treatment Champlain Farms 60-B6 Charlesbois City Market Cumberland Farms # 4018		2,626.25	2,746.56 14,624.51 319,387.39 8,710.63 58,442.06 40,854.05 88,867.49 4,996.27 34,684.95 86,402.22 18,211.09 6,116.05 280.00 14,915.75 35,147.39	2,74 14,62 319,35 8,7' 58,44 40,85 88,86 4,99 34,66 89,02 18,2' 6,11' 25 14,9' 35,14
urke urlington	Burke Mountain Academy 14 Browns Court 151-161 St Paul 20 Rock Point Circle 266 Champlain St 281 Pearl Street 351 Pine Street A & D Automotive Battery Street Extention Burlington Public Works Garage Burlington Wastewater Treatment Champlain Farms 60-B6 Charlesbois City Market Cumberland Farms # 4018 Daly Residence Dirmaier Residence		2,626.25	2,746.56 14,624.51 319,387.39 8,710.63 58,442.06 40,854.05 88,867.49 4,996.27 34,684.95 86,402.22 18,211.09 6,116.05 280.00 14,915.75 35,147.39 5,636.00 0.00	2,74 14,62 319,38 8,77 58,44 40,88 88,86 4,99 34,68 89,02 18,27 6,11 28 14,97 35,14 5,63
urke urlington	Burke Mountain Academy 14 Browns Court 151-161 St Paul 20 Rock Point Circle 266 Champlain St 281 Pearl Street 351 Pine Street A & D Automotive Battery Street Extention Burlington Public Works Garage Burlington Wastewater Treatment Champlain Farms 60-B6 Charlesbois City Market Cumberland Farms # 4018 Daly Residence Dirmaier Residence EB Taft School		2,626.25	2,746.56 14,624.51 319,387.39 8,710.63 58,442.06 40,854.05 88,867.49 4,996.27 34,684.95 86,402.22 18,211.09 6,116.05 280.00 14,915.75 35,147.39 5,636.00 0.00 -9,015.38	2,74 14,62 319,38 8,7' 58,44 40,8t 88,86 4,99 34,6t 89,02 18,2' 6,11' 214,9' 35,14 5,63'
urke urlington	Burke Mountain Academy 14 Browns Court 151-161 St Paul 20 Rock Point Circle 266 Champlain St 281 Pearl Street 351 Pine Street A & D Automotive Battery Street Extention Burlington Public Works Garage Burlington Wastewater Treatment Champlain Farms 60-B6 Charlesbois City Market Cumberland Farms # 4018 Daly Residence Dirmaier Residence EB Taft School Ethan Allen Mobil			2,746.56 14,624.51 319,387.39 8,710.63 58,442.06 40,854.05 88,867.49 4,996.27 34,684.95 86,402.22 18,211.09 6,116.05 280.00 14,915.75 35,147.39 5,636.00 0.00 -9,015.38 277,615.87	2,74 14,62 319,36 8,7' 58,44 40,85 88,86 4,99 34,66 89,02 18,2' 6,11 26 14,9' 35,14 5,66
urke urlington	Burke Mountain Academy 14 Browns Court 151-161 St Paul 20 Rock Point Circle 266 Champlain St 281 Pearl Street 351 Pine Street A & D Automotive Battery Street Extention Burlington Public Works Garage Burlington Wastewater Treatment Champlain Farms 60-B6 Charlesbois City Market Cumberland Farms # 4018 Daly Residence Dirmaier Residence EB Taft School Ethan Allen Mobil Former Kilburn & Gates Industries		2,626.25 1,321.05	2,746.56 14,624.51 319,387.39 8,710.63 58,442.06 40,854.05 88,867.49 4,996.27 34,684.95 86,402.22 18,211.09 6,116.05 280.00 14,915.75 35,147.39 5,636.00 0.00 -9,015.38 277,615.87 2,541.05	2,74 14,62 319,38 8,71 58,44 40,85 88,86 4,99 34,66 89,02 18,21 6,11 28 14,91 35,14 5,63
urke urlington	Burke Mountain Academy 14 Browns Court 151-161 St Paul 20 Rock Point Circle 266 Champlain St 281 Pearl Street 351 Pine Street A & D Automotive Battery Street Extention Burlington Public Works Garage Burlington Wastewater Treatment Champlain Farms 60-B6 Charlesbois City Market Cumberland Farms # 4018 Daly Residence Dirmaier Residence EB Taft School Ethan Allen Mobil Former Kilburn & Gates Industries Former St. Johnsbury Trucking			2,746.56 14,624.51 319,387.39 8,710.63 58,442.06 40,854.05 88,867.49 4,996.27 34,684.95 86,402.22 18,211.09 6,116.05 280.00 14,915.75 35,147.39 5,636.00 0.00 -9,015.38 277,615.87 2,541.05 73,473.24	2,74 14,62 319,38 8,77 58,44 40,85 88,86 4,99 34,66 89,02 18,27 6,11 26 14,97 35,14 5,63 -9,07 277,67 3,86 73,47
urke urlington	Burke Mountain Academy 14 Browns Court 151-161 St Paul 20 Rock Point Circle 266 Champlain St 281 Pearl Street 351 Pine Street A & D Automotive Battery Street Extention Burlington Public Works Garage Burlington Wastewater Treatment Champlain Farms 60-B6 Charlesbois City Market Cumberland Farms # 4018 Daly Residence Dirmaier Residence EB Taft School Ethan Allen Mobil Former Kilburn & Gates Industries Former St. Johnsbury Trucking Hamlin Residence			2,746.56 14,624.51 319,387.39 8,710.63 58,442.06 40,854.05 88,867.49 4,996.27 34,684.95 86,402.22 18,211.09 6,116.05 280.00 14,915.75 35,147.39 5,636.00 0.00 -9,015.38 277,615.87 2,541.05 73,473.24 40,549.35	2,74 14,62 319,38 8,77 58,44 40,81 88,86 4,99 34,61 89,02 18,22 6,11 21 14,97 35,14 5,63 -9,07 277,67 3,86 73,47 40,54
urke urlington	Burke Mountain Academy 14 Browns Court 151-161 St Paul 20 Rock Point Circle 266 Champlain St 281 Pearl Street 351 Pine Street A & D Automotive Battery Street Extention Burlington Public Works Garage Burlington Wastewater Treatment Champlain Farms 60-B6 Charlesbois City Market Cumberland Farms # 4018 Daly Residence Dirmaier Residence EB Taft School Ethan Allen Mobil Former Kilburn & Gates Industries Former St. Johnsbury Trucking			2,746.56 14,624.51 319,387.39 8,710.63 58,442.06 40,854.05 88,867.49 4,996.27 34,684.95 86,402.22 18,211.09 6,116.05 280.00 14,915.75 35,147.39 5,636.00 0.00 -9,015.38 277,615.87 2,541.05 73,473.24	2,74 14,63 319,38 8,7' 58,44 40,8t 88,86 4,99 34,6t 89,00 18,2' 6,1' 21 14,9' 35,14 5,60 277,6' 3,86 73,4' 40,54
urke urlington	Burke Mountain Academy 14 Browns Court 151-161 St Paul 20 Rock Point Circle 266 Champlain St 281 Pearl Street 351 Pine Street A & D Automotive Battery Street Extention Burlington Public Works Garage Burlington Wastewater Treatment Champlain Farms 60-B6 Charlesbois City Market Cumberland Farms # 4018 Daly Residence Dirmaier Residence EB Taft School Ethan Allen Mobil Former Kilburn & Gates Industries Former St. Johnsbury Trucking Hamlin Residence			2,746.56 14,624.51 319,387.39 8,710.63 58,442.06 40,854.05 88,867.49 4,996.27 34,684.95 86,402.22 18,211.09 6,116.05 280.00 14,915.75 35,147.39 5,636.00 0.00 -9,015.38 277,615.87 2,541.05 73,473.24 40,549.35	2,74 14,62 319,36 8,77 58,44 40,86 88,86 4,96 34,66 89,02 18,22 6,11 214,91 35,14 5,63 -9,01 277,61 3,86 73,47 40,55 88,15
irke irlington	Burke Mountain Academy 14 Browns Court 151-161 St Paul 20 Rock Point Circle 266 Champlain St 281 Pearl Street 351 Pine Street A & D Automotive Battery Street Extention Burlington Public Works Garage Burlington Wastewater Treatment Champlain Farms 60-B6 Charlesbois City Market Cumberland Farms # 4018 Daly Residence Dirmaier Residence EB Taft School Ethan Allen Mobil Former Kilburn & Gates Industries Former St. Johnsbury Trucking Hamlin Residence Handy's Texaco			2,746.56 14,624.51 319,387.39 8,710.63 58,442.06 40,854.05 88,867.49 4,996.27 34,684.95 86,402.22 18,211.09 6,116.05 280.00 14,915.75 35,147.39 5,636.00 0.00 -9,015.38 277,615.87 2,541.05 73,473.24 40,549.35 88,150.55 31,191.32	2,74 14,62 319,38 8,77 58,44 40,85 88,86 4,99 34,66 89,02 18,22 6,11 276,61 277,67 3,5,14 40,52 88,11
urke urlington	Burke Mountain Academy 14 Browns Court 151-161 St Paul 20 Rock Point Circle 266 Champlain St 281 Pearl Street 351 Pine Street A & D Automotive Battery Street Extention Burlington Public Works Garage Burlington Wastewater Treatment Champlain Farms 60-B6 Charlesbois City Market Cumberland Farms # 4018 Daly Residence Dirmaier Residence EB Taft School Ethan Allen Mobil Former Kilburn & Gates Industries Former St. Johnsbury Trucking Hamlin Residence Handy's Texaco Howard Opera House Hutchin's Lot		1,321.05	2,746.56 14,624.51 319,387.39 8,710.63 58,442.06 40,854.05 88,867.49 4,996.27 34,684.95 86,402.22 18,211.09 6,116.05 280.00 14,915.75 35,147.39 5,636.00 0.00 -9,015.38 277,615.87 2,541.05 73,473.24 40,549.35 88,150.55 31,191.32 5,725.11	2,74 14,63 319,38 8,77 58,44 40,84 88,86 4,99 34,68 89,02 18,22 6,11 5,63 -9,07 277,66 3,88 73,41 40,54 88,11 5,72
urke urlington	Burke Mountain Academy 14 Browns Court 151-161 St Paul 20 Rock Point Circle 266 Champlain St 281 Pearl Street 351 Pine Street 351 Pine Street A & D Automotive Battery Street Extention Burlington Public Works Garage Burlington Wastewater Treatment Champlain Farms 60-B6 Charlesbois City Market Cumberland Farms # 4018 Daly Residence Dirmaier Residence EB Taft School Ethan Allen Mobil Former Kilburn & Gates Industries Former St. Johnsbury Trucking Hamlin Residence Handy's Texaco Howard Opera House Hutchin's Lot Independent Foods			2,746.56 14,624.51 319,387.39 8,710.63 58,442.06 40,854.05 88,867.49 4,996.27 34,684.95 86,402.22 18,211.09 6,116.05 280.00 14,915.75 35,147.39 5,636.00 0.00 -9,015.38 277,615.87 2,541.05 73,473.24 40,549.35 88,150.55 31,191.32 5,725.11 512,109.71	2,74 14,62 319,38 8,77 58,44 40,81 88,86 4,99 34,61 89,02 18,22 6,11 26 14,97 35,14 5,63 -9,07 277,67 3,86 73,47 40,54 88,11 31,118 5,77 512,56
urke urlington	Burke Mountain Academy 14 Browns Court 151-161 St Paul 20 Rock Point Circle 266 Champlain St 281 Pearl Street 351 Pine Street 351 Pine Street A & D Automotive Battery Street Extention Burlington Public Works Garage Burlington Wastewater Treatment Champlain Farms 60-B6 Charlesbois City Market Cumberland Farms # 4018 Daly Residence Dirmaier Residence EB Taft School Ethan Allen Mobil Former Kilburn & Gates Industries Former St. Johnsbury Trucking Hamlin Residence Handy's Texaco Howard Opera House Hutchin's Lot Independent Foods Jean Reed Residence		1,321.05	2,746.56 14,624.51 319,387.39 8,710.63 58,442.06 40,854.05 88,867.49 4,996.27 34,684.95 86,402.22 18,211.09 6,116.05 280.00 14,915.75 35,147.39 5,636.00 0.00 -9,015.38 277,615.87 2,541.05 73,473.24 40,549.35 88,150.55 31,191.32 5,725.11 512,109.71 1,475.00	2,74 14,62 319,38 8,7' 58,44 40,81 88,86 4,99 34,66 89,02 18,2' 6,11' 214,9' 35,14 5,63 -9,0' 277,6' 3,86 73,44 40,54 88,15 5,12 512,56 1,47'
irke irlington	Burke Mountain Academy 14 Browns Court 151-161 St Paul 20 Rock Point Circle 266 Champlain St 281 Pearl Street 351 Pine Street A & D Automotive Battery Street Extention Burlington Wastewater Treatment Champlain Farms 60-B6 Charlesbois City Market Cumberland Farms # 4018 Daly Residence Dirmaier Residence EB Taft School Ethan Allen Mobil Former Kilburn & Gates Industries Former St. Johnsbury Trucking Hamlin Residence Handy's Texaco Howard Opera House Hutchin's Lot Independent Foods Jean Reed Residence Kathy Fletcher Residence		1,321.05	2,746.56 14,624.51 319,387.39 8,710.63 58,442.06 40,854.05 88,867.49 4,996.27 34,684.95 86,402.22 18,211.09 6,116.05 280.00 14,915.75 35,147.39 5,636.00 0.00 -9,015.38 277,615.87 2,541.05 73,473.24 40,549.35 88,150.55 31,191.32 5,725.11 512,109.71 1,475.00 5,856.37	2,74 14,62 319,38 8,77 58,44 40,84 88,89,02 18,22 6,11 276,617 277,67 35,14 40,52 88,115 5,72 512,56 1,47
urke urlington	Burke Mountain Academy 14 Browns Court 151-161 St Paul 20 Rock Point Circle 266 Champlain St 281 Pearl Street 351 Pine Street 351 Pine Street A & D Automotive Battery Street Extention Burlington Public Works Garage Burlington Wastewater Treatment Champlain Farms 60-B6 Charlesbois City Market Cumberland Farms # 4018 Daly Residence Dirmaier Residence EB Taft School Ethan Allen Mobil Former Kilburn & Gates Industries Former St. Johnsbury Trucking Hamlin Residence Handy's Texaco Howard Opera House Hutchin's Lot Independent Foods Jean Reed Residence Katty Fletcher Residence Lloyd Residence		1,321.05	2,746.56 14,624.51 319,387.39 8,710.63 58,442.06 40,854.05 88,867.49 4,996.27 34,684.95 86,402.22 18,211.09 6,116.05 280.00 14,915.75 35,147.39 5,636.00 0.00 -9,015.38 277,615.87 2,541.05 73,473.24 40,549.35 88,150.55 31,191.32 5,725.11 512,109.71 1,475.00 5,856.37 6,893.00	2,74 14,62 319,38 8,77 58,44 40,88 88,86 4,99 34,68 89,02 18,27 6,11 26 14,97 35,14 5,66 73,47 40,54 88,11 5,72 512,56 1,48
urke urlington	Burke Mountain Academy 14 Browns Court 151-161 St Paul 20 Rock Point Circle 266 Champlain St 281 Pearl Street 351 Pine Street A & D Automotive Battery Street Extention Burlington Wastewater Treatment Champlain Farms 60-B6 Charlesbois City Market Cumberland Farms # 4018 Daly Residence Dirmaier Residence EB Taft School Ethan Allen Mobil Former Kilburn & Gates Industries Former St. Johnsbury Trucking Hamlin Residence Handy's Texaco Howard Opera House Hutchin's Lot Independent Foods Jean Reed Residence Kathy Fletcher Residence		1,321.05	2,746.56 14,624.51 319,387.39 8,710.63 58,442.06 40,854.05 88,867.49 4,996.27 34,684.95 86,402.22 18,211.09 6,116.05 280.00 14,915.75 35,147.39 5,636.00 0.00 -9,015.38 277,615.87 2,541.05 73,473.24 40,549.35 88,150.55 31,191.32 5,725.11 512,109.71 1,475.00 5,856.37	2,74 14,63 319,36 8,77 58,44 40,84 88,86 4,99 34,66 89,00 18,22 6,11 5,66 -9,00 277,66 3,86 73,41 40,55 88,11 31,13 5,72 512,56 1,48
urke urlington urlington urlington urlington urlington urlington urlington	Burke Mountain Academy 14 Browns Court 151-161 St Paul 20 Rock Point Circle 266 Champlain St 281 Pearl Street 351 Pine Street 351 Pine Street A & D Automotive Battery Street Extention Burlington Public Works Garage Burlington Wastewater Treatment Champlain Farms 60-B6 Charlesbois City Market Cumberland Farms # 4018 Daly Residence Dirmaier Residence EB Taft School Ethan Allen Mobil Former Kilburn & Gates Industries Former St. Johnsbury Trucking Hamlin Residence Handy's Texaco Howard Opera House Hutchin's Lot Independent Foods Jean Reed Residence Katty Fletcher Residence Lloyd Residence		1,321.05	2,746.56 14,624.51 319,387.39 8,710.63 58,442.06 40,854.05 88,867.49 4,996.27 34,684.95 86,402.22 18,211.09 6,116.05 280.00 14,915.75 35,147.39 5,636.00 0.00 -9,015.38 277,615.87 2,541.05 73,473.24 40,549.35 88,150.55 31,191.32 5,725.11 512,109.71 1,475.00 5,856.37 6,893.00	2,74 14,63 319,38 8,7' 58,44 40,8t 88,86 4,99 34,6t 89,00 18,2' 6,1' 217,6' 3,5t 40,54 88,1t 31,1t 5,88 73,4' 5,86 1,4' 5,86 6,86 6,86 6,90,7'
urke urlington	Burke Mountain Academy 14 Browns Court 151-161 St Paul 20 Rock Point Circle 266 Champlain St 281 Pearl Street 351 Pine Street 351 Pine Street A & D Automotive Battery Street Extention Burlington Public Works Garage Burlington Wastewater Treatment Champlain Farms 60-B6 Charlesbois City Market Cumberland Farms # 4018 Daly Residence Dirmaier Residence EB Taft School Ethan Allen Mobil Former Kilburn & Gates Industries Former St. Johnsbury Trucking Hamlin Residence Handy's Texaco Howard Opera House Hutchin's Lot Independent Foods Jean Reed Residence Kathy Fletcher Residence Lloyd Residence Mansfield Professional Building Message Center		1,321.05	2,746.56 14,624.51 319,387.39 8,710.63 58,442.06 40,854.05 88,867.49 4,996.27 34,684.95 86,402.22 18,211.09 6,116.05 280.00 14,915.75 35,147.39 5,636.00 0.00 -9,015.38 277,615.87 2,541.05 73,473.24 40,549.35 88,150.55 31,191.32 5,725.11 512,109.71 1,475.00 5,856.37 6,893.00 500,777.07 6,290.05	2,74 14,62 319,38 8,7' 58,44 40,81 88,86 4,99 34,66 89,02 18,2' 14,9' 35,1' 5,63 -9,0' 277,6' 3,86 73,4' 40,5' 88,1! 31,1! 5,72' 512,56 1,47' 5,88 6,88 500,7' 6,28
urke urlington	Burke Mountain Academy 14 Browns Court 151-161 St Paul 20 Rock Point Circle 266 Champlain St 281 Pearl Street 351 Pine Street A & D Automotive Battery Street Extention Burlington Wastewater Treatment Champlain Farms 60-B6 Charlesbois City Market Cumberland Farms # 4018 Daly Residence Dirmaier Residence EB Taft School Ethan Allen Mobil Former St. Johnsbury Trucking Hamlin Residence Handy's Texaco Howard Opera House Hutchin's Lot Independent Foods Jean Reed Residence Kathy Fletcher Residence Lloyd Residence Mansfield Professional Building Message Center Moran Plant		1,321.05	2,746.56 14,624.51 319,387.39 8,710.63 58,442.06 40,854.05 88,867.49 4,996.27 34,684.95 86,402.22 18,211.09 6,116.05 280.00 14,915.75 35,147.39 5,636.00 0.00 -9,015.38 277,615.87 2,541.05 73,473.24 40,549.35 88,150.55 31,191.32 5,725.11 512,109.71 1,475.00 5,856.37 6,893.00 500,777.07 6,290.05 51,982.57	2,74 14,62 319,38 8,77 58,44 40,81 88,89,02 18,22 6,11 276,617 277,6,73 51,25 1,47 5,77 5,85 6,88 500,77 6,25
urke urlington	Burke Mountain Academy 14 Browns Court 151-161 St Paul 20 Rock Point Circle 266 Champlain St 281 Pearl Street 351 Pine Street 351 Pine Street A & D Automotive Battery Street Extention Burlington Public Works Garage Burlington Wastewater Treatment Champlain Farms 60-B6 Charlesbois City Market Cumberland Farms # 4018 Daly Residence Dirmaier Residence EB Taft School Ethan Allen Mobil Former Kilburn & Gates Industries Former St. Johnsbury Trucking Hamlin Residence Handy's Texaco Howard Opera House Hutchin's Lot Independent Foods Jean Reed Residence Kathy Fletcher Residence Lloyd Residence Mansfield Professional Building Message Center Moran Plant North Beach Maintenance Facility		1,321.05	2,746.56 14,624.51 319,387.39 8,710.63 58,442.06 40,854.05 88,867.49 4,996.27 34,684.95 86,402.22 18,211.09 6,116.05 280.00 14,915.75 35,147.39 5,636.00 0.00 -9,015.38 277,615.87 2,541.05 73,473.24 40,549.35 88,150.55 31,191.32 5,725.11 512,109.71 1,475.00 5,856.37 6,893.00 500,777.07 6,290.05 51,982.57 13,484.34	2,74 14,62 319,38 8,77 58,44 40,88 88,86 4,99 34,68 89,02 18,27 6,11 26 14,97 35,14 5,66 73,47 40,54 88,11 5,72 512,56 1,48 5,68 500,77 6,28 51,98
urke urlington	Burke Mountain Academy 14 Browns Court 151-161 St Paul 20 Rock Point Circle 266 Champlain St 281 Pearl Street 351 Pine Street 351 Pine Street A & D Automotive Battery Street Extention Burlington Public Works Garage Burlington Wastewater Treatment Champlain Farms 60-B6 Charlesbois City Market Cumberland Farms # 4018 Daly Residence Dirmaier Residence EB Taft School Ethan Allen Mobil Former Kilburn & Gates Industries Former St. Johnsbury Trucking Hamlin Residence Handy's Texaco Howard Opera House Hutchin's Lot Independent Foods Jean Reed Residence Kathy Fletcher Residence Lloyd Residence Mansfield Professional Building Message Center Moran Plant North Beach Maintenance Facility Pearl Street Mobil		1,321.05	2,746.56 14,624.51 319,387.39 8,710.63 58,442.06 40,854.05 88,867.49 4,996.27 34,684.95 86,402.22 18,211.09 6,116.05 280.00 14,915.75 35,147.39 5,636.00 0.00 -9,015.38 277,615.87 2,541.05 73,473.24 40,549.35 88,150.55 31,191.32 5,725.11 512,109.71 1,475.00 5,856.37 6,893.00 500,777.07 6,290.05 51,982.57 13,484.34 6,357.60	2,74 14,62 319,38 8,77 58,44 40,81 88,86 4,99 34,66 89,02 18,22 6,11 2,6 14,9 35,14 5,63 40,54 88,16 31,18 5,17 512,56 1,44 5,88 500,77 6,22 51,98 13,44 6,38
urke urlington	Burke Mountain Academy 14 Browns Court 151-161 St Paul 20 Rock Point Circle 266 Champlain St 281 Pearl Street 351 Pine Street 351 Pine Street A & D Automotive Battery Street Extention Burlington Public Works Garage Burlington Wastewater Treatment Champlain Farms 60-B6 Charlesbois City Market Cumberland Farms # 4018 Daly Residence Dirmaier Residence EB Taft School Ethan Allen Mobil Former Kilburn & Gates Industries Former St. Johnsbury Trucking Hamlin Residence Handy's Texaco Howard Opera House Hutchin's Lot Independent Foods Jean Reed Residence Kathy Fletcher Residence Lloyd Residence Mansfield Professional Building Message Center Moran Plant North Beach Maintenance Facility Pears Grain		1,321.05	2,746.56 14,624.51 319,387.39 8,710.63 58,442.06 40,854.05 88,867.49 4,996.27 34,684.95 86,402.22 18,211.09 6,116.05 280.00 14,915.75 35,147.39 5,636.00 0.00 -9,015.38 277,615.87 2,541.05 73,473.24 40,549.35 88,150.55 31,191.32 5,725.11 512,109.71 1,475.00 5,856.37 6,893.00 500,777.07 6,290.05 51,982.57 13,484.34 6,357.60 9,841.44	2,74 14,62 319,38 8,77 58,44 40,85 88,86 4,99 34,66 89,02 18,21 6,111 211 277,61 3,86 73,47 40,54 88,15 31,15 5,77 512,56 1,47 5,88 6,88 500,77 6,25 51,96
urke urlington	Burke Mountain Academy 14 Browns Court 151-161 St Paul 20 Rock Point Circle 266 Champlain St 281 Pearl Street 351 Pine Street 351 Pine Street A & D Automotive Battery Street Extention Burlington Public Works Garage Burlington Wastewater Treatment Champlain Farms 60-B6 Charlesbois City Market Cumberland Farms # 4018 Daly Residence Dirmaier Residence EB Taft School Ethan Allen Mobil Former Kilburn & Gates Industries Former St. Johnsbury Trucking Hamlin Residence Handy's Texaco Howard Opera House Hutchin's Lot Independent Foods Jean Reed Residence Kathy Fletcher Residence Lloyd Residence Mansfield Professional Building Message Center Moran Plant North Beach Maintenance Facility Pearl Street Mobil		1,321.05	2,746.56 14,624.51 319,387.39 8,710.63 58,442.06 40,854.05 88,867.49 4,996.27 34,684.95 86,402.22 18,211.09 6,116.05 280.00 14,915.75 35,147.39 5,636.00 0.00 -9,015.38 277,615.87 2,541.05 73,473.24 40,549.35 88,150.55 31,191.32 5,725.11 512,109.71 1,475.00 5,856.37 6,893.00 500,777.07 6,290.05 51,982.57 13,484.34 6,357.60	2,74 14,62 319,38 8,77 58,44 40,85 88,86 4,99 34,66 89,02 18,21 6,111 211 277,61 3,86 73,47 40,54 88,15 31,15 5,77 512,56 1,47 5,88 6,88 500,77 6,25 51,96
urke urlington	Burke Mountain Academy 14 Browns Court 151-161 St Paul 20 Rock Point Circle 266 Champlain St 281 Pearl Street 351 Pine Street 351 Pine Street A & D Automotive Battery Street Extention Burlington Public Works Garage Burlington Wastewater Treatment Champlain Farms 60-B6 Charlesbois City Market Cumberland Farms # 4018 Daly Residence Dirmaier Residence EB Taft School Ethan Allen Mobil Former Kilburn & Gates Industries Former St. Johnsbury Trucking Hamlin Residence Handy's Texaco Howard Opera House Hutchin's Lot Independent Foods Jean Reed Residence Kathy Fletcher Residence Lloyd Residence Mansfield Professional Building Message Center Moran Plant North Beach Maintenance Facility Pears Grain		1,321.05	2,746.56 14,624.51 319,387.39 8,710.63 58,442.06 40,854.05 88,867.49 4,996.27 34,684.95 86,402.22 18,211.09 6,116.05 280.00 14,915.75 35,147.39 5,636.00 0.00 -9,015.38 277,615.87 2,541.05 73,473.24 40,549.35 88,150.55 31,191.32 5,725.11 512,109.71 1,475.00 5,856.37 6,893.00 500,777.07 6,290.05 51,982.57 13,484.34 6,357.60 9,841.44	2,74 14,62 319,38 8,71 58,44 40,85 88,86 4,99 34,68 89,02 18,21 6,11 27,61 3,86 73,47 40,54 88,15 31,19 5,77 512,56 1,47 5,88 6,88 500,77 6,22 51,98 13,44 6,38 9,84
urke urlington	Burke Mountain Academy 14 Browns Court 151-161 St Paul 20 Rock Point Circle 266 Champlain St 281 Pearl Street 351 Pine Street A & D Automotive Battery Street Extention Burlington Public Works Garage Burlington Wastewater Treatment Champlain Farms 60-B6 Charlesbois City Market Cumberland Farms # 4018 Daly Residence Dirmaier Residence EB Taft School Ethan Allen Mobil Former Kilburn & Gates Industries Former St. Johnsbury Trucking Hamlin Residence Handy's Texaco Howard Opera House Hutchin's Lot Independent Foods Jean Reed Residence Kathy Fletcher Residence Lloyd Residence Mansfield Professional Building Message Center Moran Plant North Beach Maintenance Facility Pearl Street Mobil Pease Grain Phelps-Kinsey Residence		1,321.05	2,746.56 14,624.51 319,387.39 8,710.63 58,442.06 40,854.05 88,867.49 4,996.27 34,684.95 86,402.22 18,211.09 6,116.05 280.00 14,915.75 35,147.39 5,636.00 0.00 -9,015.38 277,615.87 2,541.05 73,473.24 40,549.35 88,150.55 31,191.32 5,725.11 512,109.71 1,475.00 5,856.37 6,893.00 500,777.07 6,290.05 51,982.57 13,484.34 6,357.60 9,841.44 1,451.29	51,62 2,74 14,62 319,38 8,771 58,44 40,85 88,86 4,99 34,68 88,9,02 18,21 6,11 27,61 3,86 73,47 40,54 88,15 31,19 5,77 512,56 6,29 50,077 6,29 51,98 13,48 6,35 9,84 1,45

e Location	PCF Site Name	Admin	PCF - 3rd Party	Remediation UST Loans	Total
Burlington Burlington	Salvation Army Simon's Downtown Quick Stop		15,409.62	2,683.12 379,684.10	2,683 395,093
Burlington	Sketchly Services		15,409.02	4,606.26	4,606
urlington	Spillanes Petco			199,790.77	199,790
urlington	Spillanes Texaco			22,141.89	22,141
urlington	Tamarack Automotive			57,707.61	57,707
urlington	UVM Centennial Field			102,846.20	102,846
urlington	Wesco Oil		8,694.28		252,285
urlington	Young Residence		0,034.20	77,413.20	77,413
abot	1807 Bricketts Crossing			3,872.00	3,872
abot	Cabot Garage		8,355.96		14,442
abot	Cabot Carage Cabot Town Garage		0,000.00	11,742.15	11,742
abot	Dereks Country Store		80,400.61	634,731.50	715,132
abot	Ed Cruz Residence		00,400.01	5,598.75	5,598
abot	Harry's Hardware			1,078.20	1,078
abot	Houston Farm			689.11	689
alais	Fellows Property			0.00	000
alais	Himes Property			4,932.69	4,932
alais	Route 14			151,483.46	151,483
alais	Sheldon Residence		7,975.92		7,975
alais	Darryl Morse Farm		1,010.02	9,284.90	9,284
ambridge	Cambridge Service Center			126,041.08	126,041
ambridge	Garamella Property			15,700.66	15,700
ambridge	GW Tatro			66,644.59	66,644
ambridge	Hobbs Residence			1,006.56	1,006
ambridae	Jefferson Fire Station			94,190.76	94,190
ambridge ambridge	Madonna Mobil			7,995.15	94, 190 7,995
ambridge	Tilton Property			5,216.60	7,995 5,216
anaan	Ethan Allen				
anaan				56,551.63	56,551 64,833
astleton	Noyes Express Bamforth Residence		209.80	64,833.54	
astleton			209.00	****	209 190
	Castleton Library		E0.0E	190.99	
astleton	Hutchin & White Fuels		52.65	•	63,298
astleton	Hydeville Hutchins Fuel			12,556.91	12,556
stleton	McMahon Residence			2,270.00	2,270
astleton	Castleton Tenney Brook			2,424.43	2,424
avendish	Atherton Mill			5,168.27	5,168
avendish	Former Cota & Cota Proctorsville Bulk			3,019.20	3,019
narleston	Danes Store		40.075.00	15,288.63	15,288
narleston	W. Charleston Contaminated Wells		46,275.98	*	254,915
narleston	West Charleston town Garage		7.500.50	320,682.95	320,682
narlotte	Cedar Beach		7,596.50		7,791
narlotte	Charlotte Berry Farm			2,185.75	2,185
harlotte	Charlotte Masonic Lodge		0.050.00	1,705.05	1,705
narlotte	Marbles' Store		9,053.60	*	83,822
harlotte	Nordic Farm			79,848.88	79,848
narlotte	Plouffe Farm		00.475.00	17,788.20	17,788
nelsea	Campbell's Garage		92,475.80		555,358
nelsea	Chelsea Public Well			82,780.09	82,780
nelsea	Upham's Store		5,564.72		107,505
nester	Chester Tire Center			81,580.60	81,580
nester	Gagnon Kerosene Spill			0.00	(
nester	John Hennessey Property			634.18	634
nester	Miller's General Store		7,690.81	448,348.36	456,039
nester	Patsy & Leon Holton			4,569.45	4,569
nester	R.B. Erskines'			10,626.06	10,626
nester	Scott Hinckley			23,806.95	23,806
nester	Soap Shed Laundromat			44,921.41	44,92
nester	Stoddard		14,724.57		14,724
nester	Sweet Residence			6,820.79	6,820
nester	Vermont Foam			65,760.70	65,760
nester	Winnicki Residence			0.00	(
nester	Former Chester Jiffy Mart			10,217.33	10,217
nittenden	Chittenden Mills Beverage			88,486.79	88,486
nittenden	Wooden Barrel Country Store			423,467.38	423,467
arendon	Craig Billings Property			0.00	(
arendon	Judy & Jorgy's	-19	83 494,625.10		1,681,114
arendon	Mill River Condos			8,951.78	8,95
olchester	Bombard Residence			7,588.90	7,588
olchester	Cumberland Farms		8,607.13		8,607
olchester	FW Whitcomb Quarry			20,424.14	20,424
olchester	Hershberg's			128,755.64	128,755
olchester	Hilltop Sunoco			341,404.44	341,40
olchester	Hilltop Texaco			104,053.53	104,05
olchester	Lake Shore Citgo			3,491.44	3,49
olchester	Lews Corner Store			77,747.07	77,74
olchester	Mary's Market			361,977.84	361,97
olchester	Smith Petroleum			273,810.84	273,810
olchester	St Michaels College - Joyce Hall			14,658.00	14,658
vicileatei	- 5 ,				
olchester	St. Michaels College - Senior Hall			154,082.36	154,082

e Location	PCF Site Name	Admin	PCF - 3rd Party	Remediation UST Loans	Total
oncord orinth	North Concord General Store E. Corinth General Store		2,697.37	112,551.70 601,382.46	112,551 604,079
orinth	Martins Old Country Store		188.90	44,678.79	44,867
orinth	Robert Bartlett Property		100.90	5,107.99	5,107
ornwall	Burnham Residence		3,198.16	3,848.56	7,046
ornwall	Former Ringeys Garage		3,190.10	23.223.08	23,223
ornwall	Isham Property			6,944.13	6,944
oventry	Burkewitz			11,309.15	11,309
raftsbury	Common View Storage			34,649.91	34,649
raftsbury	Craftsbury Fire Dept			323.61	323
raftsbury	Pete's Greens			17,813.36	17,813
anby	Danby Four Corners Store			3,654.98	3,654
anby	Morrisey's Mercantile			9,856.09	9,856
anby	Smokey House Center			4,643.73	4,643
anville	Calkins Excavating			6,620.94	6,620
anville	Dunbar Property			17,602.97	17.602
anville	Halstead Residence			331.11	331
anville	Joes Pond Country Store			78,110.11	78,110
anville	Mitchell Residence			0.00	70,110
anville	Pelletier Residence			21,671.66	21,671
anville	Roadside		48,905.28	21,071.00	48,905
anville	Stewart Property		40,903.20	2,510.38	2,510
erby	Ammex Tax & Duty Free			9,088.83	9,088
erby	Citizens Utilities Pine Hill Warehouse			35,619.58	35,619
erby	Derby Corner Mini Mart			35,052.50	35,052
erby erby	Derby Line Mainway		1,317.00	35,052.50 760,815.32	762,132
erby erby	Derby Line Mainway Derby Short Stop Mobil		1,317.00	10,094.35	10,094
erby	Derby Spill			0.00	10,094
-	Derby Spill Derby Trailer Park			2,957.14	2,957
erby erby	Derby Trailer Park Don's Auto			2,957.14 56,731.95	2,957 56,731
•					
erby	Fred's Plumbing & Heating			-2,082.07	-2,082
erby	Fred's Plumbing & Heating - Bulk Storage Jenness Residence			79,041.81	79,041
erby				13,540.76	13,540
erby	Marsh Residence			0.00	4 244
erby	Spates Property			1,341.95	1,341
erby	_ Tivoly USA			8,718.74	8,718
orset	Citron Property			6,213.79	6,213
orset	Dorset Town Garage			16,667.85	16,667
orset	Robbins Property			11,123.43	11,123
orset	South Dorset General Store		400.00	140.00	140
orset	_ Tron Residence		120.00	007.000.04	120
over	Christys Market North			237,308.21	237,308
over	Christys Market South			117,347.77	117,347
over	Dover T Garage			21,274.32	21,274
over	Dover Wells		15,305.78	4,538.82	19,844
over	East Dover Fire Dept.			7,867.41	7,867
over	Moulton Residence		1,697.34		1,697
over	Red Cricket Inn			2,578.13	2,578
ummerston	After-The-Fall Building			3,597.63	3,597
ummerston	AOT Dummerston			130.00	130
ummerston	Calvin Farwell Residence			841.91	841
ummerston	West River Valley Market		492.20	366,665.76	367,157
uxbury	Cherry Holmes Residence			17,678.57	17,678
st Montpelier	Dudley's Store		364,866.35	172,866.00	537,732
st Montpelier	Strong Property			3,083.00	3,083
ast Montpelier	Coca-Cola			66,280.42	66,280
den	Eden General Store			93,254.91	93,254
den	Schultz Residence			18,173.96	18,173
nosburg	A Brown			34,662.26	34,662
nosburg	Blouin Brothers Bulk Fuel Facility			27,327.49	27,327
nosburg	Charlies Quick Stop		103,360.24	274,206.33	377,566
nosburg	Desautels Trucking		284.00	13,851.40	14,135
nosburg	Enosburg Mobil			175,463.21	175,463
nosburg	Kevin Bellevue Residence			10,905.48	10,905
nosburg	Kevin's Korner Market			30,733.17	30,733
nosburg	Pattee's 108 Market		4,079.14	114,330.22	118,409
ssex	Abrams' Sunoco		•	18,144.00	18,144
ssex	Busheys Sunoco			368,482.94	368,482
sex	Champlain Farms			841,224.23	841,224
ssex	Corner Gas			10,656.21	10,656
ssex	Duff Residence			0.00	. 5,555
ssex	East Creek Condos		65.63		65
ssex	Ehlers Mobil		658.28	18,427.87	19,086
ssex	Essex discount Beverage		000.20	4,187.42	4,187
ssex	Essex Go Go			13,969.43	13,969
SSEX	Essex Gulf			14,424.52	14,424
SSEX	Essex Guii Essex Shopping Plaza			4,494.79	4,494
SSEX	Grace United Church			7,098.38	7,098
ssex	Kinaman Residence				
33CA				4,050.49	4,050
ssex ssex	McEwing Oil Parks Residence		226.25	6,274.51 40.25	6,274 266

e Location	PCF Site Name	Admin	PCF - 3rd Party	Remediation UST Loans	Total
ssex ssex	Road Res-Q Robinson Bulk			31,638.21 9.446.91	31,638.
sex	Simon's Essex Center			2,766.00	9,446. 2,766.
sex sex	Simon's Essex Center Simon's Five Corners			85,796.36	2,766. 85,796.
sex	Taylor Residence			9,141.49	9,141.
ir Haven	Burke Auto			9,747.04	9,747.
ir Haven	Fair Haven Mobil			86,942.38	86,942.
ir Haven	Fair Haven Smart Stop			3,399.00	3,399.
ir Haven	Fair Haven Truck Stop			4,360.13	4,360.
air Haven	Noah McDermott Property			158.00	158.
air Haven	Sherman Allen Bulk Plant			40,369.11	40,369.
air Haven	Showcase Video			19,869.40	19,869.
air Haven	Stewarts Shop			223,807.99	223,807.
airfax	Former KMC Auto			9,543.26	9,543
airfax	Former Nan's Mobil		E 022 20	204,166.04	204,166
airfax airfield	Minors Country Store Bernard Farm		5,633.29	223,451.79 23,021.43	229,085
airfield	Browns ABC			27,570.52	23,021 27,570
irfield	Old Hotel			140.00	140
airfield	Stones Texaco			21,708.23	21,708
irlee	Bonnie Oakes			32,932.27	32,932
airlee	Estelle Blake Estate			717.28	717
irlee	Wings Market			13,018.96	13.018
yston	T Reynolds Property			30,709.94	30,709
rrisburg	Assembly of God Christian Center			5,107.52	5,107
rrisburg	Dedrick Property			3,188.13	3,188
rrisburg	Devine Sales & Service			7,203.19	7,203
errisburg	Former Little Otter General Store			11,559.79	11,559
rrisburg	Jimmos Market			5,712.94	5,712
rrisburg	Northburg Store			1,459.91	1,459
errisburg	Palmers Garage			4,264.80	4,264
errisburg	Peg Kadima-Mazela Residence			110.00	110
errisburg	Reinhardt Residence			9,863.19	9,863
errisburg	Roberts Residence		1,422.90		1,422
etcher	Naylor Residence		1,800.11	978.74	2,778
anklin	Dick Wright Ford		457 400 00	135,238.25	135,238
anklin	Lake Carmi Mobil		157,426.86	738,269.64	895,696
anklin	Pierce Farm		30,619.94	2 004 50	30,619
eorgia	Dean Residence			3,894.50	3,894
eorgia	East End Quick Stop			15,487.05	15,487
eorgia eorgia	Former Georgia Market Georgia Central Market			7,922.88 347,291.40	7,922 347,291
eorgia eorgia	Georgia Mobil			520,760.69	520,760
lover	Conley Property			23,823.01	23,823
lover	Glover Community School			13,185.26	13,185
lover	Lake Parker Country Store			106,578.59	106,578
lover	West Glover Ambulance			78,841.59	78,841
rafton	Grafton Town Garage			1,052.14	1,052
afton	Grafton Village Garage			13,263.07	13,263
rafton	Pollio Residence			9,945.52	9,945
rand Isle	A & B Beverage			13,551.77	13,551
rand Isle	Chernesky Property		3,547.75	83,381.92	86,929
and Isle	Grand Isle Store			22,837.52	22,837
and Isle	Olson Property			2,610.31	2,610
and Isle	Todd Pratt Camp			6,490.90	6,490
ranville	Gertrude Harris Property		123.62	6,824.56	6,948
anville	Granville Store			4,991.32	4,991
eensboro	Greensboro Garage		30,243.09	360,710.58	390,953
eensboro	Greensboro Town Garage			140.00	140
ilford	Guilford Country Store		626.79	7,211.12	7,837
ilford	Henry Transportation			3,867.54	3,867
ilford	Redlinger Property		47.040.54	9,692.43	9,692
uilford ilifax	Shaw Water Supply Well		17,310.51	751.79	18,062
ıncock	Halifax Town Garage Hubbard's Store			8,132.12 5,305.99	8,132 5,305
ncock	Long Residence			5,305.99	5,305
rdwick	Brochu's Citgo			61,017.45	61,017
rdwick	Cota's Deli & Beverage			140,196.58	140,196
rdwick	Ed's Deli			109,181.03	109,181
ardwick	Hardwick Kwik Stop B		12.17	7,223.87	7,236
rdwick	Hardwick Motors		.2.17	28,356.35	28,356
ardwick	Hay's Texaco		209.69	851,102.04	851,311
ardwick	House of Pizza			41,850.57	41,850
ardwick	Jerome Property			31,368.43	31,368
ardwick	Mayo Residence		29,757.42	1,263.00	31,020
ardwick	Perry's Oil		,· · · · -	140.00	140
ardwick	Timerson Residence			6,524.67	6,524
ardwick	VSECU Property			21,578.16	21,578
ardwick	Walker Residence			22,834.99	22,834
artford	Al's Country Store			613.00	613

Site Location	PCF Site Name	Admin	PCF - 3rd Party	Remediation UST Loans	Total
Hartford Hartford	Bob's Service Center			12,396.87	12,396.87
Hartford	Bucklin Residence Calef Residence			1,716.10 0.00	1,716.10 0.00
Hartford	Concepts NREC			12,434.72	12,434.72
Hartford	Crossroads Store			462,338.11	462,338.11
Hartford	Ed's Sunoco			239,120.09	239,120.09
Hartford	Evans Fuel Mart			107,917.35	107,917.35
Hartford	Former Purcell Oil			25,572.46	25,572.46
Hartford Hartford	Former Socony Oil Hartford Oil			26,144.59 29,356.68	26,144.59 29,356.68
Hartford	Hartford School District			4,048.46	4.048.46
Hartford	Hotel Coolidge			5,579.60	5,579.60
Hartford	Johnson & Dix		-2,242.66	61,436.69	59,194.03
Hartford	Marble Residence			4,901.24	4,901.24
Hartford	Prospect Street			24,162.94	24,162.94
Hartford Hartford	Quechee Inn Quechee Jiffy Mart			1,635.81 1,306.58	1,635.81 1,306.58
Hartford	Quechee Mobil			144,652.07	144,652.07
Hartford	Steve's Mobil			189,730.27	189,730.27
Hartford	Thibideau Property			0.00	0.00
Hartford	Town of Hartford			29.55	29.55
Hartford	Twin State Fruit			1,360.00	1,360.00
Hartford	Walkers Apartments Ward Residence		E 449 E0	11,256.93	11,256.93
Hartford Hartford	White River Texaco		5,448.50	4,967.56	5,448.50 4,967.56
Hartford	Withington Estate			20,177.95	20,177.95
Hartland	Alice White Residence			865.55	865.55
Hartland	Hartland Post Office Property			16,570.72	16,570.72
Hartland	Hartland Water Supplies		281,971.80		921,177.18
Hartland	Jayrox Residence			0.00	0.00
Hartland Hartland	Mike's Store North Hartland Dry Kiln			3,030.04 3,081.51	3,030.04 3.081.51
Hartland	Varney Trucking			0.00	0.00
Highgate	Chevalier Drilling			4,814.00	4,814.00
Highgate	Dexter Residence		3,739.96		3,739.96
Highgate	Dostie Residence			10,543.90	10,543.90
Highgate	Highgate Village Mobil		4.057.07	585,855.76	585,855.76
Highgate Highgate	M & R Beverage Martins General Store		4,357.07	69,090.36	4,357.07 69,090.36
Hinesburg	Ballards Store			118,877.87	118,877.87
Hinesburg	Ben's Sandwiches			7,573.20	7,573.20
Hinesburg	Charland-Sweeney Residence			12,692.91	12,692.91
Hinesburg	Chittenden S. Supervisory District			105,901.87	105,901.87
Hinesburg	East Wind Condominiums			4,372.56	4,372.56
Hinesburg	Giroux Body Shop		4,789.74	•	138,838.21
Hinesburg Hinesburg	Habitat House Hart & Mead Texaco	_	-5.39 9,033.02	679.06 359,889.27	679.06 368,916.90
Hinesburg	Haulenbeek Property		407.58		63,659.29
Hinesburg	Hinesburg Short Stop			20,716.33	20,716.33
Hinesburg	International Cheese		17,382.47	170,102.46	187,484.93
Hinesburg	Iroquois Manufacturing		149.40	444.75	594.15
Hinesburg	Konstanien Afanasyev Residence		444 505 74	6,407.98	6,407.98
Hinesburg Hinesburg	Lantman's IGA Priest Residence		414,565.71	595,886.11 305.00	1,010,451.82 305.00
Holland	Savelle Property		6,159.90		57,813.03
Holland	Seguin Residence		0,100.00	9,528.98	9,528.98
Hubbardton	Herber Residence			550.00	550.00
Hubbardton	Lake Horatonia Cntry Store			173,333.52	173,333.52
Huntington	Beaudrys Store			273,871.32	273,871.32
Huntington	Burt White Residence		24 454 67	6,282.77	6,282.77
Huntington Huntington	Jacques Country Store Mountainview Trtmt Ctr		34,151.67	124,827.37 0.00	158,979.04 0.00
Huntington	Sam Norton Residence			3,315.87	3,315.87
Hyde Park	Common Ground			0.00	0.00
Hyde Park	Germaine Release		6,104.10	660.30	6,764.40
Hyde Park	Lamoille Union High School			394,613.13	394,613.13
Hyde Park	LaRosa's Market			3,607.30	3,607.30
Irasburg	Croteau's Garage		10 027 56	22,974.20	22,974.20
Irasburg Isle La Motte	Irasburg General Store Carson's Market		10,837.56 -600.00		1,216,967.44 1,010.00
Isle La Motte	Isle La Motte Country Store		-000.00	23,680.58	23,680.58
Jamaica	Former Videgain Proprety		3,753.59		7,481.62
Jamaica	George Perry Residence			2,230.64	2,230.64
Jamaica	Gilman Residence			1,256.80	1,256.80
Jamaica	Kearley Fuels		7,288.31		338,985.53
Jamaica Jamaica	Nichol's Residence Rawsonville	4	0.85 83,127.93	7,667.95 112,068.32	7,667.95 195,185.40
Jamaica	Jay Peak	-1	10.00 00,127.90	508,538.05	508,538.05
Jericho	Big Johns Riverside Store			37,158.22	37,158.22
Jericho	Clark Truck Center			280.00	280.00
Jericho	Desso's		19,657.87	110,348.35	130,006.22

Location	PCF Site Name	Admin	PCF - 3rd Party	Remediation	UST Loans Total
ericho	Jericho Country Store		4 000 50	4,122.69	4,12
richo	Nadeau Residence		1,098.52	,	3,82
richo	Weinberg Residence			420.00	42
hnson	Bradleys General Store		07.540.05	56,500.84	56,50
hnson	CH Sterns		27,510.65	- ,	59,57
hnson	DJs Corner Store			198,209.55	198,20
hnson	Former Cyprus Industrial Minerals			60,610.48	60,61
hnson	Hooper Residence			4,757.95	4,75
ohnson	Johnson Cold Springs		78,459.29		78,45
ohnson	Rober Jaquish			14,276.78	14,27
hnson	Sweet & Burt		35,834.75		35,83
ohnson	Village Citgo		3,736.94		153,83
ohnson	VT Electric Co-Op			187,841.15	187,84
illington	Harbo Mobil			516,370.39	516,37
illington	Killington Lower Maintenance Garage			27,978.28	27,97
illington	Pico Administration			275.70	279
illington	Summit Lodge	-16	.49 834,942.38	, ,	2,620,110
illington	The Deli At Killington			33,515.44	33,51
illington	Turn of the River Lodge			1,232.73	1,23
illington	Water Wheel Trading			45,382.31	45,38
irby	Sanborn Residence			4,639.49	4,63
eicester	Leicester General Store		19,213.50	66,905.59	86,11
eicester	Stacey Residence		2,668.79		2,66
eicester	Wideawake Residence			23,624.56	23,62
ncoln	Lincoln Town Garage			518.05	51
ncoln	Strickholm Farm			2,668.03	2,66
ncoln	Vallemar Farm			9,703.32	9,70
ondonderry	AOT			13,067.75	13,06
ondonderry	Center Service Center			37,025.70	37,02
ondonderry	Foster Residence			5,856.37	5,85
ondonderry	Londonderry Auto			132,698.77	132,69
ondonderry	Londonderry Citgo	-13	.40 125,938.30		642,514
ondonderry	Magic Mountain	10	. 10 120,000.00	83,910.33	83,91
ondonderry	Wileys Garage			25,120.07	25,12
udlow	Jewell Brook Mill			202,216.09	202,21
udlow	Ludlow Jiffy Mart				2,94
udlow	Ludlow Mobil		10,034.23	2,940.86	
			10,034.23		256,42
udlow	Texaco Food Mart			36,171.28	36,17
udlow	Town of Ludlow			3,700.57	3,70
udlow	Willett Farm			124,252.88	124,25
unenberg	Ling's Garage			400.00	40
yndon	Lyndon Town Garage			8,395.33	8,39
yndon	Marden Industries			5,395.93	5,39
yndon	Yersel Residence			57,366.91	57,36
yndonville	Caledonia Airport			2,491.17	2,49
yndonville	Caledonia Oil Service Station		25,593.54	,	225,70
yndonville	Chamberlain Bus Service			6,893.43	6,89
yndonville	Cumberland Farms # 4003			345,242.14	345,24
yndonville	Former Brooks Store			199,975.93	199,97
yndonville	Johns Automotive			692,448.67	692,44
yndonville	Lot # 155 Hemlock Lane			9,366.98	9,36
yndonville	Lyndon Pit Stop Valero			430,545.95	430,54
yndonville	Lyndonville Texaco		254,421.07	834,360.41	1,088,78
ndonville	Speedwell Gas			107,460.09	107,46
anchester	Burr & Burton High School			3,560.79	3,56
anchester	Former Police, Fire & R.			6,710.29	6,71
anchester	Four Winds Motel			14,363.22	14,36
anchester	Hand Chevrolet			7,725.47	7,72
anchester	Heaslip Fuels			7,828.53	7,82
anchester	Lustgarten Residence			8,812.20	8,81
anchester	Manchester Gulf			16,853.01	16,85
anchester	Maplefields Manchester			146,551.55	146,55
anchester	Northshire Book Store			8,400.80	8,40
	Real Sports			100,889.05	100,88
anchester					
anchester	St Pauls Catholic Church			6,417.91	6,41
anchester	Vogeler Residence		20.020.04	0.00	71.20
arlboro	Craft's Country Store		20,638.34	,	71,20
arlboro	Hogback Mountain		200 :-	3,527.90	3,52
arshfield	Carris Residence		982.12		21,65
arshfield	Corner Brook Store/Former Starch Factory			11,050.96	11,05
arshfield	Marshfield Village		1,525.40		14,09
iddlebury	Agway Middlebury			81,988.50	81,98
iddlebury	Betourney's Market		1,800.00	139,613.25	141,41
iddlebury	Court Street	301	.25	168,376.74	168,67
	Daytons Store		139,750.65		148,72
iddlebury	Former Tucker Residence		,	11,025.71	11,02
iddlebury iddlebury				15,664.52	15,66
iddlebury	Handy Brothers				
iddlebury iddlebury	Handy Brothers Lackards/Middlebury Mobil				
iddlebury iddlebury iddlebury	Lackards/Middlebury Mobil			145,745.61	145,74
iddlebury iddlebury					145,74: 3,70 241,93

	PCF Site Name	Admin	PCF - 3rd Party	Remediation UST Loans	
	Middlebury Beef & Grocery Supply			44,041.42	44,041
	Middlebury Citgo Middlebury College			20,686.26 4,633.84	20,686 4,633
	Middlebury Exxon			77,336.37	77,336
	Middlebury Mobil Middlebury Town Garage			117,670.13	117,670
	Otter Creek Bakery			73,440.73	73,440
•	•			5,708.71	5,708
/liddlebury	Palmer Spring Waterworks			9,504.04	9,504
/liddlebury	Paquette Self Storage			50,302.85	50,302
•	Randys Service Station			31,904.17	31,904
	Sprague Energy Terminal			21,042.10	21,042
	Village Court Plaza			60,420.36	60,420
•	Vocational Center			34,111.11	34,111
	Middlebury Natural Foods Cooperative			16,398.15	16,398
	Holmsten Property		04.000.54	8,276.18	8,276
	Middlesex Country Store		24,600.51	159,295.03	183,895
	Grant's General Store		6,057.58	1,916.81	7,974
	Parker Service Station		444.00	27,463.51	27,463
lilton	Former Arrowhead Body Shop		141.60	148,377.08	148,518
	Martys Mobil			18,027.10	18,027
	Milton Beverage Warehouse		5,127.39	12,868.72	17,996
	Milton General Store			344,346.04	344,346
lilton	Milton Midtown Mobil			18,335.32	18,335
lilton	Route 7; Milton		98,766.99	10,835.20	109,602
lilton	Rowley Fuels		15,619.44	409,660.93	425,280
lilton	Sabo Residence			4,610.76	4,610
ilton	Sperling Property			15,897.21	15,897
	Tina Terry Residence			8,358.35	8,358
	Lavalee Residence		3,567.86		3,567
	Monkton General Store		36,049.72	120,438.20	156,487
	Monkton Ridge		93,392.33	32,132.13	125.524
	Tracy Clark Property		55,552	18,664.44	18,664
	Wisowatty Residence		5,316.70	2,830.99	8,147
	Slyvesters Store		0,010.10	34,463.44	34,463
	The Sticks Country Store			27,506.83	27,506
lontpelier	Berlin & River Street		203,989.93	123,017.53	327,007
lontpelier	Bethany Congregational		203,909.93	4,639.42	4,639
lontpelier	Bob's Deli			255,024.21	255,024
lontpelier	Bobs Sunoco			4,370.80	4,370
•	Capital Deli			665,307.16	665,307
lontpelier	Capital Plaza		5 5 40 00	10,706.85	10,706
lontpelier	Carriveau's Gulf		5,549.26	703.50	6,252
•	Cumberland Farms # 4024		8,268.47	180,964.22	189,232
•	Glottman Residence			3,760.06	3,760
	Heney Building			5,871.19	5,87
	Jacobs' Property		1,405.50		1,405
	Montpelier Public Works			3,490.46	3,490
	Northlight Studio Press			4,758.25	4,758
	Parker Quik Stop			26,202.84	26,202
lontpelier	Paul Residence			1,313.15	1,313
lontpelier	Perrys Service Station			108,611.31	108,61
ontpelier	Pierce Mobil		93,643.20	66,388.42	160,03
ontpelier	Reed Property			4,499.47	4,499
	Sarducci's			36,244.10	36,24
	Sherwin Williams			41,656.36	41,656
	Swasey Property			1,182.84	1,182
	Taylor Parking Lot			144.08	144
	Thraser Residence			545.19	545
•	Tisdale Property			12,543.12	12,543
	Trading Post			3,797.80	3,797
	Utton's Muffler			2,857.16	2,857
•	VT College of Norwich			84,244.54	84,244
	VT Land Trust Property			4,956.08	4,956
•	Walker Motors Ford			97,085.10	97,085
	Moretown General Store				
				358,337.05	358,337
	Moretown Post Office			18,499.87	18,499
	Zschau Residence			49,961.48	49,96
	Tradewinds			42,921.54	42,92
	AOT Morrisville			5,028.51	5,028
	Bender Apartment Building			6,223.15	6,223
orristown	Bornemann & Green Maching Shop			6,457.21	6,457
orristown	Bourne's Bulk Plant			39,671.82	39,671
	Dexter Property			14,536.55	14,536
lorristown	Godfrey Property			5,643.69	5,643
	Lakeside Garage			26,793.00	26,793
	Macs Auto Care			8,071.40	8,07
	Morristown corner Store			228,156.80	228,156
	Morrisville Mobil			22,637.98	22,637
	Stowe Oil			304,837.32	304,837
lorristown	Sweet & Burt			37,923.72	37,923

Location	PCF Site Name	Admin	PCF - 3rd Party		T Loans Total
lount Holly	Ahlers Residence			130.00	130
lount Holly	Belmont General Store			9,214.25	9,214
ount Holly	Wilson Property			10,340.25	10,340
ount Tabor	McLellans Garage			39,713.70	39,713
ew Haven	7 & 17 Corner Store			439,876.28	439,876
ew Haven	Dagenais Residence			2,107.46	2,107
w Haven	New Haven Mobil	-5.70	152,834.03	1,441,398.77	1,594,227
ewark	Bald Hill Fish Hatchery		, , , , , , , , , , , , , , , , , , , ,	17,570.33	17,570
ewbury	Jays Place			56,044.72	56,044
-	Jiffy Mart			32,269.14	32,269
ewbury				·	· ·
ewbury	_ Taylor Chevrolet			5,241.97	5,241
ewfane	Flynn Residence			0.00	
ewfane	Former Cray Oil			15,331.47	15,331
ewfane	Gallup Residence			268.30	268
ewfane	Gordon Residence			3,894.38	3,894
ewfane	Newfane Service Center	-7.32	65,663.17	338,396.07	404,05
ewfane	So Newfane General Store		,	262.64	262
ewport City	Cumberland Farms # 4001		14,492.17		19,694
ewport City	Former HP Hood Building		3,944.65		62,398
			3,944.03		
ewport City	Former Orleans Candy			4,420.85	4,420
ewport City	Fred's Plumbing & Heating			2,082.07	2,082
ewport City	Fred's Plumbing & Heating	2,592.50		125,133.18	127,725
ewport City	Hayes Ford			13,054.31	13,054
ewport City	Jimmy's Quick Stop			138,966.50	138,966
ewport City	Maplefields Newport			3,478.60	3,478
ewport City	New City			6,078.05	6,078
	- 3			34,182.90	· ·
ewport City	Newport Car Wash			·	34,182
ewport City	Newport Center Store			150,550.73	150,550
ewport City	Newport City Garage			20,798.23	20,798
ewport City	Newport Mini Mart			31,024.55	31,024
ewport City	Newport Mobil			5,000.14	5,000
ewport City	Parker Block - Newport State Project			971.10	97
ewport City	Scott Farm			3,534.90	3,534
ewport City	United Church of Newport			2,876.40	2,876
	Collins Residence				
ewport Town				833.75	833
ewport Town	Former Country Emporium			267,909.45	267,909
ewport Town	Raboin Farm			25,951.23	25,95 ⁻
orth Hero	Baldwin Spill			23,969.08	23,969
orth Hero	Robares Harbor Store			95,176.08	95,176
orth Hero	Tudhope Marine			257,961.80	257,96
orthfield	Barbara Hill Residence			24,953.12	24,95
orthfield	Cumberland Farms # 4002		123.61	71,914.98	72,038
orthfield	Demar Residence		123.01		
				21,111.07	21,11
orthfield	Eastman Residence			25,166.84	25,166
orthfield	Gillespie Fuels			18,224.23	18,224
orthfield	Green Mountain Family Practice			25,687.62	25,687
orthfield	Lemery Store			732,622.69	732,622
orthfield	Northfield Green		4,316.53	420,616.21	424,932
orthfield	Northfield Gulf Station			15,238.38	15,238
orthfield	Roadside			3,692.12	3,692
orthfield	S. Village Mobil		39,612.75	,	212,296
			39,012.73	·	
orthfield	Severy Residence			5,057.39	5,05
orthfield	The Guest House			5,957.73	5,95
orton	Lake View Store			287,474.60	287,47
orton	Norton Gas			55,092.93	55,09
orwich	Agway Norwich		48,246.73	54,896.24	103,14
orwich	Braun Residence		.5,2.5.70	3,834.43	3,83
orwich	Dan & Whits General Store			5,845.10	5,84
orwich	Former Norwich Agway Bulk Plant			27,547.42	27,54
orwich	Johnson & Dix			108,061.97	108,06
range	Eric Relation Property			1,042.00	1,04
range	Pickel Residence			7,901.11	7,90
range	Former OJ Country Store			8,001.88	8,00
rwell	Former Audet Farm			26,860.24	26,86
well	Orwell Gas-N-Go			106,420.51	106,420
					5.86
rwell	Riendeau Residence		4 040 40	5,869.33	-,
wlet	Baker Residence		4,618.46	,	9,56
awlet	Chicken Alley		3,020.29	2,175.00	5,19
awlet	Froehlich Residence			7,632.03	7,63
wlet	Loomis Trucking			6,124.64	6,12
wiet	Mi-Laura Farm			5,204.66	5,20
awlet	Sherman Property			34,380.37	
					34,380
eacham	Bayley-Hazen Store			1,134.54	1,13
ttsfield	Demarsts Country Store			16,967.46	16,96
ttsford	E & D Auto Body			2,906.16	2,900
ttsford	Harvie Residence			6,250.01	6,250
	Kieths Country Store			50,855.36	50,85
ittsford				11,347.99	11,347
ttsford	Logans Sunoco				
ttsford ittsford	Pittsford Mills Apts			31,921.97	31,92
ittsford					31,92 ² 8,408

e Location	PCF Site Name	Admin	PCF - 3rd Party	Remediation UST Loans	Total
Plainfield	Nelson Residence			0.00	0 140
Plainfield	Plainfield Auto			3,149.52	3,149
Plainfield	PCF1926			3,538.00	3,538
Plymouth	Plymouth General Store			12,922.33	12,922
Pomfret	Clark Estate			52,893.04	52,893
Pomfret	N. Pomfret Store			0.00	0
Pomfret	Teago General Store			9,084.46	9,084
Poultney	Bixbys			11,152.10	11,152
Poultney	Healds Garage			17,758.30	17,758
Poultney	Main St Stewarts Shop			42,431.57	42,431
Poultney	Poultney Auto Supply			2,544.60	2,544
Poultney	Poultney BP/Exxon			11,191.79	11,191
Poultney	Scribner Farm			17,051.05	17,051
Poultney	Poultney Waterline Project		5,907.60		5,907
Pownal	348 Center Street		10,760.37		10,760
Pownal	Quality Motors			2,112.72	2,112
Pownal	Village Market		12,144.03	825,681.80	837,825
Proctor	Lertonas Toyota			113,998.48	113,998
Proctor	OMYA Parcel 5B			11,998.50	11,998
Proctor	Proctor High School			0.00	0
utney	Bass Residence		27,202.50	5,852.60	33,055
Putney	Main Street Service Center			26,112.35	26,112
Putney	Mountain Pauls General Store		68,317.02	325,499.74	393,816
utney	Rods Mobil			5,703.95	5,703
utney	Simmonds Residence			8,918.98	8,918
utney	Swirl			2,339.10	2,339
utney	Wilson Wetland			8,104.41	8,104
andolph	Cumberland Farms # 4003			14,718.61	14,718
andolph	Engle Residence			941.00	941
andolph	Ferriter Oil Bulk Storage Facility			16,876.87	16,876
andolph	Lyons Farm			12,814.04	12,814
Randolph	Marshall Arbo Property			3.385.41	3,385
andolph	New England Land Company			45,298.81	45,298
andolph	Rinkers Mobil			1,161.67	1,161
•	Roadside			6.754.65	6,754
landolph landolph	South End Auto		24,445.92	748.95	25,194
•			24,445.92		
Randolph	Stagecoach Facility Washburn Laundromat			50,550.04	50,550
Randolph				10,261.97	10,261
Randolph	Wesco			48,567.94	48,567
Reading	Ellis Residence			5,029.64	5,029
Reading	Hammondville Store		00 040 00	13,733.26	13,733
Reading	Town of Reading		23,619.33	46,714.84	70,334
Readsboro	Readsboro Garage			145.39	145
Richford	B & D Beverage			1,248.70	1,248
Richford	B & D Service Station		549.12	10,635.65	11,184
Richford	Passman Residence			0.00	(
Richford	Richford Quick Stop		97,095.37	493,026.19	590,12
Richford	Richford Shortstop			66,525.18	66,52
lichford	Sweat Commings			23,032.05	23,032
Richmond	Herttua Residence			34,007.57	34,00
lichmond	Lucky Spot			68,756.65	68,756
lichmond	Mayville Residence			10,033.43	10,033
lichmond	Richmond Mobil			11,758.84	11,758
ichmond	Richmond Town Garage			13,659.38	13,659
ichmond	Richmond Truck & Auto			5,918.79	5,918
chmond	Richmond Wastewater Treatment Plant			60,932.72	60,93
ipton	Silver Towers Camp			33,029.52	33,029
ochester	Parrish's Mobil			9,239.22	9,23
ockingham	Chittenden Bank			2,058.00	2,058
ockingham	D & R General Store			242,645.39	242,64
lockingham	Fleming Texaco			273.67	273
ockingham	Former Food & Fuel			26,468.42	26,468
lockingham	King Residence		36,830.16	471,711.21	508,54
lockingham	Laware Sunoco		30,000.10	130,399.62	130,399
lockingham	Village Mobil			105,052.27	105,05
ockingham	White Mountain Paper		1,650.00	50,313.00	51,96
oxbury	Roxbury country Store		1,000.00	2,970.68	2,970
oxbury	Roxbury Union Congregational Church			6,384.49	6,384
ovalton	,				33,00
•	Deerfield Property			33,007.54	
oyalton	M&N Mini Mart			43,329.33	43,329
oyalton	Nelson Lyford Property			1,776.00	1,776
oyalton	Royal Texaco			21,910.88	21,910
loyalton	Sander Property			9,730.14	9,730
tutland City	377 West Street			26,319.68	26,31
Rutland City	Argent Limited		554.90	142,618.45	143,173
utland City	Army Maintenance Facility			10,779.95	10,779
tutland City	Bob's Texaco			1,251.65	1,25
Rutland City	Bruno's Auto Repair		45,573.08		45,573
Rutland City	Chuck's Convenience Store			46,957.99	46,957
atiana City					
Rutland City	Citizens Bank			3,150.88	3,150

Site Location	PCF Site Name	Admin	PCF - 3rd Party	Remediation UST Loar	ıs Total
Rutland City	Cragins Auto			20,600.26	20,600.26
Rutland City	Crossman Residence			14,342.15	14,342.15
Rutland City	Downtown Buildings			7,170.10	7,170.10
Rutland City	Duffy Coal			2,589.80	2,589.80
Rutland City	Former Patch's Petroleum Bulk Storage		1,069.84	70,251.69	71,321.53
Rutland City	foster & Wellness Property			18,226.46	18,226.46
Rutland City	Foster Property			47,873.07	47,873.07
Rutland City	Foto-Hut Property			80,098.18	80,098.18
Rutland City	Grove St Steards Ice Cream			73,779.83	73,779.83
Rutland City	HA Eddy Oil			29,299.51	29,299.51
Rutland City	H-our Mart			35,355.09	35,355.09
Rutland City	Jiffy Mart			205,259.76	205,259.76
Rutland City	JP Noonan		5,065.36	'	480,728.03
Rutland City	Marble Valley Regional Transit District			7,535.79	7,535.79
Rutland City	McGinnis Property			147,326.31	147,326.31
Rutland City	Melanson Companty			11,089.04	11,089.04
Rutland City	Merchants Row			4,228.86	4,228.86
Rutland City	Midway Oil			536,696.23	536,696.23
Rutland City	Mintzer Bros			47,679.04	47,679.04
Rutland City	N. E. School			2,032.62	2,032.62
Rutland City	Professional Park Condo Association			64,828.78	64,828.78
Rutland City Rutland City	Ramada Inn Raymond Residence			0.00 3,059.83	0.00 3,059.83
Rutland City	Russell Corp			2,896.70	2,896.70
Rutland City	Rutland Fuel Company			66,166.87	66,166.87
Rutland City	Rutland Gulf			13,007.07	13,007.07
Rutland City	Rutland House			756.46	756.46
Rutland City	Rutland Masonic Temple			0.00	0.00
Rutland City	Rutland Mobil			111,402.49	111,402.49
Rutland City	Rutland Short Stop			56,281.23	56,281.23
Rutland City	Rutland Sunoco			29.499.02	29,499.02
Rutland City	Smith Buick/GMC Truck			7,423.13	7,423.13
Rutland City	Speedi Lube			19,901.88	19,901.88
Rutland City	Steve Declue Property			11,315.71	11,315.71
Rutland City	Stewarts Food Mart		332,734.49	148,378.93	481,113.42
Rutland City	Strongs Ave Stearts Ice Cream			113,102.86	113,102.86
Rutland City	Suburban VT			16,386.78	16,386.78
Rutland City	SV Allen Post Street Bulk Facility			44,265.13	44,265.13
Rutland City	Tomasi Residence			14,810.08	14,810.08
Rutland City	Trolley Barn Square			33,566.64	33,566.64
Rutland City	VT Achievement Center			2,169.10	2,169.10
Rutland City	West Street Mobil			263,312.52	263,312.52
Rutland City	Rutland Country Store			3,198.64	3,198.64
Rutland Town	Consolidated Freight			22,617.93	22,617.93
Rutland Town	Flory Plaza			3,054.94	3,054.94
Rutland Town	Fuel Stop			579,573.59	579,573.59
Rutland Town Rutland Town	Granite Group Property Kelly Residence			4,633.56 29,153.28	4,633.56 29,153.28
Rutland Town	Mall Mobil			20,318.59	20,318.59
Rutland Town	Rosen & Berger Salvage		1,343.81	20,010.00	1,343.81
Ryegate	Ryegate Association		1,040.01	2,500.00	2,500.00
Shaftsbury	Laplaca Property			22,875.23	22,875.23
Sharon	Former Prouty & Miller Lumber Yard			4,682.97	4,682.97
Shelburne	216 Webster Rd			438,244.62	438,244.62
Shelburne	Abel-Palmer Residence			6,522.74	6,522.74
Shelburne	Fisher Trucking			13,990.65	13,990.65
Shelburne	Foley Residence			1,583.50	1,583.50
Shelburne	Green Mountain Kenworth			2,061.81	2,061.81
Shelburne	Kwiniaska Golf Club			1,367.55	1,367.55
Shelburne	Latelle Residence			6,278.92	6,278.92
Shelburne	Leibowitz Property			9,121.30	9,121.30
Shelburne	O'Brien Farm			8,827.78	8,827.78
Shelburne	Rays Citgo			21,299.44	21,299.44
Shelburne	Rich Residence			2,366.50	2,366.50
Shelburne	Shelburne Corp			104,251.10	104,251.10
Shelburne	Shelburne Inn			23,761.95	23,761.95
Shelburne Shelburne	Sledrunner Properties LLC		20.252.50	6,082.04	6,082.04
Sheldon	Spillanes Service Center Bourbreau Brothers		20,352.50		483,567.68
Sheldon	Lee Residence			15,228.10	15,228.10
Sheldon	Pauline's Quick Stop			5,809.05 35,863.16	5,809.05 35,863.16
Sheldon	Sheldon Mini Mart		15,207.11	22,393.82	35,863.16
Shoreham	819 Union Village Road		10,207.11	3,772.06	3,772.06
Shoreham	Audette Farm			22,362.30	22,362.30
Shoreham	Former Herb's Corner Store			38,195.09	38,195.09
Shoreham	Johannessen Residence			696.25	696.25
Shoreham	Shoreham Service Center			8,394.89	8,394.89
Shoreham	Shoreham Telephone Company			76,702.84	76,702.84
Shoreham	Valley Garage			135,853.86	135,853.86
Shrewsbury	JC Stewart & Son			6,522.84	6,522.84
Shrewsbury	Shrewsbury Mountain School			1,334.42	1,334.42
				.,===	.,007.42

	F Site Name	Admin	PCF - 3rd Party	Remediation UST Loans	Total
South Burlington Air				206,669.74	206,669
-	en Brook Group Home			14,230.30	14,230
South Burlington Bai				24,608.11	24,608
South Burlington Bo				6,440.54	6,440 26,668
South Burlington D.E	amplain Valley Sunoco			26,668.87 9,977.82	9,977
South Burlington Da			11,083.44	401,829.30	412,912
South Burlington Do			11,000.11	22,688.94	22,688
South Burlington Du				37,918.56	37,918
South Burlington Fai				15,582.27	15,582
South Burlington Fas				112,054.73	112,054
South Burlington For	rmer Alco Equipment Building			1,697.35	1,697
South Burlington For				15,831.02	15,831
	rmer Perrys Fish Market			17,474.83	17,474
South Burlington Gra				58,955.28	58,955
outh Burlington Ha				4,666.59	4,666
	indel & Noyes Office			2,301.83	2,301
outh Burlington He				34,864.87	34,864
outh Burlington He				98,963.75	98,963
-	echner/Shelburne Road Gulf			105,794.34	105,794
outh Burlington Inte outh Burlington Kai				38,973.66 68,442.12	38,973 68,442
outh Burlington Kai				6,385.05	6,385
outh Burlington Ke				20,752.82	20,752
outh Burlington La				8,676.10	8,676
outh Burlington Lib				30,000.00	30,000
outh Burlington Mo				67,528.16	67,528
	untain View Mitsubishi			26,079.89	26,079
outh Burlington Mu				123,962.46	123,962
outh Burlington No	•			8,429.92	8,429
outh Burlington Pa	cific Gas		8,796.32	79,097.80	87,894
outh Burlington Pe	psi			47,966.88	47,966
outh Burlington Po	merleau Real Estate			16,003.04	16,003
outh Burlington Ro	chleau Property		278.00	0.00	278
	Burlington High School			3,110.07	3,110
	Burlington Police Dept			26,843.03	26,843
	Burlington Street Dept			25,532.55	25,532
outh Burlington Sh				11,991.84	11,99
outh Burlington Sh				36,593.38	36,593
outh Burlington Sh			0.40.00	612,964.02	612,964
	elburne Road Texaco		340.00	43,519.99	43,859
	elburne Road Variety erwin Williams Plaza		9.85	335,455.37	335,455
	non's Shelburne Road Fulf		9.00	31,751.88	31,75
outh Burlington Ski				1,950.15	1,950
outh Burlington Sta				10,150.61	10,150
outh Burlington Un				500.43	500
outh Burlington U-S				10,410.40	10,410
outh Burlington UV	M Entomology Lab			3,712.77	3,712
outh Burlington Wh	nitmore Property			5,129.28	5,129
outh Burlington Wi	lliston Rd Mobil			271,738.41	271,738
outh Burlington Wi	lliston Road Mobil			54,342.08	54,342
	rlington International Airport			4,092.50	4,092
	rnerstone Market			50,165.88	50,16
	eler Bay Variety			8,332.21	8,332
	dway Oil		178.50		255,59
	uth Hero Grocery			37,185.47	37,18
	der Farm			9,089.70	9,08
•	bs Sunoco			46,233.69	46,23
•	sley Residence niel Lewis Residence			764.50 18,138.03	76- 18,13
	niei Lewis Residence fresne-Henry			18,138.03 4,044.08	18,13 4,04
	s Club			1,216.70	1,21
	od Stop		2,773.57		68,69
	Go Gas		2,110.31	642,310.40	642,31
	ampy's Travel Center			97,521.77	97,52
	rmer Residence			9,949.72	9,94
	rtness Ave Bulk Plant			157,135.88	157,13
	sinski Estate			5,560.08	5,56
-	y Mart Citgo			76,063.01	76,063
	e's Disc. Beverage			2,392.30	2,392
	nes & Lamson			51,702.85	51,702
	ngas Residence			19,546.28	19,546
oringfield Lov	vejoy Tool Co			4,906.72	4,900
	dway Mobil		163.50	116,509.06	116,672
	lway Petroleum Products		2,773.57		2,773
pringfield Mic pringfield Mic				0.00	(
pringfield Mid pringfield Mid pringfield Mit	roff Residence				
pringfield Mic pringfield Mic pringfield Mit pringfield Riv	erside Middle School			2,372.18	
pringfield Mic pringfield Mic pringfield Mit pringfield Riv pringfield Spi	rerside Middle School ringfield Child Care Ctr			2,372.18 4,292.95	4,292
pringfield Mic pringfield Mic pringfield Mit pringfield Riv pringfield Spi pringfield Spi	erside Middle School				2,372 4,292 7,521 47,269

te Location	PCF Site Name	Admin	PCF - 3rd Party R	Remediation UST Loans	Total
Springfield	Springfield Rail. Term.			4,234.35	4,234
Springfield	Springfield Recycling Center			45,820.80	45,820
Springfield	Springfield Redemption Center		31,403.54	18,727.51	50,13
Springfield	Thompson Residence			280.00	280
Springfield	Windy Hill Acres			996.42	996
St. Albans City	Americanadian Property			8,734.24	8,734
St. Albans City	Carlson Residence			4,541.01	4,54
t. Albans City	Clarence Brown			337,033.91	337,033
t. Albans City	Clarence Brown Aldis Street Bulk Plant			12,185.59	12,185
t. Albans City	Courthouse			130.00	130
t. Albans City	DPW Garage			57,297.95	57,297
t. Albans City	Grand Union Shopping Plaza			3,010.26	3,010
t. Albans City	Handy Dodge Toyota			64,804.31	64,804
t. Albans City	Hood Dairy			1,809.58	1,809
t. Albans City	Jim Smith Sr. Residence			2,251.01	2,25
t. Albans City	Joe Miller Gulf			72,285.28	72,285
t. Albans City	L & L Service Center			208,533.24	208,533
t. Albans City	Lake Street Texaco			38,920.12	38,920
t. Albans City	Leblancs Citgo			199,123.95	199,123
-	Lester's Service Center			78,059.64	
t. Albans City				· ·	78,059
t. Albans City	Mac's Quick Stop			33,827.73	33,827
. Albans City	N. Main Exxon			13,226.05	13,226
t. Albans City	Pizzagalli (former CVPS)			8,418.48	8,418
. Albans City	S. Main Street Grocery			111,011.56	111,01
. Albans City	SB Collins Bulk Facility			83,200.03	83,20
. Albans City	St Albans Co-Op Creamery			113,535.06	113,53
. Albans City	St Albans Co-Op Creamery # 4			9,619.00	9,61
. Albans City	St Albans Exxon			72,477.22	72,47
. Albans City	Superior Muffler/Mobil			47,243.61	47,24
. Albans Town	AmCare Ambulance			6,540.57	6,54
. Albans Town				1,084.89	1,08
	Maquam Shore Market			485,140.83	485,14
t. Albans Town				28,272.61	28,272
t. Albans Town			438.17	196,692.64	197,13
	RL Vallee Bulk Plant		400.17	12,163.50	
	St Albans Colonial Mart				12,16
				19,718.32	19,718
	State Police Barracks		47.050.00	23,981.20	23,98
t. Albans Town			17,652.20	510,285.42	527,93
	Wagon Wheel Truck Plaza			27,737.16	27,73
. Johnsbury	Brigg's Residence			5,709.90	5,70
t. Johnsbury	Brown Electric Bldg			11,632.25	11,63
t. Johnsbury	Cumberland Farms # 4012			22,566.07	22,56
t. Johnsbury	Discount Motors			11,568.46	11,568
t. Johnsbury	E.H.V. Weidman			52,390.63	52,390
t. Johnsbury	Former Portland Street Mini Mart			557,472.07	557,472
t. Johnsbury	Former Sears Building			15,010.35	15,010
t. Johnsbury	Former South Main Accessories			2,834.00	2,834
. Johnsbury	Former Subaru			10,315.33	10,31
t. Johnsbury	Former Vinton Motors			16,072.68	16,07
. Johnsbury	Gold Crown Lanes			4,161.72	4,16
. Johnsbury	Gossco			87,279.14	87,27
t. Johnsbury	Green Mountain Electric Supply			23,728.65	23,72
. Johnsbury	KFC			9,885.87	9,88
. Johnsbury	Laperle Property			3,907.53	3,90
•					
. Johnsbury	Lewis Oil Company			140,149.93	140,14
. Johnsbury	Menut & Parks			14,553.28	14,55
. Johnsbury	Northeast Collision Center		070.07	28,179.30	28,179
. Johnsbury	Northern Petroleum		270.36	152,098.10	152,36
. Johnsbury	Northern Petroleum Bul Facility			152,412.05	152,41
. Johnsbury	Palmers Dry Cleaners			2,570.22	2,57
. Johnsbury	Portland Street School			5,950.04	5,95
. Johnsbury	Portland Street Valero			416,001.87	416,00
. Johnsbury	Railroad St Texaco			3,971.22	3,97
. Johnsbury	Rent Way			3,263.55	3,26
. Johnsbury	Riverstreet Homes			7,030.50	7,03
. Johnsbury	Rods Mobil		1,752.18	398,656.25	400,40
. Johnsbury	St J Go-Go Mini Mart		,	2,760.03	2,76
. Johnsbury	St Johnsbury House			7,600.86	7,60
. Johnsbury	St Johnsbury Irving - Western Ave			10,426.33	10,42
. Johnsbury	VT NE Regional Library			1,960.14	1,96
. Johnsbury	Windshield World			73,459.40	73,45
-	Yankee Traveler Motel				
. Johnsbury			0.704.05	7,989.92	7,98
t. Johnsbury	Yerkes Property		8,721.05	15,078.20	23,79
arksboro	Chamberlain Property			5,916.44	5,91
tarksboro	Keith Smeil Residence			25,489.25	25,48
arksboro	Michaud Residence			2,086.99	2,08
tarksboro	Pecor Residence			3,687.50	3,68
tarksboro	Rheaume Residence			15,285.98	15,28
	Starksboro Country Store			6,835.71	6,835
tarksboro					
tarksboro towe	Auchincloss Residence			4,786.59	4,786

Location	PCF Site Name	Admin	PCF - 3rd Party	Remediation UST Loans	Total
towe	Coughlan Residence			5,397.79	5,397
owe	Crawford Residence		4 057 70	2,001.07	2,001
owe	Dave's Mobil		1,857.76	•	18,582
owe	Dowling Residence		684.90	•	2,663
owe	Fosters Place			5,822.27	5,822
owe	Foster's Place			8,210.90	8,210
towe	Garret Residence			956.35	956
owe	Griffiths Residence		4 000 00	540.72	540
owe	Moran Residence		1,200.28		1,200
owe	Mt Mansfield Garage		208,444.29		800,101
towe	Nelson Residence			1,277.43	1,277
towe	Notchbrook Condos			28,443.66	28,443
towe	Partridge Residence			0.00	0
towe	Patridge Residence			453.25	453
towe	Peterson Brook Farm			10,528.86	10,528
towe	Rivera Residence			2,049.37	2,049
towe	Stowe Auto		1,857.77	•	405,973
owe	Stowe Car Wash		1,495.20	268,765.84	270,261
towe	Stowe Hardware			5,341.49	5,341
towe	Stowe Mountain Resort			3,944.20	3,944
owe	Sungardens			9,034.01	9,034
towe	Sunny Spruce Tank			7,326.18	7,326
owe	Sweet & Burt Bulk Facility			11,190.42	11,190
owe	Town of Stowe Electric Garage			15,753.67	15,753
owe	Wehe Residence			10,208.92	10,208
owe	WVNY-TV			6,707.91	6,707
rafford	Coburn's Store			474,792.38	474,792
rafford	Strafford Town Garage		5,039.15		19,378
ratton	Stratton Mtn Maint.		0,000.10	49,988.31	49,988
ratton	Stratton Mtn Sun Bowl			3,500.41	3,500
ratton	Stratton Town Garage			166.14	166
utton	King George Ranch			70,800.71	70,800
wanton	12 Lake Street			•	
				0.00	40.040
vanton	AG Anderson			10,616.07	10,616
vanton	AR Sandri			35,581.22	35,581
wanton	Brook's Feeds			2,985.03	2,985
vanton	Cota's Sunoco			24,620.37	24,620
wanton	Dave's Quik Stop			60,298.25	60,298
wanton	Dulude Property			6,076.68	6,076
wanton	EJ Barrette Ford			60,178.31	60,178
wanton	Former Swanton Car Wash			23,935.83	23,935
wanton	Grand Avenue Enterprises			26,486.76	26,486
wanton	Massey's SB Collins			199,920.01	199,920
wanton	North Country Cycle			6,382.26	6,382
wanton	Rillo Residence		8,259.93	23,170.04	31,429
wanton	Swanton Bait & Tacle			175,173.23	175,173
wanton	Swanton Gulf			9,894.25	9,894
wanton	Swanton Mobil/Bovat Texaco			64,750.99	64,750
vanton	VT Precision Tools			5,819.91	5,819
wanton	Web's Getty		4,579.70	•	388,126
netford	Foam Tech		.,	2,725.94	2,725
etford	Former Bakers Store			60,709.32	60,709
etford	Thetford Elementary School			4,677.73	4,677
netford	Thetford Clementary School Thetford Village Store			725.95	725
psham	Limlaw Pulpwood			9,866.77	9,866
•				. '	
psham psham	Topsham Telephone Co W. Topsham Country Store			27,093.49 3,401.42	27,093
					3,401
psham	Waits River General Store		24 000 44	2,807.67	2,807
wnshend	Bristol Residence		31,030.14		40,366
wnshend	Victoria Residence			5,862.06	5,862
oy	Barnett's Oil Bulk Facility			3,946.49	3,946
oy	Charlotte Cote Property			958.80	958
oy	Crane Residence			550.24	550
oy	Four Corners Mini Mart			36,424.90	36,424
oy	Hamelin Property			60,856.78	60,856
oy	LaLibery's Trucking			3,616.88	3,616
oy	North Troy Getty			211,576.69	211,576
oy	Yeskoo Residence			1,214.70	1,214
nderhill	Village Service & Auto			7,739.40	7,739
	Wells Country Store		4,501.09	236,032.78	240,533
nderhill	Addison County Chiropractic		,	34,193.72	34,193
	Bub's Barn			72,110.60	72,110
ergennes			2,101.49		27,563
ergennes ergennes			_,	11,079.93	11,079
ergennes ergennes ergennes	CJ's Citgo				
ergennes ergennes ergennes ergennes	CJ's Citgo Former Hannahs Market		14 062 92		
ergennes ergennes ergennes ergennes ergennes	CJ's Citgo Former Hannahs Market Riverside Apartments		14,062.92	368,340.72	382,403
ergennes ergennes ergennes ergennes ergennes ergennes	CJ's Citgo Former Hannahs Market Riverside Apartments Vergennes Waste Water Treatment Plant			368,340.72 4,184.54	382,403 4,184
ergennes ergennes ergennes ergennes ergennes ergennes	CJ's Citgo Former Hannahs Market Riverside Apartments Vergennes Waste Water Treatment Plant Former Edsons Gulf		14,062.92 2,050.80	368,340.72 4,184.54 268,912.75	382,403 4,184 270,963
ergennes ergennes ergennes ergennes ergennes ergennes ernon	CJ's Citgo Former Hannahs Market Riverside Apartments Vergennes Waste Water Treatment Plant Former Edsons Gulf Vt Yankee Nuclear Power Station		2,050.80	368,340.72 4,184.54 268,912.75 6,535.00	382,403 4,184 270,963 6,535
nderhill ergennes ergennes ergennes ergennes ergennes ergennes ergennes ergennes ernon ernon ernon	CJ's Citgo Former Hannahs Market Riverside Apartments Vergennes Waste Water Treatment Plant Former Edsons Gulf			368,340.72 4,184.54 268,912.75 6,535.00	382,403 4,184 270,963

e Location	PCF Site Name	Admin	PCF - 3	rd Party	Remediation	UST Loans	Total
Vaitsfield	Mehuron Drive		0.45	3,779.06	8,993.50		12,77
aitsfield	Village Grocery		-9.45	122,306.51	832,228.84		954,52
itsfield	Wait Farm Inn				22,415.78		22,41
aitsfield	Waitsfield Gulf			655.92	,		29,95
aitsfield	Waitsfield Town Office/Joslin Library				2,754.84		2,75
aitsfield	Irasville Country Store				5,596.21		5,59
alden	Town of Walden				350.00		35
alden	Walden General Store			229.00	3,521.73		3,75
alden	Hooker Residence				14,710.74		14,71
allingford	Mac's Market				9,214.54		9,21
allingford	Wallingford Sawmill				4,780.00		4,78
/ardsoro	Arms & Wardsboro Stores				127,534.13		127,53
arren	Cohen Residence			70.55	7,984.15		8,05
arren	Mac's Auto				6,572.61		6,57
arren	Sugarbush South				267,609.92		267,60
ashington	Lyles Superette			26,476.62	97,797.32		124,27
aterbury	Bourne's Energy Waterbury Bulk Plant				14,510.64		14,51
aterbury	Caforia Market				45,107.31		45,10
aterbury	East Wind Supply Well				7,607.51		7,60
aterbury	Flanders Residence				4,070.30	1	4,07
aterbury	Fuller Property				15,867.52		15,86
aterbury	Northfield Savings Bank			2,172.50	24,221.57		26,39
aterbury	Park Street Well			,	48,517.11		48,51
aterbury	Snow Valley Sunoco				60,882.24		60,88
aterbury	Upper Valley Produce				3,828.08		3,82
aterbury	Waterbury Village Gar.			6,740.00	374,538.57		381,27
aterford	Calco Inc			5,. 10.00	2,092.26		2,09
aterford	Classen's Crane Service			1,617.84	72,742.81		74,36
aterford	Garry Residence			1,017.04	3,820.85		3,82
aterville	Former Gas Station				43,962.88		43,96
aterville	Waterville Fire Dept			90,535.96	370,957.11		461,49
aterville	•			90,555.90			
	Waterville Garage				55.38		5
aterville	Waterville Wells				240.00		24
eathersfield	Ascutney Citgo				385,255.02		385,25
eathersfield	Ascutney Sunoco				98,559.32		98,55
eathersfield	Exit 8 Mobil				32,716.93		32,71
eathersfield	Hodgeson Brothers			133.20	866.88		1,00
eathersfield	Perkinsville Church				4,176.75		4,17
eathersfield	Weathersfield Town Garage			9,128.86	148,167.50		157,29
ells	Rosen Property				4,008.65		4,00
est Fairlee	Roadside				609.00		60
est Rutland	Ed Mcgann's Mobil				146,775.09		146,77
est Rutland	Patch's Petroleum				24,912.65		24,91
est Rutland	Sports West				200,330.19	1	200,33
est Rutland	Springer Residence				25,000.00	1	25,00
est Windsor	Brown Farm			39.55			3
est Windsor	Koerner Residence			4,835.60	0.00	1	4,83
est Windsor	Mt. Ascutney Maintenance Garage/Ski Area				2,824.56		2,82
est Windsor	Ascutney Base Lodge				1,291.86		1,29
estfield	Meunier's/Westfield Garage				42,025.97		42,02
estford	Bartlau Residence				6,693.72		6,69
estford	LaFountain Residence			1.278.76	-,		1,27
estford	Westford Market			202.29			20
estminster	Church Ave & Gage St			202.20	30,624.25		30,62
estminster	Westminster				6,229.20		6,22
	Millbrook Store				6,164.91		6,16
estmore eston	Decell Residence			0.00	7,216.18		7,21
eston	James Farrar Residence			0.00	1,875.00		1,87
eston	Travis Residence				7,502.35		7,50
					,		
eston	Via Residence				3,441.51		3,44
eston	Weston Marketplace				99,196.41		99,19
eybridge	Gribb Residence				72,736.44		72,73
heelock	Wheelock Village Store				567,011.98		567,01
hiting	75 & 79 S. Main Street				83,222.51		83,22
hiting	Whiting Country Store				59,910.79		59,91
hiting	Why-Not-Farm				15,171.77		15,17
hitingham	Bartletts Construction				6,214.05		6,21
hitingham	Village Sunoco				5,526.14		5,52
hitingham	Whitingham Country Store			7,790.00	15,162.94		22,95
illiamstown	Pump & Pantry				16,010.85		16,01
illiamstown	Unifirst				344.60		34
illiamstown	Vtrans Williamstown				2,487.15		2,48
illiston	Alden Bryan Residence				2,278.00		2,27
illiston	Bouffard Residence				3,320.86		3,32
illiston	Clarks Williston Sunoco				10,735.09		10,73
illiston	Commerce Street Plume				23.68		10,73
illiston	Former Dave's Automotive				4,723.48		4,72
illiston	Imported Car Center				35,658.31		35,65
illiston	Kelly Elinger Property				11,104.51		11,10
*******					44,024.95		44,02
'illiston 'illiston	Korner Kwik Stop Labounty Residence				3,583.81		3,58

Attachment 2 Expenditures by Site - All Years Through June 2018 Motor Fuel

Windsor	18 Central St		5,803.08	65,395.83		71,198.91
Wilmington Wilmington Wilmington	Walowit Residence Wilmington Mobil Wilmington Sunoco			4,854.14 2,890.73 172,720.80		4,854.14 2,890.73 172,720.80
Windhall	McGinley Property			6,380.31		6,380.31
Windsor Windsor	18 Central St 65 State St		5,803.08 13,225.99	65,395.83 981.75		71,198.91 14,207.74
Windsor	Armory Square Apartments		10,220.00	11,209.52		11,209.52
Windsor	Beatrice Gibbs Residence			5,075.00		5,075.00
Windsor	Brown's Sales & Service			228,616.44		228,616.44
Windsor	Brownsville Gen'l Store			13,571.90		13,571.90
Windsor	Cumberland Farms # 4005			6,315.02		6,315.02
Windsor	Former Quick Stop			8,292.86		8,292.86
Windsor Windsor	Former State Prison/Windsor School Kathy Goodrow Residence			358.94 3,221.23		358.9 ² 3,221.23
Windsor	Largay Residence			2,713.87		2,713.87
Windsor	Mascoma Savings Bank			544.17		544.17
Windsor	Parcel 130015			28,238.28		28,238.28
Windsor	Windsor Bike Shop			9,074.30		9,074.30
Windsor	Windsor Texaco			5,960.83		5,960.83
Winhall	Grampys Corner Store			279,496.55		279,496.55
Winhall	Kitchin Residence			2,567.63		2,567.63
Winhall Winhall	Stones Lodge Stratton Mountain Golf Maintenance			2,748.36		2,748.36
Winooski	Dufresne Service Center		24.55	10,622.51 48,623.58		10,622.51 48,648.13
Winooski	Former Grand Union Plaza		24.55	55,983.09		55,983.09
Winooski	Former K&L Quick Stop			85,487.68		85,487.68
Winooski	Former Sniders Auto Center			8,916.52		8,916.52
Winooski	Go Go Gas			304,138.30		304,138.30
Winooski	Kwon Residence			16,572.80		16,572.80
Winooski	Simon's Winooski			63,605.83		63,605.83
Winooski	St. Francis Church			8,711.66		8,711.66
Winooski Winooski	Wiggens Concrete Winooski Auto			4,452.02 85,597.01		4,452.02 85,597.01
Winooski	Winooski Exxon			650,155.84		650,155.84
Wolcott	Wolcott Store		52,350.22	181,091.44		233,441.66
Woodbury	Payette Residence		,,,,,	7,363.25		7,363.25
Woodbury	Shatney's Garage			10,387.53		10,387.53
Woodbury	Woodbury Country Store			35,691.69		35,691.69
Woodford	Avalon Motel			12,596.00		12,596.00
Woodford	O'Neil Property			280.00		280.00
Woodstock Woodstock	A & B Motors Archer House			107,162.86 5,937.60		107,162.86 5,937.60
Woodstock	Blake Hill Condos			36,662.14		36,662.14
Woodstock	Caselli Property			2,266.80		2,266.80
Woodstock	Cumberland Farms # 4008		195.24	50,440.53		50,635.77
Woodstock	Ely Residence			6,079.91		6,079.91
Woodstock	FA Richmond Ford			22,830.35		22,830.35
Woodstock	Former A & B Motors			7,847.15		7,847.15
Woodstock	Grew Residence			5,575.60		5,575.60
Woodstock	Hathorn Hill Condo Unit 1 & 2		420.00	23,470.12		23,470.12
Woodstock Woodstock	Johnson & Dix Richmond Gulf		130.00	29,483.83 99,263.07		29,613.83 99,263.07
Woodstock	S. Woodstock Country Store			1,490.16		1,490.16
Woodstock	Thompsons Garage		1,151.47	308,355.84		309,507.31
Woodstock	Willis Property		.,	2,786.68		2,786.68
Woodstock	Woodstock Elementary School			356,793.50		356,793.50
Woodstock	Woodstock Library			11,252.47		11,252.47
Woodstock	Woodstock Town Garage			7,897.90		7,897.90
Worcester	LBJ's Market			4,670.25		4,670.25
Worcester	Morse Residence	0.000.400.00	16.60	24,268.27	450 004 70	24,284.87
Statewide	Admin	6,620,182.28		110,181.47	158,604.78	6,888,968.53
Statewide Statewide	Loan Program Sec. 1926 Sites			14,631.06	11,417,349.14	11,417,349.14 14,631.06
Statewide	WLORLEAN		2,041.89	14,031.00		2,041.89
Julionius			2,071.03	457 400 00		
Statewide	PCF1926			157,428.60		157,428.60

Site Location	PCF Site Name	Admin	PCF - 3rd Party		UST Loans	Total
Addison	Addison Four Corners Store			2,515.00		2,515.
Alburgh	Former Kestlers Market			3,448.45		3,448.
Alburgh	Medor Bulk Plant			6,549.64		6,549.
Alburgh	Robinson's Quick Stop			255.00		255.
Andover	B & B Auto			1,951.30		1,951.
Bakersfield	Paul's			3,030.70		3,030.
Barnard	Barnard General Store			6,247.37		6,247.
Barnet	Passumpsic Village Store			2,505.19		2,505.
Barnet	W. Barnet General Store			7,345.26		7,345.
Barre City	Atlantic			2,876.58		2,876.
Barre City Barre City	McGoff's Sunoco North End Deli			3,227.62		3,227. 2,830.
-				2,830.00		
Barre City Barre City	Barre Jiffy Mart Stone's Service Center			2,466.66 5,492.97		2,466 5,492
Barre Town	Reynolds & Son Property		173.23	4,601.47		4,774
Barton	Barton Motors		175.25	3,733.94		3,733
Barton	Butlers Bus Service			8,122.70		8,122
Barton	Maple Lane Nursing & Retirement Home		1,337.41	0,122.70		1,337
Belvidere	Tallsman Store		1,337.41	3,473.35		3,473
Bennington	215 Benmont Ave			957.62		957
Bennington	Bennington Fish Culture Station			1,826.79		1,826
Bennington	Fleming Texaco			2,242.00		2,242
Bennington	Former Daniel Fager's Facility			758.50		758
Bennington	Morse Block			1,424.28		1,424
Bennington	Sage City Syndicate			1,824.20		1,824
Bennington	Westside Citgo			2,238.08		2,238
Bennington	Taraden B&B			1,287.24		1,287
Berlin	Capital Chrysler			8,820.64		8,820
Berlin	Rossi Buick			2,175.72		2,175
Berlin	Simons Berlin Store			3,143.01		3,143
Berlin	Spillanes Petco			2,933.60		2,933
Bolton	Bolton Peak Maintenance			1,877.37		1,877
Bradford	Bradford Auto Body & Auction House			1,120.00		1,120
Bradford	Bradford Mini Mart			1,973.06		1,973
Bradford	Bradford Oil Storage Facility			3,877.25		3,877
Brandon	Brandon Exxon			7,079.77		7,079
Brandon	Brandon Jiffy Mart			1,297.85		1,297
Brattleboro	176 Main Street			1,258.00		1,258
Brattleboro	Brattleboro Texaco			2,263.02		2,263
Brattleboro	Fleming Oil			1,684.00		1,684
Brattleboro	High Street			1,497.00		1,497
Brattleboro	Rice Oil			3,495.15		3,495
Bridport	Boise's Citgo Mini Mart			3,995.58		3,995
Bridport	Pratt's Store			19,613.65		19,613
Burke	Burke Mountain Academy			1,932.81		1,932
Burlington	281 Pearl Street			4,566.82		4,566
Burlington	Battery Street Extention			1,847.50		1,847
Burlington	Champlain Farms 60-B6			5,052.38		5,052
Burlington	Ethan Allen Mobil			8,514.29		8,514
Burlington	Handy's Texaco			2,199.32		2,199
Burlington	Mansfield Professional Building			13,896.01		13,896
Burlington	Simon's Downtown Quick Stop			30,663.98		30,663
Burlington	Spillanes Petco			5,589.75		5,589
Burlington	Tamarack Automotive			2,178.50		2,178
Burlington	Wesco Oil			56,395.92		56,395
Burlington	Young Residence			13,755.00		13,755
Cabot	Dereks Country Store		6,276.53			6,276
Calais	Darryl Morse Farm			9,284.90		9,284
Cambridge	Cambridge Service Center			23,098.36		23,098
Castleton	Hydeville Hutchins Fuel			1,466.76		1,466
Castleton	McMahon Residence			-324.00		-324
Castleton	Castleton Tenney Brook			2,424.43		2,424
Charleston	W. Charleston Contaminated Wells			4,052.27		4,052
Charlotte	Marbles' Store			2,893.45		2,893
Chester	Soap Shed Laundromat			3,278.00		3,278
Chester	Vermont Foam			1,741.25		1,741
Chester	Former Chester Jiffy Mart			10,217.33		10,217
Chittenden	Chittenden Mills Beverage			9,503.90		9,503
Chittenden	Wooden Barrel Country Store			2,032.40		2,032
Clarendon	Judy & Jorgy's		778.91	17,700.71		18,479

Site Location	PCF Site Name	Admin	PCF - 3rd Party		UST Loans	Total
Colchester	Mary's Market			2,538.20		2,538.2
Colchester	St. Michaels College - Senior Hall			3,460.79		3,460.7
Colchester	_Village Beverage			2,683.70		2,683.7
Concord	North Concord General Store			2,911.26		2,911.2
Corinth	E. Corinth General Store			1,382.90		1,382.9
Derby	Citizens Utilities Pine Hill Warehouse			16,179.70		16,179.7
Derby	Derby Line Mainway			2,584.20		2,584.2
Derby	Fred's Plumbing & Heating - Bulk Storage			5,608.46		5,608.4
East Montpelier	Dudley's Store		15,812.70			15,812.7
Eden	Eden General Store			2,967.70		2,967.7
Enosburg	Blouin Brothers Bulk Fuel Facility			1,917.61		1,917.6
Enosburg	Desautels Trucking			1,894.02		1,894.0
Enosburg	Enosburg Mobil			3,177.33		3,177.3
Enosburg	Kevin's Korner Market			9,491.23		9,491.2
Essex	Busheys Sunoco			2,133.20		2,133.2
Essex	Ehlers Mobil		658.28	1,749.15		2,407.4
Essex	Essex Go Go			9,231.56		9,231.5
Essex	Road Res-Q			2,096.14		2,096.1
Essex	Robinson Bulk			949.30		949.3
Essex	Simon's Five Corners			420.29		420.2
Fair Haven	Sherman Allen Bulk Plant			3,047.14		3,047.1
Fairfax	Former Nan's Mobil			7,051.98		7,051.9
Fairfax	Minors Country Store			4,456.04		4,456.0
Ferrisburg	Former Little Otter General Store			1,661.38		1,661.3
Ferrisburg	Palmers Garage			1,346.55		1,346.5
Fletcher	Naylor Residence		86.93			86.9
Franklin	Dick Wright Ford			4,018.50		4,018.5
Franklin	Lake Carmi Mobil		4,076.92	,		4,076.9
Glover	Lake Parker Country Store		,-	2,641.16		2,641.1
Glover	West Glover Ambulance			2,273.50		2,273.5
Granville	Gertrude Harris Property		52.51	=,=: -:		52.5
Greensboro	Greensboro Garage			3,865.35		3,865.3
Halifax	Halifax Town Garage			1,710.29		1,710.2
Hardwick	Brochu's Citgo			2,705.85		2,705.8
Hardwick	Ed's Deli			8,939.61		8,939.6
Hardwick	Hardwick Motors			2,835.29		2,835.2
Hardwick	Hay's Texaco			4,984.30		4,984.3
Hardwick	House of Pizza			2,387.00		2,387.0
Hardwick	Jerome Property			4,749.82		4,749.8
Hartford	Crossroads Store			2,931.09		2,931.0
Hartford	Johnson & Dix			2,998.52		2,998.5
Hartford	Quechee Mobil			2,508.00		2,508.0
Hartland	Hartland Water Supplies		609.34	2,300.00		609.3
Highgate	• • • • • • • • • • • • • • • • • • • •		009.34	7,134.40		7,134.4
	_Highgate Village Mobil _Ballards Store			2,784.90		2,784.9
Hinesburg						
Hinesburg	Chittenden S. Supervisory District Hart & Mead Texaco			180.00		180.0
Hinesburg	Lantman's IGA			11,880.38		11,880.3
Hinesburg				22,581.33		22,581.3
Hubbardton	Lake Horatonia Cntry Store Beaudrys Store			2,572.45		2,572.4
Huntington	_ *			353.89 8 624 04		353.8 8 624.0
Hyde Park	Lamoille Union High School			8,624.04		8,624.0
Irasburg	Irasburg General Store		450 47	3,115.25		3,115.2
Jamaica	Rawsonville		152.47	5,412.21		5,564.6
Jericho	Desso's			1,657.35		1,657.3
Johnson	Bradleys General Store			2,276.50		2,276.5
Johnson	CH Sterns			9,481.11		9,481.1
Johnson	Former Cyprus Industrial Minerals			3,475.58		3,475.5
Killington	Harbo Mobil			7,055.58		7,055.5
Killington	Pico Administration			275.70		275.7
Killington	Summit Lodge		63,473.65			63,473.6
Killington	Water Wheel Trading			2,223.11		2,223.1
Leicester	Leicester General Store			5,480.31		5,480.3
Londonderry	Londonderry Auto			2,335.18		2,335.1
Londonderry	Londonderry Citgo		549.00	2,650.98		3,199.9
Ludlow	Willett Farm			2,225.85		2,225.8
Lyndonville	Johns Automotive			4,713.61		4,713.6
Lyndonville	Lyndon Pit Stop Valero			11,778.95		11,778.9
Lyndonville	Lyndonville Texaco		8,954.60	6,173.47		15,128.0
Manchester	Maplefields Manchester		,	4,914.40		4,914.4
Manchester	Real Sports			9,758.92		9,758.9
	Corner Brook Store/Former Starch Factory			.,		. ,

te Location	PCF Site Name	Admin	PCF - 3rd Party		UST Loans	Total
Middlebury	Court Street			31,577.50		31,577
Middlebury	Lackards/Middlebury Mobil			553.87		553.
Middlebury	Middlebury Exxon			7,394.17		7,394
Middlebury	Middlebury Mobil Palmer Spring Waterworks			3,073.53 1,858.90		3,073. 1,858.
Middlebury Middlebury	Randys Service Station			4,117.09		4,117.
Middlebury	Middlebury Natural Foods Cooperative			16,398.15		16,398
Milton	Milton General Store			2,551.10		2,551.
Milton	Rowley Fuels			3,966.17		3,966
Monkton	Monkton General Store		2,338.90	,		2,338.
Monkton	Monkton Ridge		128.74			128.
Montpelier	Capital Deli			50,132.61		50,132
Montpelier	Cumberland Farms # 4024		5,796.86	5,068.60		10,865.
Montpelier	Montpelier Public Works			3,490.46		3,490
Montpelier	Parker Quik Stop			2,412.64		2,412.
Montpelier	Perrys Service Station			623.50		623.
Montpelier	Pierce Mobil		93,643.20			93,643.
Montpelier	_ Sarducci's			2,011.70		2,011.
Moretown	Moretown General Store			2,685.50		2,685.
Moretown	Moretown Post Office			1,341.50		1,341.
Morristown Mount Tabor	_ Morristown corner Store McLellans Garage			3,048.85 4,153.19		3,048 4.153
New Haven	New Haven Mobil		14,141.92			4,153 14,141
Newbury	Jiffy Mart		14, 14 1.92	1,646.14		1,646
Newfane	Newfane Service Center		-11.68	1,040.14		-11
Newport City	Cumberland Farms # 4001		-11.00	3,185.90		3,185
Newport City	Fred's Plumbing & Heating			2,576.76		2,576
Newport City	Maplefields Newport			3,284.08		3,284
Newport City	Newport Mini Mart			2,709.36		2,709
Newport Town	Former Country Emporium			3,541.57		3,541
North Hero	Robares Harbor Store			850.45		850
North Hero	Tudhope Marine			11,305.84		11,305
Northfield	Cumberland Farms # 4002			5,042.25		5,042
Northfield	Roadside			3,692.12		3,692.
Northfield	_S. Village Mobil		728.00			728.
Norton	_Norton Gas			3,637.90		3,637
Pittsfield	Demarsts Country Store			6,763.14		6,763.
Pittsford	Kieths Country Store			7,224.11		7,224
Poultney	Bixbys			1,080.50		1,080.
Poultney	Healds Garage		E 007 60	1,929.61		1,929
Poultney Randolph	Poultney Waterline Project Ferriter Oil Bulk Storage Facility		5,907.60	1,647.33		5,907 1,647
Randolph	New England Land Company			2,941.25		2,941
Randolph	South End Auto		9,617.66			9,617.
Randolph	Wesco		3,017.00	1,804.10		1,804.
Richford	Richford Quick Stop		2,194.91	9,850.43		12,045.
Richford	Richford Shortstop		2,10	1,944.30		1,944
Richmond	Herttua Residence			2,454.13		2,454
Richmond	Lucky Spot			2,412.20		2,412.
Rockingham	King Residence		132.10			, 132.
Royalton	M&N Mini Mart			20,943.78		20,943
Rutland City	377 West Street			1,526.06		1,526
Rutland City	Bruno's Auto Repair		8,672.72			8,672
Rutland City	Comfort Inn			2,129.50		2,129
Rutland City	Foster Property			5,267.05		5,267
Rutland City	Jiffy Mart			2,352.10		2,352
Rutland City	Marble Valley Regional Transit District			2,999.32		2,999
Rutland City	Mintzer Bros			5,173.76		5,173
Rutland City	Rutland Fuel Company			8,749.59		8,749
Rutland City Rutland City	Rutland Mobil Rutland Short Stop			5,690.37		5,690
•	•			3,102.85 2,158.81		3,102 2,158
Rutland City	Rutland Sunoco					2,158 7 238
Rutland City Rutland City	Speedi Lube Strongs Ave Stearts Ice Cream			7,238.88 2,379.25		7,238 2,379
Rutland City	Trolley Barn Square			2,379.25		2,379 2,790
Rutland City	West Street Mobil			4,372.40		2,790 4,372
Rutland City	Rutland Country Store			3,198.64		4,372 3,198
Rutland Town	Fuel Stop			18,100.37		18,100
Ryegate	Ryegate Association			2,500.00		2,500
Shelburne	Fisher Trucking			1,903.10		1,903
	O'Brien Farm			1,000.10		1,500

	PCF Site Name	Admin	PCF - 3rd Party		UST Loans Tota	
	Rich Residence			2,366.50		2,366.
	Spillanes Service Center			5,018.00 2,074.98		5,018.
	Shoreham Service Center Shoreham Telephone Company			2,074.98		2,074. 2,036.
South Burlington				1,015.34		1,015.
South Burlington E	•			1,395.45		1,395.
•	Bournes Service Center			4,155.04		4,155.
_	Champlain Valley Sunoco			1,824.00		1,824.
South Burlington D				3,653.28		3,653.
South Burlington D	Dubois Property			37,918.56	3	7,918.
South Burlington F	arrell Distributing			1,320.06		1,320
South Burlington ⊦	Hertz Rent A Car			889.32		889
_	loechner/Shelburne Road Gulf			47,116.75		7,116
South Burlington I				12,500.76		2,500
South Burlington K	= =			2,252.20		2,252
South Burlington N	•			2,454.45		2,454
_	Mountain View Mitsubishi			253.78		253
South Burlington F				3,746.85		3,746
South Burlington				1,281.70		1,281
	Shelburn Road Mobil Shelburne Road Texaco			1,648.20		1,648
•	Shelburne Road Texaco			3,421.50 5,238.74		3,421 5,238
South Burlington S	,			3,061.86		3,061
South Burlington V	<u>-</u>			4,349.09		4,349
_	Williston Road Mobil			2,451.70		2,451
	Burlington International Airport			4,092.50		4,092
	Keeler Bay Variety			1,350.22		1,350
	Midway Oil			1,673.52		1,673
Springfield J	liffy Mart Citgo			2,155.18		2,155
Springfield J	lones & Lamson			36,175.09	3	6,175
St. Albans City	Clarence Brown			45,092.95	4	5,092
St. Albans City	landy Dodge Toyota			4,231.37		4,231
St. Albans City J	loe Miller Gulf			5,338.57		5,338
•	. & L Service Center			1,971.80		1,971
-	eblancs Citgo			3,034.80		3,034
-	SB Collins Bulk Facility			1,214.13		1,214
	Superior Muffler/Mobil			2,402.63		2,402
	Maquam Shore Market			5,305.00		5,305
	RL Vallee Bulk Plant			2,487.32		2,487
	State Police Barracks			1,325.80		1,325
St. Albans Town	ne Bay Store Cumberland Farms # 4012			2,222.30 787.50		2,222 787
•	Green Mountain Electric Supply			331.10		331
•	Northeast Collision Center			492.20		492
	Northern Petroleum			4,143.90		4,143
•	Railroad St Texaco			2,218.57		2,218
	Vindshield World			2,500.60		2,500
	At Mansfield Garage			2,580.00		2,580
	Stowe Car Wash			2,664.88		2,664
	Sunny Spruce Tank			1,821.00		1,821
Swanton A	AR Sandri			3,401.18		3,401
Swanton E	EJ Barrette Ford			20,731.37		0,731
	Grand Avenue Enterprises			2,899.50		2,899
	Massey's SB Collins			2,103.68		2,103
	Swanton Bait & Tacle			1,821.18		1,821
•	lamelin Property			3,643.16		3,643
	North Troy Getty			2,807.43		2,807
	Addison County Chiropractic			1,701.95		1,701
	laps Service Station			6,315.46		6,315
	/illage Grocery			6,516.50 5,506.21		6,516
	rasville Country Store			5,596.21		5,596
	.yles Superette Paforia Market			8,190.92 12,119.03		8,190 2,119
	Caforia Market Northfield Savings Bank		2,172.50	,		3,780
	Former Gas Station		2,172.50	23,764.98		3,764 3,764
	Vaterville Fire Dept			139,471.71		:3,764 19,471
	Ascutney Sunoco			851.98	13	9,47 851
	Exit 8 Mobil			2,436.82		2,436
	Roadside			609.00		609
	toadside Ed Mcgann's Mobil			10,624.81	1	0,624
L	Ascutney Base Lodge			1,291.86	1	5,524

Site Location	PCF Site Name	Admin	PCF - 3rd Party	Remediation	UST Loans	Total
Westford	Westford Market		103.04			103.04
Whiting	75 & 79 S. Main Street			3,182.06		3,182.06
Williston	Clarks Williston Sunoco			1,770.84		1,770.84
Williston	Former Dave's Automotive			4,203.48		4,203.48
Williston	Korner Kwik Stop			5,005.00		5,005.00
Wilmington	Wilmington Sunoco			3,169.34		3,169.34
Windsor	Brown's Sales & Service			4,424.37		4,424.37
Windsor	Former Quick Stop			2,333.00		2,333.00
Windsor	Parcel 130015			3,379.26		3,379.26
Winooski	Go Go Gas			3,094.20		3,094.20
Winooski	Winooski Auto			10,382.82		10,382.82
Wolcott	Wolcott Store		1,462.21	135.00		1,597.21
Woodstock	Cumberland Farms # 4008			1,778.50		1,778.50
Statewide	Admin	257,888.6	64	110,181.47	158,604.78	526,674.89
Statewide	Loan Program				509,274.28	509,274.28
Statewide	Sec. 1926 Sites			14,631.06		14,631.06
Total		257,888.6	250,021.16	1,744,448.47	667,879.06	2,920,237.33

ite Location	PCF Site Name	Remediation UST Loans	AST Assistance UST Assistance	
Albany	Black River Farm	365.26		365.2
Albany	Cianciolo Residence	13,126.36		13,126.3
Albany	Colacecci Residence	18,186.68		18,186.6
Albany	Davis Property	22,836.91		22,836.9
Albany	Rosenthal Property	5,736.65		5,736.6
Alburgh	Benjamin Property	24,598.47		24,598.4
Alburgh	Braman Property	23,347.91		23,347.9
Alburgh	Creller Residence	3,279.00		3,279.0
Alburgh	Fiarski Residence	19,862.49		19,862.4
Alburgh	Gagnon Residence	18,455.62		18,455.6
Alburgh	Gods Little Brown Church	13,414.82		13,414.8
Alburgh	Holzworth Property	3,307.79		3,307.7
Alburgh	LaBombard Residence	17,008.99		17,008.9
Alburgh	Langlois Residence	14,553.49		14,553.4
Alburgh	Lapman Property	12,193.82		12,193.8
Alburgh	Miller Residence	15,915.30		15,915.3
Alburgh	Prindle Residence	8,269.80		8,269.8
Alburgh	Scarlett Property	10,614.83		10,614.8
Alburgh	West Residence	1,698.10		1,698.1
Andover	Brady Residence	2,889.24		2,889.2
Andover	Dorothy Clair Property	13,564.73		13,564.7
Andover	Hilltop Farm	8,849.48		8,849.4
Arlington	Buck Residence	2,088.52		2,088.5
Arlington	Cutleaf Maples Motel	4,635.14		4,635.1
Arlington	Materson Estate	1,030.75		1,030.7
Arlington	Miles Lumber Co	17,698.98		17,698.9
Arlington	Nash Residence	19,043.30		19,043.3
Arlington	Phyllis Warren Residence	2,369.92		2,369.9
Arlington	Whitley Res 245 VT 313 West	20,287.53		20,287.5
Athens	Bruce Tenning Property	21,789.15		21,789.1
Athens	Perry Residence	14,498.21		14,498.2
Athens	Tenney Property	20,833.78		20,833.7
Barnard	Beecher Trust Property	6,675.01		6,675.0
Barnard	Thompson Residence	11,443.23		11,443.2
Barnard	Twin Farms	8,266.12		8,266.1
Barnard				
	Whitehead Residence	8,727.38		8,727.3
Barnet	Knowlton Residence	3,755.31		3,755.3
Barnet	Osbourne Residence	2,768.00		2,768.0
Barre City	14-16 Ossala Place	1,603.81		1,603.8
Barre City	Amsden Property	24,381.78		24,381.7
Barre City	Anton Residence	5,022.12		5,022.1
Barre City	Brandy Residence	18,801.90		18,801.9
Barre City	Consolidated Memorials	25,000.00		25,000.0
Barre City	Desilets Residence	9,192.44		9,192.4
Barre City	Foiadelli Property	5,450.00		5,450.0
Barre City	Godfrey Peyerl	12,958.26		12,958.2
Barre City	Granite Hills Credit Union	8,503.40		8,503.4
Barre City	Granite Industries of Vermont	3,460.00		3,460.0
Barre City	Gray-Bean Residence	4,868.80		4,868.8
Barre City	Hoffman Residence	5,228.30		5,228.3
Barre City	Houle Residence	5,164.81		5,164.8
Barre City	Irving Oil Bulk Plant	17,127.10		17,127.1
Barre City	Jewett Residence	3,328.93		3,328.9
Barre City	Kelly Residence	7,944.55		7,944.5
Barre City	Kent Place Apts	3,255.94		3,255.9
Barre City	L & D Safety Markings	4,854.95		4,854.9
Barre City	Lynnette Claudon Residence	4,453.11		4,453.
Barre City	Morse Residence	12,837.47		12,837.4
Barre City	Murphy Property	2,601.00		2,601.0
Barre City	Ormsby Residence	6,405.01		6,405.0
Barre City	Paul DeLuca Residence	1,963.51		1,963.5
Barre City	Quarry Hill Mini Storage	24,791.35		24,791.
Barre City	Rice Residence	7,987.01		7,987.0
Barre City	River Run Manor Trailer Park	1,356.76		1,356.
-				
Barre City	Robert Phillip Residence	5,879.44		5,879.4
Barre City	Sleeper Residence	1,622.80		1,622.8
Danua 014	Smith Residence	6,498.39		6,498.3
-				
Barre City Barre City Barre City	Spencer Property Thelma-Doucette-Lowry Property	13,881.21 7,268.12		13,881.2 7,268.1

Site Location	PCF Site Name	Remediation	UST Loans	AST Assistance	UST Assistance	
Barre City	Ursula Olender Residence	250.00				250.00
Barre City	Walsh Residence	4,142.00				4,142.00
Barre City	Washington Apartments	148,882.15				148,882.15
Barre City	Whalen Property	7,274.75				7,274.75
Barre City Barre City	White Residence	8,629.04 23,562.28				8,629.0 ² 23,562.28
Barre City	Z's Northern Properties Trow & Holden	3,997.25				3,997.25
Barre City	Gingras Residence	9,834.80				9,834.80
Barre City	Pride Inc Property	17,862.61				17,862.6
Barre City	Badeau Residence	16,320.04				16,320.04
Barre Town	1st Presbyterian Church	8,158.52				8,158.52
Barre Town	Arsenault Residence	3,745.95				3,745.9
Barre Town	Arthur Kennell	8,759.35				8,759.3
Barre Town	Carty Residence	2,591.98				2,591.9
Barre Town	Hannah Hayford Residence	3,324.05				3,324.0
Barre Town	Hrabushi Residence	4,450.50				4,450.5
Barre Town	Lafirria Residence	24,991.53				24,991.5
Barre Town	Pacetti Residence	2,664.50				2,664.5
Barre Town	Kelty Residence	21,227.08				21,227.0
Barton	Demaris Residence	8,546.52				8,546.5
Barton	Donna Geoffrey Residence	16,559.93				16,559.9
Barton	Filkins Residence	2,342.59				2,342.5
Barton	former Barton Cleaners	62,244.70				62,244.7
Barton	Hill Residence	6,994.04				6,994.0
Barton	Illuzzi Law Offices	22,743.91				22,743.9
Barton	Laliberte Residence	4,644.77				4,644.7
Barton	March Residence	2,453.39				2,453.3
Barton	Ted Williams Residence	12,215.50				12,215.50
Barton	Chamberlan Residence	1,025.97				1,025.9
Belvidere	Hanley Residence	8,227.93				8,227.93
Belvidere	Scarpinato Property	16,923.37				16,923.37
Belvidere	Terri Look	13,636.78				13,636.78
Bennington	215 Benmont Ave Aaron's Inc	40,827.42				40,827.42
Bennington Bennington	Alwell Residence	8,317.75 6,459.68				8,317.75 6,459.68
Bennington	Applegate Apts	7,533.88				7,533.88
Bennington	Bartlett Residence	6,495.33				6,495.3
Bennington	Beach St School	68,896.42				68,896.42
Bennington	Bennington Coll Campus	18,602.22				18,602.2
Bennington	Bennington College	201,334.92				201,334.9
Bennington	Bennington College Orchard C & E	19,324.76				19,324.76
Bennington	Bennington College-Orchard A&D	15,984.17				15,984.17
Bennington	Bennington County Industrial	520,631.62				520,631.62
Bennington	Bennington Fish Culture Station	5,471.08				5,471.08
Bennington	Bennington Lanes	11,142.21				11,142.2
Bennington	Bennington Rescue Squad	8,534.52				8,534.52
Bennington	Bennington Town Offices	6,420.10				6,420.10
Bennington	Blacksmith Shop	6,875.84				6,875.84
Bennington	Blanchard Residence	8,893.55				8,893.5
Bennington	Blazen Residence	5,385.22				5,385.2
Bennington	Church Residence	4,839.04				4,839.0
Bennington	Cole Residence	25,163.33				25,163.33
Bennington	Colliano Property	406.62				406.62
Bennington	Colvin Residence	10,838.25				10,838.2
Bennington	Conner Residence	6,023.17				6,023.1
Bennington	Cumberland Farms # 4006	8,009.52				8,009.5
Bennington	Foreclosed Residence	4,860.09				4,860.0
Bennington	Fred Ringwood Residence	3,328.92				3,328.9
Bennington	Heating Plant Benn Coll	31,268.09				31,268.0
Bennington	Hebert Residence	4,598.65				4,598.6
Bennington	Hiland Hall School	8,883.62				8,883.6
Bennington	Hope-Graves Estate	17,896.72				17,896.7
Bennington	Jennings Cottage - Bennington Coll Campus	14,906.39				14,906.3
Bennington	Juliano Property	18,052.83				18,052.8
Bennington	Krebs Residence	24,999.75				24,999.7
Bennington	Lampron Residence	6,284.02				6,284.02
Bennington	Matilda Blodgett	1,747.79				1,747.79
Bennington	Matz Residence	6,427.84				6,427.84
Bennington	Morrison Property	37,716.01				37,716.01

Bennington	Site Location	PCF Site Name	Remediation UST Loans	AST Assistance	UST Assistance	Total
Bennington Orchard Tel House - Bennington Coll 10,579 (Sennington Bennington Crichard Tel House - Bennington Coll 10,579 (Sennington Prouty Property 7,879 3) 7,879 (Property 8,879 3) 7,879 (Property 9,879 3) 7,879 (Property 9,879 3) 7,879 (Property 1,879 3) 7,879 (Property 1,879 3) 7,879 (Property 1,879 3) 7,879 (Property 1,870 4) 7,879 3) 7,879 (Property 1,870 4) 7,879 3) 7,879 (Property 1,870 4) 7,879 3) 7,879 3,	Bennington	Morse Block	20,648.96			20,648.96
Bannington Bonnington Collard T* House - Bennington Robert Noam 10,579 69 10,579 69 17,579 50 17,579 50 17,579 50 17,579 50 17,579 50 17,579 50 17,579 50 17,579 50 17,579 50 17,579 50 17,579 50 17,579 50 10,531 55 10,531 55 10,531 55 10,531 55 10,531 55 10,531 55 10,531 55 10,531 55 10,531 55 10,531 55 20,502 50 20,500 50 <t< th=""><th>Bennington</th><th></th><th></th><th></th><th></th><th>4,550.51</th></t<>	Bennington					4,550.51
Bennington Bonnington Robert Nolan Protty Property 7,879 31 7,879 Bennington Robert Nolan 17,579 50 17,579 10,531 55 10,531 Bennington Sadie Sweet Residence 80,001 20,225 34 20,225 34 20,225 34 20,225 34 20,225 34 20,225 34 20,225 34 20,225 34 20,225 34 20,225 34 20,225 34 20,225 34 30,247 32 20,225 34 30,224 32	_	•				8,797.49
Bennington Robert Nolan 17,579 50 17,579 50 Bennington Robinson Residence 10,531 95 10,331 95 Bennington S T Grisword 20,225 94 20,225 94 Bennington S T Grisword 820,44 80 Bennington S T Grisword 4,948 80 4,948 80 Bennington S Weet Floretry 13,024 74 13,024 74 Bennington T Tenstro Electronics 6,525 02 6,525 80 Bennington United Counceling Service 2,991 83 2,991 83 Bennington United Counceling Service 2,991 83 2,991 83 Bennington W Wilkinson Residence 10,082 70 10,082 80 Bennington Wilkinson Residence 10,082 70 10,082 80 Bennington Wilkinson Residence 10,082 70 10,082 80 Bennington Wilkinson Residence 10,082 70 10,082 80 Berlin Malbia Home 10,082 70 10,082 80 Berlin Malbia Home 5,200,57 5,200 80 Berlin Malbia Home 2,233 81 6,238 81 Berlin G Berlin Malbia Home 10,041 70 7 10,047 80 Berlin L Lawrence Residence <	_	<u> </u>				10,579.05
Bonnigton Rolinson Residence 10,531,95 10,531,95 Bonnigton Sarlo Sweet Residence 820,46 820 Bonnigton Sarlo Sweet Residence 29,950,77 29,950 Bonnington Shres Housing Property 4,348,90 4,348,90 Bonnington Shres Housing Property 4,348,90 4,348,90 Bonnington Shres Housing Property 4,348,90 4,348,90 Bonnington Shres Housing Property 9,414,97 9,248 Bonnington United Courceling Service 2,991,83 9,291 Bennington Wermerler Molor Lodge 6,332,21 9,414 Bennington Whiten Residence 10,082,70 9,414 Bennington Whiten Residence 10,082,70 10,082 Berlin Gerson Park Hill road 1,40 10,082 Berlin Gerson Park Hill road 1,40 10,082 Berlin Berlin Mobile Home 6,233,391 6,233 Berlin Berlin Thaller Park 2,760,22 2,760 Berlin Berlin Thaller Park 2,760,22 2,760 Berlin Lapur Thaller Park 2,180,83 2 Berlin Lapur Thaller Park 2,180,83 </th <th>_</th> <th></th> <th></th> <th></th> <th></th> <th></th>	_					
Bonnington Bonnington Sardie Sweet Residence 20,225 48 820 Bonnington Sardie Sweet Residence 29,950,77 29,950 79 29,950 79 29,950 79 29,950 79 29,950 79 29,950 79 29,950 79 43,948 80 43,848 80 43,848 80 43,948 80 43,948 80 43,948 80	_					10,531.95
Bennington bennington bennington bennington Sariar Residence 820,469 Bonnington Shire's Housing Property 4,348 80 4,348 Bennington Shire's Housing Property 4,348 80 4,348 Bennington Tanafar Electronica 6,525 102 6,525 Bonnington Tanafar Electronica 6,525 102 6,525 Bennington Warnories Moles Lodge 6,322 21 6,323 Bennington William Residence 1,092 70 1,092 Berson Town Offices 12,322 50 12,322 Berson Derin Holl State 12 13,359 17 1,1359 17 1,1359 17 Berlin Berlin Mobile Home 5,239 57 5,299 57 5,299 57 Berlin Berlin Mobile Home 6,233 91 6,233 91 6,233 91 6,233 91 6,233 91 6,233 91 6,233 91 6,233 91 6,233 91 6,233 91 6,233 91 6,233 91 6,233 91 6,233 91 6,233 91 6,233 91 6	_					20,225.34
Bennington Shries Housing Property 4,348,80 4,348 Bennington Sweet Property 13,024,74 13,024 Bonnington The Pharmacy 9,414,97 9,414 Bonnington United Counceling Service 2,991,83 2,991 Bonnington Varmacink Moter Lodge 6,332,21 6,332,21 Bennington Wilkinson Residence 10,082,70 10,082 Bennon Demon Town Offices 12,322,50 12,322 Benson Benson Town Offices 12,322,50 12,322 Bersin Benson Town Offices 12,322,50 12,322 Bersin Benson Town Offices 12,322,50 12,322 Bersin Benson Town Offices 5,200,57 13,589 Berlin Bensin Kington Bensin Town Offices 5,200,57 5,200 Berlin Bensin Kington Bensin Town Offices 5,230,57 5,200 Berlin Bensin Face Steepen Company 10,417,07 10,417 Berlin Bensin Face Steepen Company 10,000,14 9,000 Berlin Lawrence Residence 8,001,62 8,000 Berlin Lawrence Residence 8,001,62 8,000 Berlin Michael Lawrence	_	Sadie Sweet Residence				820.46
Bennington Bennington Sweet Property 13,024-74 Bennington Tansific Electronics 6,525-02 6,525-02 Bonnington Bennington United Counceling Service 9,414-197 9,414-97 Bonnington Vermorier Motor Lodge 6,332-21 6,332-31 Bonnington Whiten Residence 10,082-21 13,082-21 Bonnington Whiten Residence 10,082-25 10,082-25 Berlin Benson Park Hill rand 4,050-00 1,082-25 Berlin Benson	_		29,950.77			29,950.77
Bonnington Taneitor Electronics 6,255.02 8,525.02 Bennington The Pharmarcy 9,414.97 9,414.97 Bonnington United Counceling Service 2,991.83 2,991 Bennington Whiten Residence 4,744.93 4,744 Bonson Benson Town Offices 12,322.50 12,322 Bonson Benson Town Offices 12,322.50 12,322 Berlin Bernon Town Offices 12,000 14,500 Berlin Bernon Town Offices 14,000 14,000 Berlin Berlin Mobile Home 6,333.91 6,333 Berlin Berlin Trailer Park 24,760.22 24,760.22 Berlin Berlin Residence 10,004.60 14,004.60 Berlin Lague Trailer Park 21,808.32 21,809.83 Berlin Lawrence Residence	•	9 . ,				4,348.80
Bonnington Ennington Bennington United Counceling Service 2,991 83 2,991 83 2,991 83 2,991 83 2,991 83 2,991 83 2,991 83 2,991 83 2,991 83 2,991 83 2,991 83 2,991 83 2,991 83 2,991 83 2,991 83 2,991 83 3,332 83 3,333 83 <t< th=""><th>_</th><th></th><th></th><th></th><th></th><th>13,024.74</th></t<>	_					13,024.74
Bonnington United Counceling Service 2,991.83 2,991 Bonnington Wilkiten Residence 4,744.93 4,744 Bennington Wilkitson Residence 1,092.70 10,982 Benson Benson Town Offices 12,322.50 12,322 Benson Benson Town Offices 12,322.50 450 Berlin 458 1 Rts. 12 11,359.17 11,359 Berlin Bennett Residence 5,290.57 5,290 Berlin Berlin Mobile Home 6,233.91 6,233 Berlin Berlin Fairler Pair 24,760.22 24,780 Berlin Berlin Fairler Pair 24,760.22 2,780 Borlin Chartrand Residence 10,417.07 10,417 Borlin Lawernoc Residence 10,404.60 10,417 Borlin Lawernoc Residence 8,801.62 8,801.62 Berlin Michael Lawernoc 11,002.66 11,002.66 Berlin Michael Lawernoc 11,002.66 11,002.66 Berlin River Run Manor Trait Park	_					
Bonnington Vermonter Motor Lodge 6,332.21 6,332.21 Bonnington Whitten Residence 1,082.70 10,082.70 Bonson Benson Forwort Millson Residence 10,082.70 12,322.50 Bonson Park Hill road 405.00 405.00 Borlin 4581 Rts. 12 11,359.17 11,359 Berlin Berlin Mobile Home 6,233 6,233 Berlin Berlin Mobile Home 6,233 91 6,233 Berlin Berlin Trailler Park 24,700.22 24,700 10,417 10,417 Berlin Berlin Residence 10,417,07 10,417 10,417 10,417 Berlin Lague Trailer Park 2,1808.32 2,1808 21,808 32 Berlin Lawrone Residence 8,801.62 8,801 8,801 10,92 Berlin Michael Lawrone 11,002,66 11,002 8,801 11,002 8,801 11,002 8,801 11,002 8,801 12,002 13,707 12,004 13,707 12,004	_	•				2,991.83
Bonnington Whitten Residence 4,744,93 4,744,93 Benson Benson Wilkinson Residence 10,082 10,082 Benson Benson Town Offices 12,322,50 12,322 Berlin 4581 Ric. 12 11,359,17 11,359 Borlin Bennett Residence 5,290,57 5,290 Borlin Berlin Mobile Home 6,233,91 6,233 Berlin Berlin Harier Park 2,760 22 2,760 Berlin Berlin Harier Park 2,760 22 2,760 29 Berlin Berlin Residence 10,417,07 10,417 6,905 9,905 9,905 9,905 9,905 9,905 <	_					6,332.21
Benson Benson Park Hill road 405.00 405.00 Borlin 4581 Rts. 12 11.359.17 11.359 Borlin Bennelt Residence 5.290.57 5.290 Borlin Berlin Mobile Home 6.233.91 6.233 Berlin Berlin Hailer Park 24.760.22 24.760 Borlin Berlin Fesidence 10.417.07 10.417 Borlin Chartrand Residence 14.040.60 14.040 Borlin Chartrand Residence 14.040.60 14.040 Borlin John Steinman Property 6,905.14 6,906 Borlin Layurence Residence 8,801.62 8,801 Borlin Lawrence Residence 11.002 66 11.002 Borlin River Run Manor Trailer Park 1.872.16 18.72 Borlin Ross Residence 35,733.84 35,733.84 Berlin Ross Residence 25,000.00 25,000 Berlin Westons Mobile Home Park 140,199 140,519 Berlin Aldrighetti Property	_	9				4,744.93
Bonson Park Hill road 405.00 Borlin Bennett Residence 5,290.57 5,290 Borlin Bennett Residence 5,290.57 5,290 Borlin Berlin Mobile Home 6,233.91 6,233 Borlin Berlin Frailer Park 24,760.22 24,760 Borlin Berlin Residence 10,417.07 10,417 Borlin John Steinman Property 6,906 14 6,906 Berlin Lague Trailer Park 21,808 32 21,808 Berlin Layere Residence 8,801.62 8,801 Berlin Michael Lawrence 11,002.66 11,002 Berlin River Run Manor Trailer Park 1,872.16 18,727 Berlin Roise Residence 3,573.33 4 1,872 Berlin Roise Residence 3,573.33 8 1,872 Berlin Roise Residence 2,500.00 9 1,904 Berlin Roise Residence 2,500.00 9 1,904 1,904 1,904						10,082.70
Borlin 458 Rte. 12 11.359 17 5.290 57 6.290 Briln Bennet Residence 5.230 57 6.230 58 6.233 91 7.24 92 7.						12,322.50
Barlin Bennett Residence 5,290.57 Barlin Berlim Holbie Home 6,233.91 6,233.91 Barlin Berlin Traller Park 24,760.22 24,760 Barlin Bernier Residence 10,417.07 10,417 Berlin Chartrand Residence 14,004.60 14,004 Berlin John Steinman Property 6,006.14 6,906 Berlin Lague Traller Park 21,808.32 21,808 Barlin Lawrence Residence 8,016.2 8,801 Barlin Michael Lawrence 11,002.66 11,002 Barlin River Run 13,072.22 13,707 Berlin Ross Residence 3,573.38 3,573.38 Berlin Rous Residence 2,5000.00 2,5000 Berlin Rous Residence 2,5000.00 2,5000 Barlin Viens Residence 2,5000.00 2,5000 Barlin Rous Property 2,499.95 3,494.76 3,494.76 Bathel Barlin Stratin 4,887.43 4,874.84						405.00
Berlin Berlin Hobile Home 6,233.91 6.233 Berlin Berlin Fresidence 10,417.07 11,417 Berlin Bernier Residence 10,417.07 11,417 Berlin Chartrand Residence 10,404.00 14,004 Berlin John Steinman Proporty 6,006.14 6,906 Berlin Layer Tailler Park 2,1808.32 2,1808 Berlin Layer Tailler Park 1,808.22 2,808 Berlin River Run 13,707.22 13,707 Berlin River Run Manor Trailer Park 1,872.16 1,872 Berlin Rous Residence 3,573.38.4 3,573 Berlin Route 12 19,014.09 19,114.09 19,114.09 Berlin Viens Residence 25,000.00 25,000 20,000 Berlin Route 12 19,014.09 19,114.09 19,114.09 19,114.09 19,114.09 19,114.09 19,114.09 19,114.09 19,114.09 19,114.09 19,114.09 19,114.09 19,114.09 19,114.09 19						11,359.17 5 200 57
Berlin Berlin Trailer Park 24,760.22 24,760 Berlin Chartrand Residence 10,417.07 10,417 Berlin Chartrand Residence 14,004.60 14,004.60 Berlin Loyen Trailer Park 21,808.32 21,808 Berlin Lawrence Residence 8,801.62 8,801 Berlin Michael Lawrence 11,002.66 11,002 Berlin River Run 13,707.22 13,707 Berlin River Run 13,707.22 13,707 Berlin Rossi Residence 35,733.84 35,733 Berlin Rous Residence 25,000.00 20,000 Berlin Rous Residence 25,000.00 25,000 Berlin Westons Mobile Home Park 140,519.90 141,519 Berthel Boule Spill 3,949.75 3,949 Berthel Boule Spill 3,949.75 3,949 Berthel Boule Spill 3,947.5 3,949 Berthel Boule Spill 3,949.75 3,949						6,233.91
Berlin Berrier Residence 10,417.07 10.417 Berlin Chartrand Residence 14,004.60 14,004 Barlin John Steinman Property 6,906.14 6,906 Barlin Layeur Tailer Park 21,808.32 22,1808 Berlin Lawrence Residence 8,801.62 8,801.62 Berlin River Rum 13,707.22 13,707 Berlin River Rum Manor Trailer Park 1,872.16 1,872 Berlin Ross Residence 35,733.84 35,733 Berlin Rouse Residence 25,000.00 20,000 Berlin Rouse Residence 25,000.00 20,000 Berlin Aldrighted Property 24,999.95 24,999.95 Bethel Aldrighted Property 24,999.95 24,999.95 Bethel Boule Spill 3,949.75 3,949.75 3,949.75 Bethel Former Harrington House Restaurant & Inn 4,887.43 4,887 4,887 Bethel Former Harrington House Restaurant & Inn 4,887.43 4,887 4,887 <th></th> <th></th> <th></th> <th></th> <th></th> <th>24,760.22</th>						24,760.22
Berlin John Steinman Property 6,906 Berlin Lague Trailer Park 21,808,32 2,808 Borlin Lawrence Residence 8,801,62 8,801 Berlin Michael Lawrence 11,002,66 11,002 Berlin River Run 13,707,22 13,707 Berlin River Run Manor Trailer Park 1,872 1,872 Berlin Ross Residence 35,733 3,84 3,5733 Berlin Route 12 19,014,09 19,014 Berlin Viens Residence 25,000,00 25,000 Berlin Westons Mobile Home Park 140,519,90 140,519 Bethel Aldrighetti Property 24,999 32 499 Bethel Boule Spill 3,947,5 3,949 Bethel Boule Spill Bethel Former Harrington House Restaurant & Inn 4,887,43 4,887 Bethel Horbst Residence 3,860,00 3,800 3,800 Bethel Horbst Residence 3,860,00 3,800 3,800 Bethel	Berlin	Bernier Residence				10,417.07
Berlin Layue Traller Park 21,808 Berlin Lawrence Residence 8,801 62 8,801 Berlin Michael Lawrence 11,002 66 11,002 Berlin River Run 13,707 22 13,707 Berlin River Run Manor Trailer Park 1,872 16 1,872 Berlin Rossi Residence 35,733 84 35,733 Berlin Route 12 19,014.09 19,014 Berlin Westons Mobile Home Park 140,519.90 20,000 Berlin Westons Mobile Home Park 140,519.90 140,519 Bethel Aldrighetti Property 24,999 95 24,999 Bethel Boule Spill 3,949,75 3,949 Bethel Carrier-Turgeon Residence 3,811,78 3,611 Bethel Horner Harrington House Restaurant & Inn 4,887,43 4,887 Bethel Means Residence 112,50 112 Bethel Means Residence 3,60,00 3,860,00 Bethel Means Residence 4,142,	Berlin		14,004.60			14,004.60
Berlin Lawrence Residence 8,801 62 8,801 Borlin Michael Lawrence 11,002 66 13,707 Berlin River Run 13,707,722 13,707 Berlin River Run Manor Trailer Park 1,872,838 1,872 Berlin Rosis Residence 35,733,84 35,733 Berlin Viens Residence 25,000,00 25,000 Berlin Westons Mobile Home Park 140,519,90 140,519 Bethel Aldrighettl Property 24,999,95 24,999 Bethel Boule Spill 3,949 3,841,75 3,949 Bethel Former Harrington House Restaurant & Inn 4,887,43 4,887 3,811,78 3,811,78 Bethel Henbst Residence 3,260,00 3,860 112 50 112 50 112,50 112 50 1,42 50 1,42 50 1,42 50 1,42 50 1,42 50 1,42 50 1,42 50 1,42 50 1,42 50 1,42		1 7				6,906.14
Berlin Michael Lawrence 11,002 66 Berlin River Run 13,707.22 13,707.22 Berlin River Run Manor Trailer Park 1,872.16 1,872.83 Berlin Rossi Residence 35,733.84 35,733.84 Berlin Viens Residence 25,000.00 25,000 Berlin Westons Mobile Home Park 140,519.90 140,519.90 Bethel Aldrighetti Property 24,999.95 24,999 Bethel Boule Spill 3,949.75 3,949 Bethel Former Harrington House Restaurant & Inn 4,887.43 3,611 Bethel Former Harrington House Restaurant & Inn 4,887.43 3,611 Bethel Former Harrington House Restaurant & Inn 4,887.43 3,611 Bethel Herbist Residence 3,660.00 3,800 Bethel Herbist Residence 112.50 112 Bethel Waring Property 2,522.66 2,522. Bolton Lawrence Residence 4,142.55 4,142. Bolton Smille Elem School		9				21,808.32
Berlin River Run 13,707.22 13,707 Berlin River Run Manor Trailer Park 1,872.16 1,872.16 Berlin Ross Residence 35,733.84 35,733 Berlin Route 12 19,014.09 19,014 Berlin Viens Residence 25,000.00 25,000 Berlin Westons Mobile Home Park 140,519.90 140,519 Bethel Aldrightelt Property 24,999.95 24,999.99 Bethel Carrier-Turgeon Residence 3,611.78 3,949 Bethel Carrier-Turgeon Residence 1,887 3,849 Bethel Former Harrington House Restaurant & Inn 4,887.43 4,887 Bethel Herbist Residence 112.50 112 Bethel Mears Residence 112.50 1,380 Bethel Mears Residence 1,425 4,142.55 4,142.55 Bolton Lawrence Residence 4,142.55 4,142.55 4,142.55 4,142.55 4,142.45 Bradford ARC Mechanical Contractors 7,923.75						8,801.62
Berlin River Run Manor Trailer Park 1.872.16 1.872 Berlin Rossi Residence 35,733.84 35,733 Berlin Route 12 19,014.09 19,014 Berlin Viens Residence 25,000.00 25,000 Berlin Westons Mobile Home Park 140,519.90 140,519 Bethel Aldrighetti Property 24,999.95 24,999 Bethel Boute Spill 3,949.75 3,949 Bethel Carrier-Turgeon Residence 3,611.78 3,611.78 Bethel Former Harrington House Restaurant & Inn 4,887.43 4,887 Bethel Herbst Residence 112.50 112 Bethel Herbst Residence 3,860.00 3,860 Bethel Herbst Residence 4,142.55 4,142 Botton Lawrence Residence 4,142.55 4,142 Botton Smille Elem School 14,473.32 4,142 Bradford ARC Mechanical Contractors 7,923.75 7,923 Bradford Clark Residence 5,73						
Berlin Rossi Residence 35,733,84 35,733 Berlin Route 12 19,014,09 19,014 Berlin Viens Residence 25,000,00 25,000 Berlin Westons Mobile Home Park 140,519,90 140,519 Bethel Aldrighteti Property 24,999,95 24,999 Bethel Boule Spill 3,949,75 3,949 Bethel Carrier-Turgeon Residence 3,611,78 3,611 Bethel Former Harrington House Restaurant & Inn 4,887,43 4,887 Bethel Herbst Residence 1,860,00 1,12 Bethel Mers Residence 3,860,00 3,860 Bethel Waring Property 2,522,66 2,522 Bolton Lawrence Residence 4,142,55 4,142 Bolton Smille Elem School 14,473,32 14,473 Bradford ARC Mechanical Contractors 7,923,75 7,923 Bradford Clark Residence 5,739,00 5,739 Bradford Former Whites Milking Company 31,						1,872.16
Berlin Berlin Westons Mobile Home Park 140,519.00 25,000 Berthel Bethel Aldrighetti Property 24,999.95 24,999.95 24,999.95 24,999.95 3,949 Bethel Boule Spill Bethel Carrier-Turgeon Residence 3,611.78 3,611.78 3,611.78 Bethel Former Harrington House Restaurant & Inn 4,887.43 4,887 4,887 Bethel Herbst Residence 112.50 112 112 112 112.50 112 112 112 112.50 112 112 112.50 112 112 112 112.50 112 12 112.50 112 112 112 112.50 112 12 <th>Berlin</th> <th>Rossi Residence</th> <th></th> <th></th> <th></th> <th>35,733.84</th>	Berlin	Rossi Residence				35,733.84
Berlin Westons Mobile Home Park 140,519 Bethel Aldrighetti Property 24,999,95 24,999,95 Bethel Boule Spill 3,949,75 3,949 Bethel Carrier-Turgeon Residence 3,611,78 3,611 Bethel Former Harrington House Restaurant & Inn 4,887,43 4,887 Bethel Herbst Residence 112,50 112 Bethel Mears Residence 3,860,00 3,860 Bethel Mears Residence 4,142,55 2,522 Bolton Lawrence Residence 4,142,55 4,142 Bolton Smille Elem School 14,473,32 14,473 Bradford ARC Mechanical Contractors 7,923,75 7,923 Bradford Former Whites Milking Company 31,107.58 31,107 Bradford Merry Meadow Farm 6,698,49 6,698 Bradford Peavey Apartment House 5,590,633 55,906 Braintree Partridge Residence 22,961,29 22,961 Braintree Partridge Residence <t< th=""><th>Berlin</th><th>Route 12</th><th>19,014.09</th><th></th><th></th><th>19,014.09</th></t<>	Berlin	Route 12	19,014.09			19,014.09
Bethel Aldrighetti Property 24,999 Bethel Boule Spill 3,949,75 3,949 Bethel Carrier-Turgeon Residence 3,611,78 3,611 Bethel Former Harrington House Restaurant & Inn 4,887,43 4,887 Bethel Herbest Residence 112,50 112 Bethel Mears Residence 3,860,00 3,860 Bethel Waring Property 2,522,66 2,522 Bolton Lawrence Residence 4,142,55 4,142 Bolton Smille Elem School 14,473,32 14,473 Bradford ARC Mechanical Contractors 7,923,75 7,923 Bradford Former Whites Milking Company 31,107,58 31,107 Bradford Merny Meadow Farm 6,698,49 6,698 Bradford Peavey Apartment House 55,906,33 55,906 Braintree Ferris Residence 22,961,29 22,961 Braintree Perris Residence 1,023,30 1,023 Brandon Brandon Inn 36,113,71						25,000.00
Bethel Boule Spill 3,949.75 3,949 Bethel Carrier-Turgeon Residence 3,611.78 3,611 Bethel Former Harrington House Restaurant & Inn 4,887.43 4,887 Bethel Herbst Residence 112.50 112 Bethel Mears Residence 3,860.00 3,860 Bethel Waring Property 2,522.66 2,522 Bolton Lawrence Residence 4,142.55 4,142 Bolton Smille Elem School 14,473.32 14,473 Bradford ARC Mechanical Contractors 7,923.75 7,923 Bradford Former Whites Milking Company 31,107.58 31,107 Bradford Former Whites Milking Company 31,107.58 31,107 Bradford Perwy Apartment House 55,906.33 55,906 Braintree Ferris Residence 22,961.29 22,961 Braintree Ferris Residence 1,023.30 1,032 Braintree Residence 22,766.82 2,766 Brandon Brandon Town Offices						140,519.90
Bethel Carrier-Turgeon Residence 3,611.78 3,611 Bethel Former Harrington House Restaurant & Inn 4,887.43 4,887 Bethel Herbst Residence 112.50 112 Bethel Mears Residence 3,860.00 3,860 Bethel Waring Property 2,522.66 2,522 Bolton Lawrence Residence 4,142.55 4,142 Bolton Smillie Elem School 14,473.32 14,473 Bradford ARC Mechanical Contractors 7,923.75 7,923 Bradford Clark Residence 5,739.00 5,739 Bradford Former Whites Milking Company 31,107.58 31,107 Bradford Merry Meadow Farm 6,698.49 6,698 Bradford Peavey Apartment House 55,906.33 55,906 Braintree Ferris Residence 22,961.29 22,961 Braintree Ferris Residence 1,023.30 1,023 Braintree Residence 22,766.82 22,766 Brandon Brandon Inn						
Bethel Former Harrington House Restaurant & Inn 4,887.43 4,887 Bethel Herbst Residence 112.50 112 Bethel Mears Residence 3,860.00 3,860.00 Bethel Waring Property 2,522.26 2,522 Bolton Lawrence Residence 4,142.55 4,142 Bolton Smillie Elem School 14,473.32 14,473 Bradford ARC Mechanical Contractors 7,923.75 7,923 Bradford Clark Residence 5,739.00 5,739 Bradford Former Whites Milking Company 31,107.58 31,107 Bradford Permer Whites Milking Company 31,107.58 31,107 Bradford Peavey Apartment House 55,906.33 55,906		•				3,611.78
Bethel Mears Residence 3,860.00 Bethel Waring Property 2,522.66 2,522 Bolton Lawrence Residence 4,142.55 4,142 Bolton Smille Elem School 14,473.32 14,473 Bradford ARC Mechanical Contractors 7,923.75 7,923 Bradford Clark Residence 5,739.00 5,739 Bradford Former Whites Milking Company 31,107.58 31,107 Bradford Merry Meadow Farm 6,698.49 6,698 Bradford Peavey Apartment House 55,906.33 55,906 Braintree Ferris Residence 22,961.29 22,961 Braintree Partridge Residence 1,023.30 1,023 Braintree Partridge Residence 22,766.82 22,766 Brandon Brandon Inn 36,113.71 36,113 Brandon Brandon Town Hall 1,950.04 1,950 Brandon Brandon Town Offices 10,822.58 10,822 Brandon Fundon Town Offices 10,822 <						4,887.43
Bethel Waring Property 2,522.66 2,522 Bolton Lawrence Residence 4,142.55 4,142 Bolton Smilie Elem School 14,473.32 14,473 Bradford ARC Mechanical Contractors 7,923.75 7,923 Bradford Clark Residence 5,739.00 5,739 Bradford Former Whites Milking Company 31,107.58 31,107 Bradford Merry Meadow Farm 6,698.49 6,698 Bradford Peavey Apartment House 55,906.33 55,906 Braintree Ferris Residence 22,961.29 22,961 Braintree Partridge Residence 22,961.29 22,961 Braintree Partridge Residence 22,766.82 22,766 Brandon Brandon Inn 36,113.71 36,113 Brandon Brandon Town Hall 1,950.04 1,950 Brandon Brandon Town Offices 10,822.58 10,822 Brandon Fulgenzi Property 7,236.40 7,236 Brattleboro Brattleboro Meroial Hospit	Bethel	Herbst Residence	112.50			112.50
Bolton Lawrence Residence 4,142.55 4,142.55 Bolton Smille Elem School 14,473.32 14,473 Bradford ARC Mechanical Contractors 7,923.75 7,923 Bradford Clark Residence 5,739.00 5,739.00 Bradford Former Whites Milking Company 31,107.58 31,107 Bradford Merry Meadow Farm 6,698.49 6,698 Bradford Peavey Apartment House 55,906.33 55,906.33 Braintree Ferris Residence 22,961.29 22,961.29 Braintree Ferris Residence 22,961.29 22,961.29 Braintree Partiridge Residence 1,023.30 1,023 Braintree Pearlinge Residence 22,766.82 22,766.82 22,766.82 Brandon Brandon Inn 36,113.71 36,113 36,113 36,113 36,113 36,113 36,113 36,113 36,113 36,113 36,113 36,113 36,113 36,113 36,113 36,113 36,113 36,113 36,113 36,11						3,860.00
Bolton Smilie Elem School 14,473.32 14,473 Bradford ARC Mechanical Contractors 7,923.75 7,923 Bradford Clark Residence 5,739.00 5,739 Bradford Former Whites Milking Company 31,107.58 31,107 Bradford Merry Meadow Farm 6,698.49 6,698 Bradford Peavey Apartment House 55,906.33 55,906 Braintree Ferris Residence 22,961.29 22,961 Braintree Partridge Residence 1,023.30 1,023 Braintree Partridge Residence 22,766.82 22,766 Brandon Brandon Inn 36,113.71 36,113.71 Brandon Brandon Town Hall 1,950.04 1,950 Brandon Brandon Town Offices 10,822.58 10,822 Brandon Fulgenzi Property 7,236.40 7,236 Brattleboro Brattleboro Memorial Hospital 8,070.11 8,070 Brattleboro Brattleboro Memorial Hospital 8,070.11 8,070 Brattleboro						2,522.66
Bradford ARC Mechanical Contractors 7,923.75 7,923.75 Bradford Clark Residence 5,739.00 5,739 Bradford Former Whites Milking Company 31,107.58 31,107.58 Bradford Merry Meadow Farm 6,698.49 6,698 Bradford Peavey Apartment House 55,906.33 55,906 Braintree Ferris Residence 22,961.29 22,961 Braintree Partridge Residence 1,023.30 1,023 Braintree Residence 22,766.82 22,766 Brandon Brandon Inn 36,113.71 36,113 Brandon Brandon Town Hall 1,950.04 1,952 Brandon Brandon Town Offices 10,822.58 10,822 Brandon Fulgenzi Property 7,236.40 7,236 Brandon Pomainville Residence 1,559.35 1,559 Brattleboro Braden Residence 19,621.32 19,621 Brattleboro Brattleboro Memorial Hospital 8,070.11 8,070 Brattleboro Emerso						4,142.55
Bradford Clark Residence 5,739.00 5,739 Bradford Former Whites Milking Company 31,107.58 31,107.58 Bradford Merry Meadow Farm 6,698.49 6,698 Bradford Peavey Apartment House 55,906.33 55,906 Braintree Ferris Residence 22,961.29 22,961 Braintree Partidge Residence 1,023.30 1,023 Braintree Residence 22,766.82 22,766 Brandon Brandon Inn 36,113.71 36,113 Brandon Brandon Town Hall 1,950.04 1,950 Brandon Brandon Town Offices 10,822.58 10,822 Brandon Euber Residence 9,293.00 9,293 Brandon Fulgenzi Property 7,236.40 7,236 Brandon Pomainwille Residence 1,559.35 1,559 Brattleboro Braden Residence 19,621.32 19,621 Brattleboro Brattleboro Memorial Hospital 8,070.11 8,070 Brattleboro Emisson Realty						
Bradford Former Whites Milking Company 31,107.58 31,107 Bradford Merry Meadow Farm 6,698.49 6,698 Bradford Peavey Apartment House 55,906.33 55,906 Braintree Ferris Residence 22,961.29 22,961 Braintree Partridge Residence 1,023.30 1,023 Braintree Residence 22,766.82 22,766 Brandon Brandon Inn 36,113.71 36,113 Brandon Brandon Town Hall 1,950.04 1,950.04 Brandon Brandon Town Offices 10,822.58 10,822 Brandon Euber Residence 9,293.00 9,293 Brandon Fulgerzi Property 7,236.40 7,236 Brandon Pomainville Residence 19,591.32 1,559.35 Brattleboro Braden Residence 19,621.32 19,621 Brattleboro Brattleboro Memorial Hospital 8,070.11 8,070 Brattleboro Elinski Residence 7,515.61 7,515 Brattleboro Emerson Real						5,739.00
Bradford Merry Meadow Farm 6,698.49 6,698 Bradford Peavey Apartment House 55,906.33 55,906 Braintree Ferris Residence 22,961.29 22,961 Braintree Partridge Residence 1,023.30 1,023 Braintree Residence 22,766.82 22,766 Brandon Brandon Inn 36,113.71 36,113 Brandon Brandon Town Hall 1,950.04 1,950 Brandon Brandon Town Offices 10,822.58 10,822 Brandon Euber Residence 9,293.00 9,293 Brandon Fulgenzi Property 7,236.40 7,236 Brattleboro Brattleboro Brattleboro Brattleboro Memorial Hospital 8,070.11 8,070 Brattleboro Elinski Residence 10,650.51 10,650 Brattleboro Emerson Realty 7,197.26 7,197 Brattleboro Emerson Realty 7,197.26 7,197 Brattleboro Karen Roberts Residence 4,778 8,750.43 4,778 <th></th> <th></th> <th>•</th> <th></th> <th></th> <th>31,107.58</th>			•			31,107.58
Braintree Ferris Residence 22,961.29 22,961 Braintree Partridge Residence 1,023.30 1,023 Braintree Residence 22,766.82 22,766 Brandon Brandon Inn 36,113.71 36,113 Brandon Brandon Town Hall 1,950.04 1,950 Brandon Brandon Town Offices 10,822.58 10,822 Brandon Euber Residence 9,293.00 9,293 Brandon Fulgenzi Property 7,236.40 7,236 Brattleboro Braden Residence 1,559.35 1,559 Brattleboro Brattleboro Memorial Hospital 8,070.11 8,070.11 Brattleboro Cole Residence 10,650.51 10,650 Brattleboro Elinski Residence 7,515.61 7,515 Brattleboro Emerson Realty 7,197.26 7,197 Brattleboro Harris Ave 9,554.31 9,554 Brattleboro Karen Roberts Residence 4,778.86 4,778.86 Brattleboro Kresges Auto 1,		Merry Meadow Farm				6,698.49
Braintree Partridge Residence 1,023.30 1,023 Braintree Residence 22,766.82 22,766 Brandon Brandon Inn 36,113.71 36,113 Brandon Brandon Town Hall 1,950.04 1,950 Brandon Brandon Town Offices 10,822.58 10,822 Brandon Euber Residence 9,293.00 9,293 Brandon Fulgenzi Property 7,236.40 7,236 Brandon Pomainville Residence 1,559.35 1,559 Brattleboro Braden Residence 19,621.32 19,621 Brattleboro Brattleboro Memorial Hospital 8,070.11 8,070 Brattleboro Cole Residence 10,650.51 10,650 Brattleboro Elinski Residence 7,515.61 7,515 Brattleboro Emerson Realty 7,197.26 7,197 Brattleboro Harris Ave 9,554.31 9,554 Brattleboro Harrison Residence 4,778.86 4,778 Brattleboro Karen Roberts Residence <th< th=""><th></th><th></th><th></th><th></th><th></th><th>55,906.33</th></th<>						55,906.33
Braintree Residence 22,766.82 22,766 Brandon Brandon Inn 36,113.71 36,113 Brandon Brandon Town Hall 1,950.04 1,950 Brandon Brandon Town Offices 10,822.58 10,822 Brandon Euber Residence 9,293.00 9,293 Brandon Fulgenzi Property 7,236.40 7,236.40 Brandon Pomainville Residence 1,559.35 1,559 Brattleboro Braden Residence 19,621.32 19,621 Brattleboro Brattleboro Memorial Hospital 8,070.11 8,070 Brattleboro Cole Residence 10,650.51 10,650 Brattleboro Elinski Residence 7,515.61 7,515 Brattleboro Harris Ave 9,554.31 9,554.31 9,554.31 Brattleboro Harrison Residence 4,778.86 4,778 Brattleboro Karen Roberts Residence 3,320.43 3,320 Brattleboro Kresges Auto 1,300.10 1,300.10			•			22,961.29
Brandon Brandon Inn 36,113.71 36,113 Brandon Brandon Town Hall 1,950.04 1,950 Brandon Brandon Town Offices 10,822.58 10,822 Brandon Euber Residence 9,293.00 9,293 Brandon Fulgenzi Property 7,236.40 7,236 Brandon Pomainville Residence 1,559.35 1,559 Brattleboro Braden Residence 19,621.32 19,621 Brattleboro Brattleboro Memorial Hospital 8,070.11 8,070 Brattleboro Cole Residence 10,650.51 10,650.51 10,650.51 Brattleboro Elinski Residence 7,515.61 7,515 Brattleboro Emerson Realty 7,197.26 7,197 Brattleboro Harrison Residence 4,778.86 4,778 Brattleboro Karen Roberts Residence 3,320.43 3,320 Brattleboro Kresges Auto 1,300.10 1,300.10		5				1,023.30 22 766 82
Brandon Brandon Town Hall 1,950.04 1,950 Brandon Brandon Town Offices 10,822.58 10,822 Brandon Euber Residence 9,293.00 9,293 Brandon Fulgenzi Property 7,236.40 7,236 Brandon Pomainville Residence 1,559.35 1,559 Brattleboro Braden Residence 19,621.32 19,621 Brattleboro Brattleboro Memorial Hospital 8,070.11 8,070 Brattleboro Cole Residence 10,650.51 10,650 Brattleboro Elinski Residence 7,515.61 7,515 Brattleboro Emerson Realty 7,197.26 7,197 Brattleboro Harris Ave 9,554.31 9,554 Brattleboro Harrison Residence 4,778.86 4,778 Brattleboro Karen Roberts Residence 3,320.43 3,320 Brattleboro Kresges Auto 1,300.10 1,300.10			•			36,113.71
Brandon Brandon Town Offices 10,822.58 10,822 Brandon Euber Residence 9,293.00 9,293 Brandon Fulgenzi Property 7,236.40 7,236 Brandon Pomainville Residence 1,559.35 1,559 Brattleboro Braden Residence 19,621.32 19,621 Brattleboro Brattleboro Memorial Hospital 8,070.11 8,070 Brattleboro Cole Residence 10,650.51 10,650 Brattleboro Elinski Residence 7,515.61 7,515 Brattleboro Emerson Realty 7,197.26 7,197 Brattleboro Harris Ave 9,554.31 9,554 Brattleboro Harrison Residence 4,778.86 4,778 Brattleboro Karen Roberts Residence 3,320.43 3,320 Brattleboro Kresges Auto 1,300.10 1,300.			•			1,950.04
Brandon Fulgenzi Property 7,236.40 7,236 Brandon Pomainville Residence 1,559.35 1,559 Brattleboro Braden Residence 19,621.32 19,621 Brattleboro Brattleboro Memorial Hospital 8,070.11 8,070 Brattleboro Cole Residence 10,650.51 10,650 Brattleboro Elinski Residence 7,515.61 7,515 Brattleboro Emerson Realty 7,197.26 7,197 Brattleboro Harris Ave 9,554.31 9,554 Brattleboro Harrison Residence 4,778.86 4,778 Brattleboro Karen Roberts Residence 3,320.43 3,320 Brattleboro Kresges Auto 1,300.10 1,300						10,822.58
Brandon Pomainville Residence 1,559.35 1,559 Brattleboro Braden Residence 19,621.32 19,621 Brattleboro Brattleboro Memorial Hospital 8,070.11 8,070 Brattleboro Cole Residence 10,650.51 10,650 Brattleboro Elinski Residence 7,515.61 7,515 Brattleboro Emerson Realty 7,197.26 7,197 Brattleboro Harris Ave 9,554.31 9,554 Brattleboro Harrison Residence 4,778 4,778 Brattleboro Karen Roberts Residence 3,320.43 3,320 Brattleboro Kresges Auto 1,300.10 1,300						9,293.00
Brattleboro Braden Residence 19,621.32 19,621 Brattleboro Brattleboro Memorial Hospital 8,070.11 8,070 Brattleboro Cole Residence 10,650.51 10,650 Brattleboro Elinski Residence 7,515.61 7,515 Brattleboro Emerson Realty 7,197.26 7,197 Brattleboro Harris Ave 9,554.31 9,554 Brattleboro Harrison Residence 4,778.86 4,778 Brattleboro Karen Roberts Residence 3,320.43 3,320 Brattleboro Kresges Auto 1,300.10 1,300		. ,				7,236.40
Brattleboro Brattleboro Memorial Hospital 8,070.11 8,070 Brattleboro Cole Residence 10,650.51 10,650 Brattleboro Elinski Residence 7,515.61 7,515 Brattleboro Emerson Realty 7,197.26 7,197 Brattleboro Harris Ave 9,554.31 9,554 Brattleboro Harrison Residence 4,778.86 4,778 Brattleboro Karen Roberts Residence 3,320.43 3,320 Brattleboro Kresges Auto 1,300.10 1,300			•			1,559.35
Brattleboro Cole Residence 10,650.51 10,650 Brattleboro Elinski Residence 7,515.61 7,515 Brattleboro Emerson Realty 7,197.26 7,197 Brattleboro Harris Ave 9,554.31 9,554 Brattleboro Harrison Residence 4,778.86 4,778 Brattleboro Karen Roberts Residence 3,320.43 3,320 Brattleboro Kresges Auto 1,300.10 1,300						19,621.32 8,070.11
Brattleboro Elinski Residence 7,515.61 7,515 Brattleboro Emerson Realty 7,197.26 7,197 Brattleboro Harris Ave 9,554.31 9,554 Brattleboro Harrison Residence 4,778.86 4,778 Brattleboro Karen Roberts Residence 3,320.43 3,320 Brattleboro Kresges Auto 1,300.10 1,300		·				10,650.51
Brattleboro Emerson Realty 7,197.26 7,197 Brattleboro Harris Ave 9,554.31 9,554 Brattleboro Harrison Residence 4,778.86 4,778 Brattleboro Karen Roberts Residence 3,320.43 3,320 Brattleboro Kresges Auto 1,300.10 1,300						7,515.61
Brattleboro Harrison Residence 4,778.86 4,778 Brattleboro Karen Roberts Residence 3,320.43 3,320 Brattleboro Kresges Auto 1,300.10 1,300						7,197.26
Brattleboro Karen Roberts Residence 3,320.43 3,320 Brattleboro Kresges Auto 1,300.10 1,300						9,554.31
Brattleboro Kresges Auto 1,300.10 1,300						4,778.86
· · · · · · · · · · · · · · · · · · ·						3,320.43
Diaties in indiget in the state of the state		9				1,300.10 8 976 71
	Dialliebuiu	wajer Nesidence	0,310.11			0,970.71

ite Location	PCF Site Name	Remediation	UST Loans	AST Assistance	UST Assistance	Total
Brattleboro	Manning Residence	3,148.7				3,148
Brattleboro	McNary Residence	2,478.6				2,478
Brattleboro	Milkey Residence	9,183.7				9,183
Brattleboro	Mobil-Putney Rd	3,310.3				3,310
Brattleboro	Murphy Property	6,201.3				6,201
Brattleboro	Nason Residence	6,075.9				6,075
Brattleboro	Putnam Rehata Regidence	7,880.2				7,880
Brattleboro Brattleboro	Roberts Residence Steve Macie Residence	1,923.2 1,737.4				1,923 1,737
Brattleboro	Thomas St John Property	5,362.8				5,362
Brattleboro	Valente Residence	13,893.3				13,893
Brattleboro	Ward Residence	2,329.6				2,329
Brattleboro	Winter Residence	3,661.8				3,661
Brattleboro	WKVT Radio	10,665.9				10,665
Brattleboro	Worden Residence	1,391.9				1,391
Bridgewater	Back Behind Saloon	23,935.3				23,935
Bridgewater	Bridgewater Elem Sch.	20,486.5				20,486
Bridgewater	Pearson Property	25,529.5	1			25,529
Bridport	Champlain Orchards	23,391.8	6			23,391
Bridport	Hobday Residence	21,955.1				21,955
Bridport .	Pratt Residence	22,585.1	3			22,585
Bridport	Suprenant Residence	3,966.0	6			3,966
Brighton	Brighton Garage	1,977.1	6			1,977
Brighton	Brighton Town Hall	39,126.0				39,126
Bristol	Allen Residence	12,810.3	1			12,810
Bristol	Labell Property	128.9				128
Bristol	Ramsey Residence	3,579.7	9			3,579
Bristol	Sargent Residence	15,996.8				15,996
Brookfield	Allen Residence	16,111.2				16,111
Brookfield	Cheney Residence	8,128.3				8,128
Brookfield	Goodale Property	11,937.2				11,937
Brookfield	Hammond Residence	2,098.0				2,098
Brookline	Patton Residence	2,638.6				2,638
Brownington	Farrington Residence	12,159.8				12,159
Brownington	Moore-Lampher Residence	19,654.0				19,654
Burke	Burke Mountain Academy	5,092.4				5,092
Burke	Palank Residence	1,155.5				1,155
Burke Burke	Silvius Residence Wooster Residence	2,585.6				2,585
Burlington	266 Champlain St	7,535.0 22,040.2				7,535 22,040
Burlington	Adams Greenblatt Residence	2,075.8				2,040
Burlington	Apt Building - Anne Keenan Property	4,307.4				4,307
Burlington	Ben Franklin/Seaway Car Wash	6,748.9				6,748
Burlington	Brace Residence	2,522.9				2,522
Burlington	Burlington Grocery	2,652.3				2,652
Burlington	Burlington Public Works Garage	5,156.3				5,156
Burlington	Cannon Residence	3,490.0				3,490
Burlington	Champlain College - Pearl Annex	69,192.0				69,192
Burlington	Cheney Residence	4,304.0				4,304
Burlington	Chittenden Cty Courthouse	27,441.6				27,441
Burlington	Converse House	6,558.1				6,558
Burlington	Corran Property	4,747.4				4,747
Burlington	Cullins Property	14,119.9	5			14,119
Burlington	Daly Residence	1,435.4	0			1,435
Burlington	Delta Psi Corp	1,171.5	2			1,171
Burlington	Dirmaier Residence	21,805.8				21,805
Burlington	Does Residence	15,759.1				15,759
Burlington	EB Taft School	14,913.9				14,913
Burlington	Forbes Residence	8,452.8				8,452
Burlington	Gillman Property	3,382.2				3,382
Burlington	Greenblott Residence	2,716.2				2,716
Burlington	Hemley Residence	9,396.2				9,396
Burlington	Hoehn Residence	4,362.9				4,362
Burlington	Kathy Fletcher Residence	5,856.3				5,856
Burlington	Lloyd Residence	3,858.4				3,858
Burlington	Marzewski Residence	13,345.1				13,345
Burlington	Maynard Auto Supply	4,805.8				4,805
Zurlinaton	McNeil Generating Station	14,115.3	0			14,115
Burlington Burlington	Montstream Residence	3,485.0	_			3,485

Site Location	PCF Site Name	Remediation	UST Loans	AST Assistance	UST Assistance	Total
Burlington	Morrissey Tank	7,317.53				7,317.53
Burlington	Murphy Residence	3,789.15				3,789.15
Burlington	Mussen Property	3,969.50	1			3,969.50
Burlington	Noyes Automotive	6,384.94				6,384.94
Burlington	O'Connor Residence	13,318.95	i			13,318.95
Burlington	Persis Worrall Residence	306.50				306.50
Burlington	Rajewski Residence	330.99	1			330.99
Burlington	Root Residence	8,215.00				8,215.00
Burlington	Steele Residence	5,510.52				5,510.52
Burlington	Sullivan Residence	3,610.29				3,610.29
Burlington	Swish Facility	11,645.10				11,645.10
Burlington	Tamarack Automotive	18,899.53				18,899.53
Burlington	Tierney Property	14,051.64				14,051.64
Burlington	VT Railway	1,433.91				1,433.91
Burlington	Westwind Cono Association	7,438.88				7,438.88
Burlington	Gottesman Residence	4,822.96				4,822.96
Burlington	Fortune Residence	2,095.40				2,095.40
Cabot	Cabot Garage	23,223.00				23,223.00
Cabot	Christensen Residence	18,937.87				18,937.87
Cabot	Ed Cruz Residence	5,598.75				5,598.75
Cabot	Jones Residence	25,000.00				25,000.00
Cabot	United Church of Cabot	43,025.70				43,025.70
Calais	Collins Residence	10,833.12				10,833.12
Calais	Fellows Property	4,130.46				4,130.46
Calais	Sheldon Residence	17,910.84				17,910.84
Cambridge	Bardusk Residence	13,117.36				13,117.36
Cambridge	Bechtoldt Residence	18,544.60				18,544.60
Cambridge	Bell-gates Lumber Company	22,193.55				22,193.55
Cambridge	Drinkwine Residence	14,950.31				14,950.31
Cambridge	former Bryan Family Foundation	2,336.04				2,336.04
Cambridge	Hobbs Residence	14,862.38				14,862.38
Cambridge	Jones Residence	670.00				670.00
Cambridge	Miller Residence	24,515.19				24,515.19
Cambridge	Raymond Residence	16,527.29				16,527.29
Cambridge	Robarge Residence	24,744.65				24,744.65
Canaan	Blessed Virgin Mary Rectory	12,815.57				12,815.57
Canaan	Fitch Residence	4,617.52				4,617.52
Castleton	Bamforth Residence	10,202.44				10,202.44
Castleton	Diehl Residence	3,430.26				3,430.26
Castleton	Howe Residence	19,474.71				19,474.71
Castleton	Mike George	15,269.63				15,269.63
Castleton	Rehlen Property	9,398.63				9,398.63
Cavendish	Blanchard Residence	2,102.50				2,102.50
Cavendish	Sandy Colbeth Residence	23,328.17				23,328.17
Charlotte	Abbott Property	3,527.55				3,527.55
Charlotte	Boden Residence	3,477.81				3,477.81
Charlotte	Byrne Residence	1,262.20				1,262.20
Charlotte	Charlotte Masonic Lodge	6,891.08				6,891.08
	Dion Residence	12,941.02				12,941.02 11,254.38
Charlotte Charlotte	Callic Pacidance	11 054 00				
Charlotte	Gellis Residence	11,254.38				
Charlotte Charlotte	Hollier Residence	4,820.57				4,820.57
Charlotte Charlotte Charlotte	Hollier Residence Inn at Charlotte	4,820.57 16,308.27				4,820.57 16,308.27
Charlotte Charlotte Charlotte Charlotte	Hollier Residence Inn at Charlotte Kehoe Residence	4,820.57 16,308.27 9,778.33				4,820.57 16,308.27 9,778.33
Charlotte Charlotte Charlotte Charlotte Charlotte	Hollier Residence Inn at Charlotte Kehoe Residence Michaud Residence	4,820.57 16,308.27 9,778.33 26,762.34				4,820.57 16,308.27 9,778.33 26,762.34
Charlotte Charlotte Charlotte Charlotte Charlotte Charlotte Charlotte	Hollier Residence Inn at Charlotte Kehoe Residence Michaud Residence Plouffe Farm	4,820.57 16,308.27 9,778.33 26,762.34 7,207.15				4,820.57 16,308.27 9,778.33 26,762.34 7,207.15
Charlotte Charlotte Charlotte Charlotte Charlotte Charlotte Charlotte Charlotte	Hollier Residence Inn at Charlotte Kehoe Residence Michaud Residence Plouffe Farm Seeley Residence	4,820.57 16,308.27 9,778.33 26,762.34 7,207.15 1,991.42				4,820.57 16,308.27 9,778.33 26,762.34 7,207.15 1,991.42
Charlotte Charlotte Charlotte Charlotte Charlotte Charlotte Charlotte Charlotte Charlotte	Hollier Residence Inn at Charlotte Kehoe Residence Michaud Residence Plouffe Farm Seeley Residence Sheuer Property	4,820.57 16,308.27 9,778.33 26,762.34 7,207.15 1,991.42 2,581.05				4,820.57 16,308.27 9,778.33 26,762.34 7,207.15 1,991.42 2,581.05
Charlotte	Hollier Residence Inn at Charlotte Kehoe Residence Michaud Residence Plouffe Farm Seeley Residence Sheuer Property St. Clair Group Property	4,820.57 16,308.27 9,778.33 26,762.34 7,207.15 1,991.42 2,581.05 14,180.35				4,820.57 16,308.27 9,778.33 26,762.34 7,207.15 1,991.42 2,581.05 14,180.35
Charlotte	Hollier Residence Inn at Charlotte Kehoe Residence Michaud Residence Plouffe Farm Seeley Residence Sheuer Property St. Clair Group Property Wark Property	4,820.57 16,308.27 9,778.33 26,762.34 7,207.15 1,991.42 2,581.05 14,180.35 25,000.50				4,820.57 16,308.27 9,778.33 26,762.34 7,207.15 1,991.42 2,581.05 14,180.35 25,000.50
Charlotte	Hollier Residence Inn at Charlotte Kehoe Residence Michaud Residence Plouffe Farm Seeley Residence Sheuer Property St. Clair Group Property Wark Property Woodruff Residence	4,820.57 16,308.27 9,778.33 26,762.34 7,207.15 1,991.42 2,581.05 14,180.35 25,000.50 3,586.77				4,820.57 16,308.27 9,778.33 26,762.34 7,207.15 1,991.42 2,581.05 14,180.35 25,000.50 3,586.77
Charlotte	Hollier Residence Inn at Charlotte Kehoe Residence Michaud Residence Plouffe Farm Seeley Residence Sheuer Property St. Clair Group Property Wark Property Woodruff Residence Zilco Residence	4,820.57 16,308.27 9,778.33 26,762.34 7,207.15 1,991.42 2,581.05 14,180.35 25,000.50 3,586.77				4,820.57 16,308.27 9,778.33 26,762.34 7,207.15 1,991.2 2,581.05 14,180.35 25,000.50 3,586.77 13,790.71
Charlotte	Hollier Residence Inn at Charlotte Kehoe Residence Michaud Residence Plouffe Farm Seeley Residence Sheuer Property St. Clair Group Property Wark Property Woodruff Residence Zilco Residence Chutter Residence	4,820.57 16,308.27 9,778.33 26,762.34 7,207.15 1,991.42 2,581.05 14,180.35 25,000.50 3,586.77 13,790.71 5,680.10				4,820.57 16,308.27 9,778.33 26,762.34 7,207.15 1,991.42 2,581.05 14,180.35 25,000.50 3,586.77 13,790.71 5,680.10
Charlotte	Hollier Residence Inn at Charlotte Kehoe Residence Michaud Residence Plouffe Farm Seeley Residence Sheuer Property St. Clair Group Property Wark Property Woodruff Residence Zilco Residence Chutter Residence Chelsea Animal Hospital	4,820.57 16,308.27 9,778.33 26,762.34 7,207.15 1,991.42 2,581.05 14,180.35 25,000.50 3,586.77 13,790.71 5,680.10 4,287.95				4,820.57 16,308.27 9,778.33 26,762.34 7,207.15 1,991.42 2,581.05 14,180.35 25,000.50 3,586.77 13,790.71 5,680.10 4,287.95
Charlotte	Hollier Residence Inn at Charlotte Kehoe Residence Michaud Residence Plouffe Farm Seeley Residence Sheuer Property St. Clair Group Property Wark Property Woodruff Residence Zilco Residence Chutter Residence Chelsea Animal Hospital Sloan Estate	4,820.57 16,308.27 9,778.33 26,762.34 7,207.15 1,991.42 2,581.05 14,180.35 25,000.50 3,586.77 13,790.71 5,680.10 4,287.95 5,725.02				4,820.57 16,308.27 9,778.33 26,762.34 7,207.15 1,991.42 2,581.05 14,180.35 25,000.50 3,586.77 13,790.71 5,680.10 4,287.95 5,725.02
Charlotte Chelsea Chelsea Chester	Hollier Residence Inn at Charlotte Kehoe Residence Michaud Residence Plouffe Farm Seeley Residence Sheuer Property St. Clair Group Property Wark Property Woodruff Residence Zilco Residence Chutter Residence Chelsea Animal Hospital Sloan Estate AOT Right-of-Way	4,820.57 16,308.27 9,778.33 26,762.34 7,207.15 1,991.42 2,581.05 14,180.35 25,000.50 3,586.77 13,790.71 5,680.10 4,287.95 5,725.02				4,820.57 16,308.27 9,778.33 26,762.34 7,207.15 1,991.42 2,581.05 14,180.35 25,000.50 3,586.77 13,790.71 5,680.10 4,287.95 5,725.02 1,115.82
Charlotte Chelsea Chelsea Chester Chester	Hollier Residence Inn at Charlotte Kehoe Residence Michaud Residence Plouffe Farm Seeley Residence Sheuer Property St. Clair Group Property Wark Property Woodruff Residence Zilco Residence Chutter Residence Chelsea Animal Hospital Sloan Estate AOT Right-of-Way Batchelder Apartments	4,820.57 16,308.27 9,778.33 26,762.34 7,207.15 1,991.42 2,581.05 14,180.35 25,000.50 3,586.77 13,790.71 5,680.10 4,287.95 5,725.02 1,115.82 20,317.45				4,820.57 16,308.27 9,778.33 26,762.34 7,207.15 1,991.42 2,581.05 14,180.35 25,000.50 3,586.77 13,790.71 5,680.10 4,287.95 5,725.02 1,115.82
Charlotte Chelsea Chelsea Chelsea Chester Chester	Hollier Residence Inn at Charlotte Kehoe Residence Michaud Residence Plouffe Farm Seeley Residence Sheuer Property St. Clair Group Property Wark Property Woodruff Residence Zilco Residence Chutter Residence Chelsea Animal Hospital Sloan Estate AOT Right-of-Way Batchelder Apartments Bennett Residence	4,820.57 16,308.27 9,778.33 26,762.34 7,207.15 1,991.42 2,581.05 14,180.35 25,000.50 3,586.77 13,790.71 5,680.10 4,287.95 5,725.02 1,115.82 20,317.45				4,820.57 16,308.27 9,778.33 26,762.34 7,207.15 1,991.42 2,581.05 14,180.35 25,000.50 3,586.77 13,790.71 5,680.10 4,287.95 5,725.02 1,115.82 20,317.45 22,781.26
Charlotte Chelsea Chelsea Chester Chester	Hollier Residence Inn at Charlotte Kehoe Residence Michaud Residence Plouffe Farm Seeley Residence Sheuer Property St. Clair Group Property Wark Property Woodruff Residence Zilco Residence Chutter Residence Chelsea Animal Hospital Sloan Estate AOT Right-of-Way Batchelder Apartments	4,820.57 16,308.27 9,778.33 26,762.34 7,207.15 1,991.42 2,581.05 14,180.35 25,000.50 3,586.77 13,790.71 5,680.10 4,287.95 5,725.02 1,115.82 20,317.45				4,820.57 16,308.27 9,778.33 26,762.34 7,207.15 1,991.42 2,581.05 14,180.35 25,000.50 3,586.77 13,790.71 5,680.10 4,287.95 5,725.02 1,115.82

Site Location	PCF Site Name	Remediation	UST Loans	AST Assistance	UST Assistance	Total
Chester	Gagnon Kerosene Spill	20,111.69				20,111.69
Chester	Hoyt Residence	3,389.96				3,389.96
Chester	Rockingham Vet Clinic	2,407.20				2,407.20
Chester	Stoddard	14,738.39				14,738.39
Chester	Stone Residence	4,189.33				4,189.33
Chester	Swisher Residence	24,981.34				24,981.3
Chester Chester	Vermont Foam Weiss Residence	0.00				0.00
Chester	Weiss Residence Winnicki Residence	4,639.90 13,733.33				4,639.9 13,733.3
Chittenden	Bassett/Wheeler Mobil Home	18,023.30				18,023.3
Chittenden	Frey Residence	10,624.14				10,624.14
Clarendon	Billings Property	5.240.79				5,240.7
Clarendon	Booth Residence	14,485.19				14,485.1
Clarendon	Columbia Air Svcs	11,000.00				11,000.0
Clarendon	Craig Billings Property	17,904.79				17,904.7
Clarendon	former Texaco Station	500.00				500.0
Colchester	Agway UST	11,926.86				11,926.80
Colchester	Baraw Property	2,961.73				2,961.7
Colchester	Bernie Stone Residence	21,689.33				21,689.3
Colchester	Bombard Residence	589.60				589.6
Colchester	Bryan Residence	3,412.24				3,412.2
Colchester	Chamberlain Property	24,989.39				24,989.3
Colchester	Cooper UST	6,633.06				6,633.0
Colchester	Forant Residence	14,568.64				14,568.6
Colchester	former Ryder Residence	476.50				476.5
Colchester	Gail Bissonette	13,054.40				13,054.4
Colchester	Leggett Rental Housing	3,809.97				3,809.9
Colchester	Marble Island Resort	4,236.05				4,236.0
Colchester	Marcoux-Norton Residence	21,214.79				21,214.7
Colchester	McGurn Residence	24,929.24				24,929.2
Colchester	Nichols Property	9,474.95				9,474.9
Colchester	R. Stone Residence	4,230.61				4,230.6
Colchester	St Michaels College - Joyce Hall	4,641.87				4,641.87
Concord	Concord Schools	1,388.74				1,388.74
Concord	Morris Residence	21,375.56				21,375.56
Concord	Poulin Residence	6,234.88				6,234.88
Concord	Spencer Property	3,802.80				3,802.80
Concord Concord	Sussman Residence Charlotte Health Residence	8,710.28				8,710.28
Corinth	Corinth Town Hall	7,716.83 8,023.65				7,716.83 8,023.65
Cornwall	Fuller Residence	12,732.53				12,732.5
Cornwall	Liljestrand Residence	5,139.14				5,139.14
Cornwall	Whittemore Residence	4,559.76				4,559.76
Coventry	Chrystal Leclerc Residence	15,197.91				15,197.9
Craftsbury	Cleveland Residence	12,691.76				12,691.76
Craftsbury	Young Farm	131.32				131.32
Danby	Hogle Residence	4,436.80				4,436.80
Danby	Master Property	95,975.08				95,975.0
Danville	Danville School	29,856.59				29,856.5
Danville	Mitchell Residence	13,794.24				13,794.24
Danville	Pelletier Residence	22,846.01				22,846.0
Danville	Vance Residence	2,969.29				2,969.29
Derby	Bryers Residence	5,554.84				5,554.84
Derby	Citizens Utilities Pine Hill Warehouse	1,400.46				1,400.4
Derby	Derby Spill	9,701.46				9,701.4
Derby	Fred's Plumbing & Heating	7,222.07				7,222.0
Derby	Holland Elem School	20,036.96				20,036.9
Derby	Jenness Residence	5,597.20				5,597.2
Derby	Joyal Residence	5,625.34				5,625.3
Derby	Marsh Residence	253,655.32				253,655.3
Derby	North Country Engineering	1,119.43				1,119.4
Derby	Place Residence	31,307.85				31,307.8
Derby	Spates Residence	8,450.21				8,450.2
Derby	Taylor-Moore Residence	4,303.18				4,303.1
Derby	William Judd	1,519.30				1,519.30
Dorset	Dorset Village Apts	6,470.61				6,470.6
Dorset	Heaney UST	5,832.20				5,832.20
Dorset	Roberts Property	1,666.62				1,666.62
Dover	Alpine Traders	6,390.55				6,390.55

e Location	PCF Site Name	Remediation UST Loans	AST Assistance UST Assistance	
over	Andirons Lodge	19,325.33		19,325.3
over	Billhimer Residence	2,594.00		2,594.0
over	Deerhill Inn	10,183.80		10,183.8
over	Ettlinger Property	17,460.95		17,460.9
over	Gagliardi Residence	8,827.38		8,827.3
over	Moulton Residence	19,795.17		19,795.
over	North Branch Condominiums	13,247.70		13,247.
over	Trail/Pedestrian Bridge	19,216.95		19,216.
over	United Reform Church	19,409.43		19,409.
over	West Dover Inn	4,695.74		4,695.
ummerston	AOT Dummerston	130.00		130.
ummerston	_Blakeson Residence	18,301.89		18,301.
uxbury	Hoare Residence	12,284.51		12,284.
uxbury	_Vicy Viens	20,875.22		20,875.
ast Haven	_Maple Street	4,406.45		4,406.
ast Montpelier	Goldman Property	12,932.49		12,932.
ast Montpelier	Goodall Residence	3,908.63		3,908.
len	Durivage Residence	24,743.47		24,743.
den	O'Hear Residence	25,000.00		25,000.
len	Schultz Residence	2,475.69		2,475
more	1630 Symonds Mill Rd	13,784.00		13,784
more	Black Residence	8,729.61		8,729
more	Leahy Residence	33,045.31		33,045
osburg	Bueso-Giffin Residence	2,293.00		2,293
nosburg	Enosburg Health Center	31,460.76		31,460
nosburg	Fiske Residence	997.00		997
nosburg	Gaylord Cory Estate	6,005.76		6,005
nosburg	Kevin Bellevue Residence	1,324.75		1,324
nosburg	Lauffer Residence	25,545.99		25,545
nosburg	Merchants Bank	7,942.44		7,942
osburg	Northwest Medical	13,699.60		13,699
osburg	Parkside Grill	11,774.34		11,774
sex	Beilstein Residence	11,917.85		11,917
sex	Building 620	278,768.22		278,768
sex	East Creek Condos	17,445.75		17,445
sex	Gaskins Residence	6,417.35		6,417
sex	Guilliani Residence	20,182.59		20,182
sex	Gunelic Property	12,824.35		12,824
sex	James Residence	5,309.03		5,309
ssex	Martin Residence	10,374.89		10,374
sex	McEwing Residence	3,058.48		3,058
sex	Miller Residence	2,943.60		2,943
sex	Mungeon Residence	21,102.42		21,102
sex	Parks Residence	3,862.16		3,862
sex	Peshkin Residence	25,000.00		25,000
sex	Rippa Residence	342.50		342
sex	Robinson Bulk	8,627.59		8,627
ssex	Rogers Residence	3,617.75		3,617
sex	Rome Residence	3,610.00		3,610
sex	Vtrans Towers Road	12,401.39		12,401
sex	Flex-A-Seal	19,113.99		19,113
ir Haven	Boyce Residence	20,291.25		20,291
ir Haven	Gates Residence	17,506.46		17,506
ir Haven	Lounder Residence	22,654.55		22,654
ir Haven	Noah McDermott Property	4,220.75		4,220
irfax	Beaudoin Property	25,370.39		25,370
irfax	Blakeney Property	6,900.60		6,900
irfax	Graves Residence	22,265.62		22,265
irfax	Pidgeon Residence	5,284.42		5,284
iirfax	Stowe Residence	8,178.33		8,178
iriax irfax	Thompson Residence			24,990
	Wimble Residence	24,990.99 14,856.16		
nirfax	_	14,856.16 3,717.64		14,856
airfield	Aiken Residence	3,717.64		3,717
airfield	Mary Cashman Property	6,930.43		6,930
airfield	Perrault Residence	21,411.90		21,411
airfield	St Patricks Church	19,789.36		19,789
airfield airfield	Tetreault Property Webb Residence	15,019.30 11,849.55		15,019 11,849

Site Location	PCF Site Name	Remediation UST Loans	AST Assistance	UST Assistance	Total
Fairlee	Chris Baine Property	7,961.81			7,961.81
Fairlee	Saladino Residence	4,270.70			4,270.70
Fayston Fayston	Benjamin Property Clark Residence	9,552.62 4,142.56			9,552.62 4,142.56
Fayston	Eurich Residence	3,513.85			3,513.85
Fayston	Garvis Residence	9,783.83			9,783.83
Fayston	Gerli Residence	10,668.40			10,668.40
Fayston	Jacobs Residence	7,510.25			7,510.25
Fayston	Mad River Glen Ski Area	4,713.18			4,713.18
Fayston	Parkerson Property	15,817.75			15,817.75
Fayston	Wallingford Property	4,415.89			4,415.89
Ferrisburg	Assembly of God Christian Center	5,107.52			5,107.52
Ferrisburg	Barbara Mckay	5,142.71			5,142.71
Ferrisburg	Former Brady Residence	11,146.90			11,146.90
Ferrisburg	Reivers Residence	11,034.36			11,034.36
Ferrisburg	Roberts Residence	8,305.51			8,305.51
Ferrisburg	Sutton Residence	2,967.68			2,967.68
Ferrisburg Fletcher	White Residence Fletcher Grange Hall	5,463.15 4,446.00			5,463.15 4,446.00
Franklin	Geraw Residence	2,376.65			2,376.65
Franklin	Johnson Residence	8,932.32			8,932.32
Franklin	Morin/Capsey Residence	5,569.85			5,569.85
Franklin	Pierce Farm	10,170.36			10,170.36
Franklin	Waite Property	18,070.85			18,070.85
Georgia	B & D Assoc Property	9,984.39			9,984.39
Georgia	Dean Residence	965.50			965.50
Georgia	East End Quick Stop	9,512.95			9,512.95
Georgia	George Town Garage	1,295.29			1,295.29
Georgia	Georgia School	39,309.05			39,309.05
Georgia	Pomerico Residence	10,000.69			10,000.69
Georgia	Residence	7,183.66			7,183.66
Glover	Former Brooks' Estate	6,838.96			6,838.96
Goshen	Goshen Town Offices	24,780.00			24,780.00
Grafton	Boswell Residence	10,621.72			10,621.72
Grafton	Conklin Property	9,010.46			9,010.46
Grafton Grand Isle	Thompson Residence Camp Mary Crest	25,049.20 6,630.50			25,049.20 6,630.50
Grand Isle	Kelley Residence	10,407.06			10,407.06
Grand Isle	Prouty Residence	6,433.05			6,433.05
Grand Isle	Robertson Residence	3,691.00			3,691.00
Grand Isle	Rosenberger Residence	4,230.93			4,230.93
Grand Isle	Seivwright Residence	9,774.27			9,774.27
Grand Isle	Shepard Residence	8,570.25			8,570.25
Grand Isle	Sievwright Residence	535.67			535.67
Grand Isle	St Josephs Church	9,458.75			9,458.75
Granville	Gertrude Harris Property	3,663.20			3,663.20
Greensboro	Freeman Residence	7,462.29			7,462.29
Greensboro	Goldbeg Apts	24,351.73			24,351.73
Greensboro	Utevsky Residence	8,329.01			8,329.01
Groton	Groton Fire Department	24,625.44			24,625.44
Guilford	Coolidge Cabins	11,657.50			11,657.50
Guilford	Garland Residence	1,461.31 8 603 28			1,461.31
Guilford Guilford	Garland Spill Trute Residence	8,603.28 6,725.69			8,603.28 6 725 60
Halifax	Trute Residence Hardgrove Residence	5,725.69 5,469.88			6,725.69 5,469.88
Hancock	Brown Residence	25,000.00			25,000.00
Hancock	Earl Long Residence	455.70			455.70
Hardwick	Bos Residence	730.75			730.75
Hardwick	Cady Residence	12,082.95			12,082.95
Hardwick	Fortune Property	12,836.81			12,836.81
Hardwick	Hardwick Treatment Fac.	4,368.79			4,368.79
Hardwick	Highland Hills Spill - 99034	3,946.01			3,946.01
Hardwick	Trudeau Residence	20,076.43			20,076.43
Hardwick	VSECU Property	21,578.16			21,578.16
Hardwick	Whipple Residence	2,503.86			2,503.86
Hardwick	Leach Residence/Donna Property	250.00			250.00
I I a male of a Is	Judkins Residence (Evergreen Manor)	22,497.73			22,497.73
Hardwick					
Hartford Hartford	Ann Greaney Residence Blodgett Supply	24,998.67 9,632.50			24,998.67 9,632.50

Site Location	PCF Site Name	Remediation UST Loans	AST Assistance	UST Assistance	
Hartford	Blood Residence	10,029.58			10,029.58
Hartford	Bucklin Residence	1,716.10			1,716.10
Hartford	Butler Property	8,196.38			8,196.38
Hartford	Calef Residence	15,809.26			15,809.26
Hartford	Campbell Residence	2,859.05			2,859.05
Hartford	Copping Residence	1,737.70			1,737.70
Hartford	Crazy APT Building	16,372.79			16,372.79
Hartford	Demers Residence	2,752.55			2,752.55
Hartford	Fellows Residence	3,846.60			3,846.60
Hartford	Former Hartford Woolen Mill	19,236.62			19,236.62
Hartford	Former Purcell Oil	286.25			286.25
Hartford	Gerlack Residence	6,827.70			6,827.70
Hartford Hartford	Gifford Residence	11,311.39			11,311.39
Hartford	Hayes Property Hodgdon Property	3,242.01 15,051.91			3,242.01 15,051.91
Hartford	Hodgdon Residence	10,949.72			10,949.72
Hartford	Leonard Residence	18,253.21			18,253.21
Hartford	Martaniuk Residence	3,616.95			3,616.95
Hartford	O'Brien Residence	1,187.00			1,187.00
Hartford	Pappas Residence	2,373.77			2,373.77
Hartford	Stall Residence	6,849.66			6,849.66
Hartford	Stone Residence	4,813.21			4,813.21
Hartford	Thibideau Property	31,030.30			31,030.30
Hartford	Ward Residence	26,895.36			26,895.36
Hartford	Weiser Rental Prop	4,485.38			4,485.38
Hartland	Alice White Residence	865.55			865.55
Hartland	Dicke Residence	3,986.00			3,986.00
Hartland	Hammond Property	3,652.15			3,652.15
Hartland	Hartland Spill	8,488.39			8,488.39
Hartland	Hartland Water Supplies	11.60			11.60
Hartland	Jayrox Residence	25,000.00			25,000.00
Hartland	North Hartland Community Church	4,951.72			4,951.72
Hartland	Riverbank of White River	0.00			0.00
Hartland	Summarsell Residence	11,473.50			11,473.50
Hartland	Varney Trucking	12,974.94			12,974.94
Highgate	Dexter Residence	21,437.68			21,437.68
Hinesburg	Ben's Sandwiches	1,195.26			1,195.26
Hinesburg	Bissonette Farm	13,374.17			13,374.17
Hinesburg	Blumen Residence	19,320.66			19,320.66
Hinesburg	Charland-Sweeney Residence	1,279.75			1,279.75
Hinesburg	Geraw Residence	21,091.08			21,091.08
Hinesburg	Habitat House	12,167.39			12,167.39
Hinesburg	Hancock Residence	4,023.40			4,023.40
Hinesburg	Hinesburg Elem School	50,368.58			50,368.58
Hinesburg	Iroquois Manufacturing	78.00			78.00
Hinesburg	Jackson Property	16,527.79			16,527.79
Hinesburg	Jackson Residence	11,143.30			11,143.30
Hinesburg	Konstanien Afanasyev Residence	26,082.76			26,082.76
Hinesburg	Morgante Residence	7,099.98			7,099.98
Hinesburg	Nosset Residence	11,929.92			11,929.92
Holland	Abdelnour Residence	9,921.60			9,921.60
Holland	Berry Residence	8,734.84			8,734.84
Hubbardton	Dartley Residential Property	7,720.55			7,720.55
Hubbardton	Herber Residence	25,000.00			25,000.00
Hubbardton	Dartley Residential Property 2	2,774.80			2,774.80
Huntington	Anderson Residence	1,250.00			1,250.00
Huntington	Barton-Worthley Residence	12,627.72			12,627.72
Huntington	Bert White Residence	2,981.46			2,981.46
Huntington	Burt White Residence	9,016.29			9,016.29
Huntington	Mountainview Trtmt Ctr	4,380.45 817.97			4,380.45
Hyde Park	Baraw Residence				817.97
Hyde Park	Common Ground	23,923.72			23,923.72
Hyde Park	Germaine Release	18,758.10			18,758.10
_	Green Top Farm	25,000.00			25,000.00
Hyde Park	•	12 205 FD			
Hyde Park Hyde Park	JBH Enterprises	12,295.59 13,620.01			
Hyde Park Hyde Park Hyde Park	JBH Enterprises Jones Property	13,620.01			13,620.01
Hyde Park Hyde Park Hyde Park Hyde Park	JBH Enterprises Jones Property Lalime Residence	13,620.01 4,444.77			12,295.59 13,620.01 4,444.77
Hyde Park Hyde Park Hyde Park	JBH Enterprises Jones Property	13,620.01			13,620.01

ite Location	PCF Site Name	Remediation UST Loar	s AST Assistance	UST Assistance	Total
Hyde Park	Maxham Residence	24,601.55			24,601.5
Hyde Park	Moore Property	7,942.34			7,942.3
Hyde Park	Parrot Residence	35,266.78			35,266.7
Hyde Park	Ward Residence	7,540.08			7,540.0
Hyde Park	Westbrook PCS Management	1,168.43			1,168.4
Isle La Motte Isle La Motte	Buddo Residence	13,291.55			13,291.5
Isle La Motte	Canada LTD Property Fleury Residence	9,178.42 22,552.78			9,178.4 22,552.7
Isle La Motte	Hill Property	19,020.50			19,020.5
sie La Motte	Jarvis Residence	7,095.88			7,095.8
Isle La Motte	Jennifer Rafferty	9,461.96			9,461.9
Jamaica	Comardo Residence	10,899.66			10,899.6
Jamaica	Emmerson Residence	18,079.37			18,079.3
Jamaica	Former Videgain Proprety	5,840.34			5,840.3
lamaica	Gilman Residence	529.00			529.0
Jamaica	Prindle Residence	374.90			374.9
lamaica	Rawsonville	4.15			4.
ay	Smith Residence	5,413.42			5,413.
ericho	Benedict Residence	6,970.73			6,970.
ericho	Curran Residence	2,578.86			2,578.
ericho	Daniel Cole Barn	15,541.11			15,541.
ericho	Doering Residence	24,376.19			24,376.
ericho	Ford Residence	10,422.24			10,422.
ericho	Habif Residence	7,552.44			7,552.
ericho	Nathan Residence	900.85			900.
ericho	Reid Residence	24,806.05			24,806.
ericho	Tissot Residence	20,370.32			20,370.
ohnson	Armstrong Residence	24,455.55			24,455.
ohnson	Brad Moore Property	8,484.88			8,484.
ohnson	Burmeister Property	11,558.08			11,558.
ohnson	DJs Corner Store	58,884.50			58,884.
ohnson	Gallanter Residence	10,687.37			10,687.
lohnson	Hess Property	3,715.21			3,715.
ohnson	Ingalls Residence	17,116.25			17,116.
ohnson	Rod & Son Heating Oil	22,842.36			22,842.
ohnson	Cote Residence	747.00			747. 2,656.
illington	Allen Property Cognato Residence	2,656.88 2,276.82			2,030.
Killington Killington	Collins Residence	6,348.03			6,348
illington	Henrich Residence	42,139.29			42,139
illington	ITF Holdings Building	16,649.01			16,649
illington	Killington Lower Admin Building	6,034.85			6,034
illington	Northern Ski Works	10,042.08			10,042
illington	Pico Administration	17,275.86			17,275
illington	Renner Spill	25,339.71			25,339
illington	Scesney Residence	1,470.97			1,470
illington	Stambersky Residence	52,285.70			52,285
illington	Turn of the River Lodge	6,287.32			6,287
illington	Unkert Residence	4,025.93			4,025
illington	Wilczynski Property	6,180.21			6,180
illington	Wobbly Barn	3,738.39			3,738
illington	Orourke Residence	3,716.54			3,716
andgrove	Frohling Property	2,291.58			2,291
andgrove	Grandolfo Property	5,046.36			5,046
andgrove	Jeffrey Residence	15,504.80			15,504
emington	Osorino Residence	22,989.95			22,989
incoln	Buker Property	9,456.35			9,456
incoln	Lincoln Community School	31,086.00			31,086
incoln	Lippincott Residence	12,506.87			12,506
incoln	Quatrocci Property	2,250.01			2,250
incoln	South Lincoln Farm	3,767.65			3,767
incoln	Vallemar Farm	2,337.03			2,337
ondonderry	Bryson Property	2,613.50			2,613
ondonderry	Camborde Residence	5,927.01			5,927
ondonderry	Cavanaugh Residence	2,976.72			2,976
ondonderry	Clark Property	9,791.73			9,791
ondonderry.	Foster Residence	1,682.86			1,682
ondonderry	Genser Property	10,098.50			10,098
_ondonderry	Lyman Residence	2,810.29			2,810

Site Location	PCF Site Name	Remediation UST Loans	AST Assistance UST Assistance	
Londonderry	Pearson Residence	6,993.11		6,993.11
Londonderry	Wells Residence	2,434.25		2,434.25
Londonderry Londonderry	Young Residence Haight Property	16,887.55 4,118.29		16,887.55 4,118.29
Lowell	Lena Murphy Residence	19,003.32		19,003.32
Lowell	Van Turbegen Residence	8,325.43		8,325.43
Ludlow	Bowers Residence	2,506.80		2,506.80
Ludlow	Cappello Residence	24,343.24		24,343.24
Ludlow	Dominello Residence	4,083.93		4,083.93
Ludlow	Former Cannel Residence	7,509.89		7,509.89
Ludlow	Heitsmith Residence	11,692.30		11,692.30
Ludlow	Holden Residence	5,425.94		5,425.94
Ludlow	Kaiser Residence	9,352.33		9,352.33
Ludlow	Keene Residence	5,481.20		5,481.20
Ludlow	Lundberg Residence	7,985.34		7,985.34
Ludlow Ludlow	McBride Residence	35,294.62 639.00		35,294.62 639.00
Ludlow	Mill Building Nye Property	11,730.86		11,730.86
Ludlow	Sanders Residence	9,369.54		9,369.54
Ludlow	Sherer Residence	24,999.32		24,999.32
Ludlow	Sullivan Residence	2,631.25		2,631.25
Ludlow	Williams Residence	40,829.59		40,829.59
Lunenburg	Gilman Middle School	4,035.70		4,035.70
Lunenburg	Lewis Residence	11,017.03		11,017.03
Lyndon	341 Matthewson Hill Rd	2,103.37		2,103.37
Lyndon	Beers Residence	8,580.91		8,580.91
Lyndon	Chenail Residence	1,761.19		1,761.19
Lyndon	Former Elliots Greenhouse	23,072.36		23,072.36
Lyndon	Lyndon Motor Lodge	8,688.15		8,688.15
Lyndon Lyndon	Lyndon State College Lyndonville Savings Bank	25,299.10 56,047.34		25,299.10 56,047.34
Lyndon	Mobile Home Park	12,151.74		12,151.74
Lyndon	Montgomery Residence	8,411.75		8,411.75
Lyndon	Northeast Kingdom Trailer Park	3,431.49		3,431.49
Lyndon	Turcotte Residence	35,376.61		35,376.61
Lyndon	Wildflower Inn	23,716.42		23,716.42
Lyndon	Blair Residence	2,248.34		2,248.34
Maidstone	Allen Binette Property	12,183.84		12,183.84
Manchester	Designer Outlet	5,800.00		5,800.00
Manchester	Four Winds Motel	1,153.60		1,153.60
Manchester Manchester	Hand Chevrolet	4,446.91 19,913.16		4,446.91 19,913.16
Manchester	Heaslip Fuels Lemer Residence	5,640.05		5,640.05
Manchester	Manchester Journal	23,078.17		23,078.17
Manchester	Manchester Laundromat	5,095.45		5,095.45
Manchester	Perras Residence	8,285.65		8,285.65
Manchester	Vogeler Residence	6,264.81		6,264.81
Manchester	Weathervane Motel	8,078.89		8,078.89
Marlboro	Goldman Residence	1,386.56		1,386.56
Marlboro	Hogback Mountain	12,473.96		12,473.96
Marlboro	Marlboro Elementary School	8,541.53		8,541.53
Marshfield	Carris Residence	2,467.75		2,467.75
Marshfield	Duke Property 399 Brookwood Lane	25,001.00 2,634.45		25,001.00 2,634.45
Mendon Mendon	Ballantyne Residence	2,634.45 4,318.21		2,634.45 4,318.21
Mendon	Bertasi Residence	5,160.25		5,160.25
Mendon	Casella Construction	541.80		541.80
Mendon	Jenny Graham	24,750.00		24,750.00
Middlebury	Carbro Building	2,542.34		2,542.34
Middlebury	Cunningham Residence	860.68		860.68
Middlebury	Former Masonic Hall	14,547.59		14,547.59
Middlebury	Marquis Theater	14,095.47		14,095.47
Middlebury	Middlebury Apt Fuel Oil Release	47,184.67		47,184.67
Middlebury	Middlebury College	11,092.64		11,092.64
	Middlebury Shopping Center	10,718.75		10,718.75
Middlebury				
Middlebury	Moyer Residence	16,799.52		16,799.52
Middlebury Middlebury	Quesnel Property	4,050.32		4,050.32
Middlebury	•			

Middlebury Welmore Property 3,465.09 Middlebury Former ACA Building/MNFC 2,010.00 Middlesex Anderson Residence 6,297.75 Middlesex Davis Residence 12,352.49 Middlesex Simon Residence 2,071.00 Middlesex Williams Residence 24,768.65 Middletown Sprin Piner Property 22,973.33 Middletown Sprin Piner Property 22,973.33 Middletown Sprin Piner Property 22,973.33 Middletown Sprin Piner Property 2,975.33 Middletown Sprin Piner Property 2,937.33 Middletown Sprin Piner Property 2,937.33 Middletown Sprin Piner Property 2,325.33 Middletown Sprin Piner Property 2,325.33 Middletown Sprin Piner Property 2,325.33 Middletown Sprin Piner Property 3,325.33 Million Alar Residence 9,520.65 Milton Davis Residence 9,520.65 Milton Chur Residence 2,529.21 Milton James Ford Residence 2,399.35 Milton	Total	UST Assistance	AST Assistance	UST Loans	Remediation	PCF Site Name	Site Location
Middlebury Former ACA Bulding/MNFC 2,010.00 Middlesex Anderson Residence 12,352.49 Middlesex Faber Residence 2,271.00 Middlesex Simon Residence 2,071.00 Middlesex Williams Residence 24,768.65 Middletown Sprin Pisner Property 22,977.33 Middletown Sprin Pisner Property 22,987.23 Middletown Sprin Pisner Property 23,933.33 Million Allard Residence 2,759.72 Million Bergstrom Residence 4,727.60 Million Bergstrom Residence 4,727.60 Million Davis Residence 4,727.60 Million Davis Residence 9,520.65 Million Dio Property 10,374.49 Million Dio Property 10,374.49 Million Guay Residence 24,999.35 Million Guay Residence 24,999.35 Million James Ford Residence 21,997.95 Million Minor Residence 21,997.95 Million Minor Residence	3,465.09				3,465.09	Wetmore Property	Middlebury
Middlesex Anderson Residence 12,352,49 Middlesex Davis Residence 4,288,60 Middlesex Olsen Residence 2,071,00 Middlesex Simonu Residence 4,051,80 Middlesex Williams Residence 27,050,36 Middletown Sprin Pilmer Property 22,917,33 Middletown Sprin St. Anne's Parish Rectory 3,353,33 Milton Birchystown Residence 4,127,50 Milton Birchystown Mobile Home Park 3,262,63 Milton Davis Residence 9,20,69 Milton Dion Property 10,374,46 Milton Dion Property 10,374,46 Milton Gury Residence 29,20,69 Milton Gury Residence 21,976,33 Milton Gury Residence 21,978,38 Milton Cury Residence 21,276,33 Milton Minor Residence 21,276,33<	500.00						-
Middlesex Davis Residence 4.28.6.0 Middlesex Sienou Residence 2.071.00 Middlesex Simonu Residence 4.051.80 Middlesox Williams Residence 24.786.65 Middletown Sprin Arsenaul Residence 22.765.36 Middletown Sprin St. Anne's Parish Rectory 3.353.33 Milton Allard Residence 2.259.72 Milton Bergstrom Residence 4.127.50 Milton Birchwood Mobile Home Park 3.426.63 Milton Dion Property 10.374.49 Milton Dion Property 10.374.49 Milton Francis Residence 9.500.65 Milton Francis Residence 24.999.35 Milton Guay Residence 24.999.35 Milton James Ford Residence 19.083.98 Milton James Ford Residence 21.975.33 Milton Minor Residence 21.276.33 Milton Minor Residence 3.572.66 Milton Minor Residence 1.7276.33 Milton Spering Re	2,010.00						
Middlesex Olsen Residence 2,710 Middlesex Simonu Residence 4,051,80 Middlesex Williams Residence 27,680,86 Middletown Sprin Pilmer Property 2,917,33 Middletown Sprin Pilmer Property 2,917,33 Middletown Sprin Six Anne's Parish Rectory 3,353,33 Miltion Allard Residence 2,559,72 Miltion Bergstrom Residence 4,127,50 Miltion Birchwood Mobile Home Park 3,426,63 Miltion Davis Residence 960,39 Miltion Davis Residence 9,500,65 Miltion Dion Property 10,374,49 Miltion Guay Residence 25,292,16 Miltion Guay Residence 24,999,35 Miltion Guay Residence 21,997,95 Miltion Kennedy Residence 21,997,95 Miltion Minor Residence 21,197,63 Miltion Minor Residence 13,702,99 Miltion Monor Residence 13,702,99 Miltion Spering Property 2,254,97	6,297.75 12,352.49						
Middlesex (Middlesex Simonu Residence (Middlesex Simonu Residence (Middlesex Simonu Residence (Middletown Sprin Arsenaut Residence (Middletown Sprin Arsenaut Residence (Middletown Sprin St. Anne's Parish Rectory (Middletown Sprin St. Anne's Middletown Sprin Spr	4,288.60						
Middlesex Simonu Residence 24,768.65 Middletown Sprin Arsenault Residence 27,050.36 Middletown Sprin Pilmer Property 29,17.33 Middletown Sprin St. Anne's Parish Rectory 3,353.33 Milton Allard Residence 2,259.72 Milton Bergstrom Residence 4,127.50 Milton Disrchwood Mobile Home Park 3,426.63 Milton Davis Residence 960.39 Milton Davis Residence 9,520.65 Milton Dion Property 10,374.49 Milton Francis Residence 25,292.16 Milton Guay Residence 19,999.35 Milton James Ford Residence 19,099.38 Milton Kennedy Residence 21,997.95 Milton Minor Residence 1,149.75 Milton Minor Residence 1,149.75 Milton Minor Residence 1,3702.99 Milton Rons Residence 1,3702.99 Milton Sperling Residence 2,497.79 Monkton Cross view Farm <t< th=""><th>2,071.00</th><th></th><th></th><th></th><th></th><th></th><th></th></t<>	2,071.00						
Middletown Sprin Planer Property 22,917.33 Middletown Sprin Planer Property 2,917.33 Middletown Sprin Planer Property 3,353.33 Milton Allard Residence 4,127.50 Milton Birchwood Mobile Home Park 3,426.83 Milton Chun Residence 960.39 Milton Dion Property 10,374.49 Milton Dion Property 10,374.49 Milton Dion Property 10,374.49 Milton Guay Residence 24,999.35 Milton Guay Residence 19,083.98 Milton James Ford Residence 19,083.98 Milton Minor Residence 21,276.33 Milton Minor Residence 21,276.33 Milton Minor Residence 3,272.66 Milton Munder Residence 1,149.45 Milton Subering Property 2,254.97 Milton Sperling Residence 1,202.92 Milton Sperling Residence 7,220.22 Monkton Crossivew Farm 2,164.15	4,051.80						
Middletown Sprin SI: Anne's Parish Rectory 3,353.33 Mitton Allard Residence 2,259.72 Mitton Blard Residence 4,127.50 Mitton Birchwood Mobile Home Park 3,426.63 Mitton Chun Residence 96.09 Mitton Dion Property 10,374.49 Mitton Dion Property 10,374.49 Mitton Francis Residence 25,292.16 Mitton Guay Residence 24,999.35 Mitton James Ford Residence 19,083.98 Mitton Kennedy Residence 21,979.33 Mitton Micro Residence 21,979.33 Mitton Micro Residence 21,276.33 Mitton Monchan Residence 1,149.45 Mitton Munder Residence 1,149.45 Mitton Sperling Property 2,254.97 Mitton Sperling Residence 1,272.02 Monkton Crossvelve Residence 7,220.22 Monkton For Residence 24,972.79 Monkton Morke Residence	24,768.65				24,768.65	_Williams Residence	Middlesex
Millton Sprin St. Anne's Parish Rectory 3.353.33 Milton Bergstrom Residence 4,127.50 Milton Birchwood Mobile Home Park 3,426.63 Milton Chun Residence 960.93 Milton Davis Residence 9,520.65 Milton Dion Property 10,374.49 Milton Francis Residence 25,922.16 Milton Gury Residence 24,999.35 Milton James Ford Residence 19,083.98 Milton LaFond Residence 21,276.33 Milton Minor Residence 21,276.33 Milton Minor Residence 1,149.45 Milton Mundon Amorita Residence 1,149.45 Milton Sperling Property 2,254.97 Milton Sperling Residence 7,220.22 Milton Sperling Residence 7,220.22 Monkton Fox Residence 24,972.79 Monkton Fox Residence 24,972.79 Monkton Norris Residence 23,049.00 Montpaller <	27,050.36						•
Milton Allard Residence 2.259.72 Milton Birchwood Mobile Home Park 3.426.83 Milton Birchwood Mobile Home Park 3.426.83 Milton Davis Residence 99.530.65 Milton Davis Residence 9.520.65 Milton Francis Residence 25.292.16 Milton Guay Residence 24.999.35 Milton James Ford Residence 19.983.98 Milton Kennedy Residence 21.997.95 Milton March Residence 21.997.95 Milton Monor Residence 8.372.66 Milton Monor Residence 13.702.99 Milton Rutherford Residence 13.702.99 Milton Sperling Residence 7.326.87 Milton Wayand Wheelock Residence 7.220.22 Monkton Crossview Farm 2.164.15 Monkton Larow Residence 25.000.00 Monkton Month Residence 25.000.00 Monkton Nortis Residence 15.033.42 Montpelier	22,917.33				,		
Milton Bergstrom Residence 4,127.50 Milton Birchwood Mobile Home Park 3,426.63 Milton Davis Residence 980.39 Milton Dion Property 10,374.49 Milton Francis Residence 25,292.16 Milton James Ford Residence 19,083.98 Milton James Ford Residence 19,083.98 Milton LaFond Residence 21,297.33 Milton Minor Residence 21,276.33 Milton Minor Residence 1,149.45 Milton Monor Residence 1,149.45 Milton Sperling Property 2,254.97 Milton Sperling Property 2,254.97 Milton Sperling Property 2,254.97 Milton Sperling Residence 7,326.87 Milton Sperling Property 2,254.97 Milton Sperling Residence 7,220.22 Monkton Crossview Farm 2,164.15 Monkton Larow Residence 25,000.00 Monkton Morris Residen	3,353.33 2,259.72						
Milton Birchwood Mobile Home Park 3,426.63 Milton Davis Residence 960.39 Milton Davis Residence 9,520.65 Milton Dion Property 10,374.49 Milton Francis Residence 25,292.16 Milton Guay Residence 24,999.35 Milton James Fora Residence 21,997.85 Milton Kennedy Residence 21,276.33 Milton Minor Residence 8,372.66 Milton Minor Residence 13,702.99 Milton Rutherford Residence 13,702.99 Milton Sperling Residence 7,326.87 Milton Sperling Residence 7,326.87 Milton Wayland Wheelock Residence 7,220.22 Monkton Fox Residence 24,972.79 Monkton Fox Residence 24,972.79 Monkton Morita Residence 25,000.00 Monkton Morris Residence 15,303.42 Montpaller Phillips Residence 26,895.83 Montpaller <td< th=""><th>4,127.50</th><th></th><th></th><th></th><th>,</th><th></th><th></th></td<>	4,127.50				,		
Milton Chun Residence 96.0.85 Milton Davis Residence 9.520.65 Milton Dion Property 10.374.49 Milton Francis Residence 25.292.16 Milton Guay Residence 24.999.35 Milton James Ford Residence 19.083.88 Milton Kennedy Residence 21.276.33 Milton Milon Residence 8.372.66 Milton Monohan Residence 1.149.45 Milton Monohan Residence 1.149.45 Milton Sperling Residence 1.3702.99 Milton Sperling Residence 7.202.92 Milton Sperling Residence 7.202.22 Monkton Cross-view Farm 2.184.15 Monkton Fox Residence 24.972.79 Monkton Fox Residence 25.000.00 Monkton Morris Residence 25.000.00 Monkton Morris Residence 15.303.42 Montpaller Miller Araber-Prower Property 1.274.26 Montpaller	3,426.63					•	
Milton Dion Property 10,374.49 Milton Guay Residence 25,292.16 Milton Guay Residence 24,999.35 Milton James Ford Residence 19,083.98 Milton Kernedy Residence 21,977.95 Milton Minor Residence 8,372.66 Milton Monoral Residence 1,149.45 Milton Sperling Residence 1,370.299 Milton Sperling Residence 7,326.87 Milton Sperling Residence 7,220.22 Milton Sperling Residence 7,220.22 Monkton Cross-view Farm 2,164.15 Monkton Fox Residence 24,972.79 Monkton Fox Residence 24,972.79 Monkton Monkton Ridge 8,30 Monkton Monkton Ridge 8,30 Monkton Mortion Residence 15,303.42 Monthon Orland Residence 15,303.42 Monthon Orland Residence 2,669.83 Montpelier Alone Solince 2,6	960.39					Chun Residence	Milton
Milton Francis Residence 25,292.16 Milton Guay Residence 24,999.35 Milton James Ford Residence 19,083.98 Milton Kennedy Residence 21,976.33 Milton Miror Residence 8,372.66 Milton Munor Residence 1,149.45 Milton Rutherford Residence 13,702.99 Milton Sperling Residence 7,326.87 Milton Sperling Residence 7,326.87 Milton Wayland Wheelock Residence 7,220.22 Monkton Crossview Farm 2,164.15 Monkton Fox Residence 24,972.79 Monkton Pox Residence 25,000.00 Monkton Norris Residence 25,000.00 Monkton Norris Residence 23,049.00 Monton Orland Residence 23,049.00 Monton Tracy Clark Property 1,274.26 Montpelier Aja Residence 2,890.50 Montpelier Aja Residence 2,990.50 Montpelier Aja R	9,520.65					Davis Residence	
Milton Guay Residence 24,999.35 Milton James Ford Residence 19,083.98 Milton Kernedy Residence 21,977.95 Milton Milton Milton Residence 8,372.66 Milton Munor Residence 1,149.45 Milton Sperling Property 2,254.97 Milton Sperling Property 2,254.97 Milton Sperling Residence 7,220.22 Milton Wayland Wheelock Residence 7,220.22 Monkton Crossview Farm 2,164.15 Monkton Fox Residence 24,972.79 Monkton Larrow Residence 25,000.00 Monkton Morris Residence 25,000.00 Monkton Morris Residence 15,303.42 Montton Norris Residence 15,303.42 Montton Orlandi Residence 23,049.00 Montton Tracy Clark Property 1,274.28 Montpelier Aja Residence 2,890.50 Montpelier Aja Residence 2,990.50 Montpelier	10,374.49						
Milton James Ford Residence 21,997.95 Milton LaFond Residence 21,997.95 Milton Minor Residence 21,276.33 Milton Minor Residence 8,372.66 Milton Rutherford Residence 11,494.5 Milton Subtering Property 2,254.97 Milton Sperling Residence 7,326.87 Milton Wayland Wheelock Residence 7,220.22 Monkton Crossview Farm 2,164.15 Monkton Fox Sesidence 24,972.79 Monkton Fox Residence 25,000.00 Monkton Morita Residence 25,000.00 Monkton Norris Residence 15,303.42 Monkton Norris Residence 15,303.42 Montton Tracy Clark Property 1,274.26 Monttoller Aplacesidence 26,695.83 Montpelier Aplacesidence 26,695.83 Montpelier Archer-Brown Property 1,487.50 Montpelier Archer-Brown Property 1,487.50 Montpelier <th>25,292.16</th> <th></th> <th></th> <th></th> <th></th> <th></th> <th></th>	25,292.16						
Milton Kennedy Residence 21,997.95 Milton LaFond Residence 3,372.66 Milton Minor Residence 1,149.45 Milton Rutherford Residence 13,702.99 Milton Sperling Property 2,254.97 Milton Sperling Residence 7,326.87 Milton Wayland Wheelock Residence 7,220.22 Monkton Crossview Farm 2,164.15 Monkton Fox Residence 24,972.79 Monkton Fox Residence 25,000.00 Monkton Mort Residence 25,000.00 Monkton Mort Residence 25,000.00 Monkton Norris Residence 15,303.42 Monkton Orland Residence 23,049.00 Monkton Tracy Clark Property 1,274.26 Montgomery Phillips Residence 26,695.83 Montpeller Aja Residence 29.990.50 Montpeller Air Residence 61,260.63 Montpeller Berlin & River Street 61,257.36 Montpeller	24,999.35 19,083.98					,	
Milton LaFond Residence 21,276.33 Milton Minor Residence 1,149.45 Milton Rutherford Residence 13,702.99 Milton Sperling Property 2,254.97 Milton Sperling Residence 7,326.87 Milton Wayland Wheelock Residence 7,220.22 Monkton Crossview Farm 2,164.15 Monkton Fox Residence 24,972.79 Monkton Larrow Residence 25,000.00 Monkton Monkton Ridge 8.30 Monkton Norris Residence 15,303.42 Monkton Orlandi Residence 23,049.00 Monkton Orlandi Residence 23,049.00 Montpalier Phillips Residence 26,855.83 Montpeller Aja Residence 2,990.50 Montpeller Aja Residence 2,990.50 Montpeller Archer-Brown Property 1,467.50 Montpeller Berlin & River Street 61,257.36 Montpeller Erskine Residence 6,260.63 Montpeller <th>21,997.95</th> <th></th> <th></th> <th></th> <th></th> <th></th> <th></th>	21,997.95						
Milton Minor Residence 8,372.66 Milton Monchan Residence 1,149.45 Milton Rutherford Residence 13,702.99 Milton Sperling Property 2,254.97 Milton Sperling Residence 7,326.87 Milton Wayland Wheelock Residence 7,220.22 Monkton Crossview Farm 2,164.15 Monkton Fox Residence 24,972.79 Monkton Larrow Residence 25,000.00 Monkton Morita Residence 15,303.42 Monkton Norris Residence 15,303.42 Montypelier Agesidence 23,049.00 Montypelier Aja Residence 2,990.50 Montpelier Archer-Brown Property 1,274.26 Montpelier Archer-Brown Property 1,467.50 Montpelier Berlin & River Street 61,257.36 Montpelier Berlin & River Street 61,257.36 Montpelier Gornadalaura Apartments 7,978.12 Montpelier Grandalaura Apartments 7,978.12	21,276.33						
Milton Rutherford Residence 13,702.99 Milton Sperling Property 2,254.97 Milton Sperling Residence 7,326.87 Milton Wayland Wheelock Residence 7,220.22 Monkton Crossview Farm 2,164.15 Monkton Fox Residence 24,972.79 Monkton Larrow Residence 25,000.00 Monkton Noris Residence 15,303.42 Monkton Orlandi Residence 23,049.00 Montton Tracy Clark Property 1,274.26 Montgomery Phillips Residence 26,695.83 Montpelier Ala Residence 2,990.50 Montpelier Air Residence 2,990.50 Montpelier Archer-Brown Property 1,467.50 Montpelier Berlin & River Street 61,257.36 Montpelier Berlin & River Street 61,257.36 Montpelier Former Schlott Residence 4,925.46 Montpelier Grandaflaura Apartments -7,978.12 Montpelier Hansen Residence 4,053.80	8,372.66						
Milton Sperling Residence 7,326.87 Milton Sperling Residence 7,220.22 Monkton Crossview Farrm 2,164.15 Monkton Fox Residence 24,972.79 Monkton Larrow Residence 25,000.00 Monkton Monkton Ridge 8.30 Monkton Noris Residence 15,303.42 Monkton Orlandi Residence 23,049.00 Montson Tracy Clark Property 1,274.26 Montpelier Aja Residence 26,695.83 Montpelier Archer-Brown Property 1,467.50 Montpelier Archer-Brown Property 1,467.50 Montpelier Berlin & River Street 61,257.36 Montpelier Berlin & River Street 62,260.63 Montpelier Gibertson Residence 7,698.85 Montpelier Gibertson Residence 4,925.46 Montpelier Hussey Residence 4,953.80 Montpelier Hussey Residence 11,018.41 Montpelier Hussey Residence 11,018.41	1,149.45				1,149.45	Monohan Residence	Milton
Milton Sperling Residence 7,328.87 Milton Wayland Wheelock Residence 7,220.22 Monkton Crossview Farm 2,164.15 Monkton Fox Residence 24,972.79 Monkton Monkton Ridge 8.30 Monkton Norris Residence 15,303.42 Monkton Orlandi Residence 23,049.00 Monkton Tracy Clark Property 1,274.26 Montgomery Phillips Residence 26,995.83 Montpelier Aja Residence 2,990.50 Montpelier Aja Residence 2,990.50 Montpelier Archer-Brown Property 1,467.50 Montpelier Berlin & River Street 61,257.36 Montpelier Berlin & River Street 62,260.63 Montpelier former Schlott Residence 7,669.85 Montpelier Hansen Residence 4,925.46 Montpelier Hansen Residence 4,053.80 Montpelier Hussey Residence 11,018.41 Montpelier Lagare Farm 25,000.00	13,702.99						
Milton Wayland Wheelock Residence 7,220.22 Monkton Crossview Farm 2,164.15 Monkton Fox Residence 24,972.79 Monkton Larrow Residence 25,000.00 Monkton Monkton Ridge 8.30 Monkton Norris Residence 15,303.42 Monkton Orlandi Residence 23,049.00 Montsomery Phillips Residence 26,695.83 Montpelier Aja Residence 2,990.50 Montpelier Aja Residence 2,990.50 Montpelier Archer-Brown Property 1,467.50 Montpelier Berlin & River Street 61,257.36 Montpelier Berlin & River Street 61,257.36 Montpelier former Schlott Residence 6,260.63 Montpelier Gibertson Residence 4,925.46 Montpelier Gibertson Residence 4,953.80 Montpelier Hussey Residence 11,018.41 Montpelier Jacobs' Property 157,158.03 Montpelier Lagare Farm 25,000.00 Montpelier Manis Street Middle School 22,219.55	2,254.97						
Monkton Crossview Farm 2,164.15 Monkton Fox Residence 24,972.79 Monkton Larow Residence 25,000.00 Monkton Monkton Ridge 8.30 Monkton Orlandi Residence 15,303.42 Monkton Orlandi Residence 23,049.00 Montsomery Phillips Residence 26,695.83 Montpelier Aja Residence 2,990.50 Montpelier Archer-Brown Property 1,467.50 Montpelier Berlin & River Street 61,257.36 Montpelier Berlin & River Street 61,257.36 Montpelier Former Schlott Residence 6,260.63 Montpelier Former Schlott Residence 7,669.85 Montpelier Gibertson Residence 4,925.46 Montpelier Gibertson Residence 4,925.46 Montpelier Hussey Residence 11,018.41 Montpelier Hussey Residence 11,018.41 Montpelier Lagare Farm 25,000.00 Montpelier Main Street Middle School 22,219.55	7,326.87 7,220.22						
Monkton Fox Residence 24,972.79 Monkton Larrow Residence 25,000.00 Monkton Monkton Ridge 8.30 Monkton Norris Residence 15,303.42 Monkton Orlandi Residence 23,049.00 Montsomery Phillips Residence 26,695.83 Montpelier Aja Residence 2,990.50 Montpelier Archer-Brown Property 1,467.50 Montpelier Berlin & River Street 61,257.36 Montpelier Erskine Residence 6,260.63 Montpelier former Schlott Residence 7,669.85 Montpelier Gibertson Residence 4,925.46 Montpelier Grandaflaura Apartments -7,978.12 Montpelier Hansen Residence 4,053.80 Montpelier Hussey Residence 11,1018.41 Montpelier Jacobs' Property 157,158.03 Montpelier Main Street Middle School 22,219.55 Montpelier Main Street Middle School 22,219.55 Montpelier Montpelier Montpelier City Hall <th>2,164.15</th> <th></th> <th></th> <th></th> <th></th> <th></th> <th></th>	2,164.15						
Monkton Larrow Residence 25,000.00 Monkton Monkton Ridge 8.30 Monkton Norris Residence 15,303.42 Monkton Orlandi Residence 23,049.00 Montson Tracy Clark Property 1,274.26 Montgomery Phillips Residence 26,695.83 Montpelier Aja Residence 2,990.50 Montpelier Archer-Brown Property 1,467.50 Montpelier Bris & River Street 61,257.36 Montpelier Erskine Residence 6,260.63 Montpelier Former Schlott Residence 7,669.85 Montpelier Grandaflaura Apartments -7,978.12 Montpelier Hansen Residence 4,053.80 Montpelier Hussey Residence 4,053.80 Montpelier Lagare Farm 25,000.00 Montpelier Lipman Residence 4,608.47 Montpelier Main Street Middle School 22,219.55 Montpelier Montpelier Montpelier Montpelier Public Works 1,608.45 Montpelier Montpelier Montpelier	24,972.79						
Monkton Monkton Norris Residence 15,303.42 Monkton Orlandi Residence 23,049.00 Montgomery Phillips Residence 26,695.83 Montpelier Aja Residence 2,990.50 Montpelier Archer-Brown Property 1,467.50 Montpelier Berlin & River Street 61,257.36 Montpelier Erskine Residence 6,260.63 Montpelier former Schlott Residence 7,669.85 Montpelier Gibertson Residence 4,925.46 Montpelier Grandaflaura Apartments 7,778.12 Montpelier Hansen Residence 4,053.80 Montpelier Hussey Residence 11,018.41 Montpelier Lagare Farm 25,000.00 Montpelier Lipman Residence 4,608.47 Montpelier Main Street Middle School 22,219.55 Montpelier Main Street Middle School 22,219.55 Montpelier Mortpelier Montpelier City Hall 2,368.55 Montpelier Montpelier City Hall 2,368.55 Montpelier <t< th=""><th>25,000.00</th><th></th><th></th><th></th><th></th><th>Larrow Residence</th><th>Monkton</th></t<>	25,000.00					Larrow Residence	Monkton
Monkton Monkton MontgomeryOrlandi Residence23,049.00 1,274.26Montgomery Montpelier MontpelierPhillips Residence26,695.83Montpelier MontpelierAja Residence2,990.50Montpelier MontpelierArcher-Brown Property1,467.50Montpelier MontpelierBerlin & River Street61,257.36Montpelier MontpelierFrskine Residence6,260.63Montpelier MontpelierGibertson Residence4,925.46Montpelier MontpelierGrandaflaura Apartments-7,978.12Montpelier MontpelierHansen Residence4,053.80Montpelier 	8.30					5	
MonktonTracy Clark Property1,274.26MontgomeryPhillips Residence26,695.83MontpelierAja Residence2,990.50MontpelierArcher-Brown Property1,467.50MontpelierBerlin & River Street61,257.36MontpelierErskine Residence6,260.63Montpelierformer Schlott Residence7,669.85MontpelierGibertson Residence4,925.46MontpelierGrandaflaura Apartments-7,978.12MontpelierHansen Residence4,053.80MontpelierHussey Residence11,018.41MontpelierJacobs' Property157,158.03MontpelierLagare Farm25,000.00MontpelierLagare Farm25,000.00MontpelierMain Street Middle School22,219.55MontpelierMain non Residence18,305.38MontpelierMcKenna Residence7,490.15MontpelierMcKenna Residence7,490.15MontpelierMontpelier City Hall2,368.55MontpelierMontpelier Stove Works19,246.64MontpelierMontpelier Stove Works7,932.00MontpelierNeely Office Bldg4,398.00MontpelierNeely Office Bldg4,398.00MontpelierNeely Office Property17,201.40	15,303.42						
MontgomeryPhillips Residence26,695.83MontpelierAja Residence2,990.50MontpelierArcher-Brown Property1,467.50MontpelierBerlin & River Street61,257.36MontpelierErskine Residence6,260.63MontpelierGibertson Residence7,669.85MontpelierGibertson Residence4,925.46MontpelierGrandaflaura Apartments-7,978.12MontpelierHansen Residence4,053.80MontpelierHussey Residence11,018.41MontpelierJacobs' Property157,158.03MontpelierLagare Farm25,000.00MontpelierLipman Residence4,608.47MontpelierMain Street Middle School22,219.55MontpelierMain Street Middle School22,219.55MontpelierManion Residence18,305.38MontpelierMontpelier Molla Property10,673.60MontpelierMontpelier City Hall2,368.55MontpelierMontpelier Public Works19,246.64MontpelierMontpelier Stove Works7,932.00MontpelierNorma Hall16,877.06MontpelierNorma Hall16,877.06MontpelierPedrozo Property17,201.40	23,049.00						
Montpelier MontpelierAja Residence2,990.50Montpelier MontpelierArcher-Brown Property1,467.50Montpelier MontpelierBerlin & River Street61,257.36Montpelier MontpelierErskine Residence6,260.63Montpelier MontpelierGibertson Residence4,925.46Montpelier MontpelierGrandaflaura Apartments-7,978.12Montpelier MontpelierHussey Residence4,053.80Montpelier MontpelierHussey Residence11,018.41Montpelier MontpelierLagare Farm25,000.00Montpelier MontpelierMain Street Middle School22,219.55Montpelier MontpelierMain Street Middle School22,219.55Montpelier MontpelierMcKenna Residence18,305.38Montpelier MontpelierMcKenna Residence7,490.15Montpelier MontpelierMolla Property10,673.60Montpelier MontpelierMontpelier City Hall2,368.55Montpelier MontpelierMontpelier Works19,246.64Montpelier MontpelierMontpelier Stove Works7,932.00Montpelier MontpelierNeely Office Bldg4,398.00Montpelier MontpelierNorma Hall16,877.06Montpelier MontpelierPedrozo Property17,201.40	1,274.26 26,695.83						
Montpelier MontpelierArcher-Brown Property Berlin & River Street1,467.50Montpelier MontpelierBerlin & River Street61,257.36Montpelier 	2,990.50						
Montpelier Montpelier MontpelierErskine Residence former Schlott Residence6,260.63Montpelier MontpelierGibertson Residence4,925.46Montpelier MontpelierGrandaflaura Apartments-7,978.12Montpelier MontpelierHansen Residence4,053.80Montpelier MontpelierHussey Residence11,018.41Montpelier MontpelierJacobs' Property157,158.03Montpelier MontpelierLagare Farm Lipman Residence25,000.00Montpelier MontpelierMain Street Middle School22,219.55Montpelier MontpelierMainon Residence18,305.38Montpelier MontpelierMcKenna Residence7,490.15Montpelier MontpelierMolla Property10,673.60Montpelier MontpelierMontpelier City Hall2,368.55Montpelier Montpelier Montpelier Public Works19,246.64Montpelier MontpelierMontpelier Stove Works7,932.00Montpelier MontpelierNeely Office Bldg4,398.00Montpelier MontpelierNorma Hall16,877.06Montpelier MontpelierPedrozo Property17,201.40	1,467.50					•	
Montpelier Montpelierformer Schlott Residence7,669.85Montpelier MontpelierGibertson Residence4,925.46Montpelier MontpelierHansen Residence4,053.80Montpelier MontpelierHussey Residence11,018.41Montpelier MontpelierJacobs' Property157,158.03Montpelier MontpelierLagare Farm25,000.00Montpelier MontpelierMain Street Middle School22,219.55Montpelier MontpelierManion Residence18,305.38Montpelier MontpelierMcKenna Residence7,490.15Montpelier MontpelierMolla Property10,673.60Montpelier Montpelier Montpelier Public Works19,246.64Montpelier Montpelier Stove Works7,932.00Montpelier Montpelier Neely Office Bldg4,398.00Montpelier Norma Hall16,877.06Montpelier MontpelierNorma Hall16,877.06Montpelier MontpelierPedrozo Property17,201.40	61,257.36						•
MontpelierGibertson Residence4,925.46MontpelierGrandaflaura Apartments-7,978.12MontpelierHansen Residence4,053.80MontpelierHussey Residence11,018.41MontpelierJacobs' Property157,158.03MontpelierLagare Farm25,000.00MontpelierLipman Residence4,608.47MontpelierMain Street Middle School22,219.55MontpelierManion Residence18,305.38MontpelierMcKenna Residence7,490.15MontpelierMolla Property10,673.60MontpelierMontpelier City Hall2,368.55MontpelierMontpelier Public Works19,246.64MontpelierMontpelier Stove Works7,932.00MontpelierNeely Office Bldg4,398.00MontpelierNorma Hall16,877.06MontpelierPedrozo Property17,201.40	6,260.63						•
MontpelierGrandaflaura Apartments-7,978.12MontpelierHansen Residence4,053.80MontpelierHussey Residence11,018.41MontpelierJacobs' Property157,158.03MontpelierLagare Farm25,000.00MontpelierLipman Residence4,608.47MontpelierMain Street Middle School22,219.55MontpelierManion Residence18,305.38MontpelierMcKenna Residence7,490.15MontpelierMolla Property10,673.60MontpelierMontpelier City Hall2,368.55MontpelierMontpelier Public Works19,246.64MontpelierMontpelier Stove Works7,932.00MontpelierNeely Office Bldg4,398.00MontpelierNorma Hall16,877.06MontpelierPedrozo Property17,201.40	7,669.85						
MontpelierHansen Residence4,053.80MontpelierHussey Residence11,018.41MontpelierJacobs' Property157,158.03MontpelierLagare Farm25,000.00MontpelierLipman Residence4,608.47MontpelierMain Street Middle School22,219.55MontpelierManion Residence18,305.38MontpelierMcKenna Residence7,490.15MontpelierMolla Property10,673.60MontpelierMontpelier City Hall2,368.55MontpelierMontpelier Public Works19,246.64MontpelierMontpelier Stove Works7,932.00MontpelierNeely Office Bldg4,398.00MontpelierNorma Hall16,877.06MontpelierPedrozo Property17,201.40	4,925.46 -7,978.12						
MontpelierHussey Residence11,018.41MontpelierJacobs' Property157,158.03MontpelierLagare Farm25,000.00MontpelierLipman Residence4,608.47MontpelierMain Street Middle School22,219.55MontpelierManion Residence18,305.38MontpelierMcKenna Residence7,490.15MontpelierMolla Property10,673.60MontpelierMontpelier City Hall2,368.55MontpelierMontpelier Public Works19,246.64MontpelierMontpelier Stove Works7,932.00MontpelierNeely Office Bldg4,398.00MontpelierNorma Hall16,877.06MontpelierPedrozo Property17,201.40	4,053.80					•	•
Montpelier Lagare Farm 25,000.00 Montpelier Lipman Residence 4,608.47 Montpelier Main Street Middle School 22,219.55 Montpelier Manion Residence 18,305.38 Montpelier McKenna Residence 7,490.15 Montpelier Molla Property 10,673.60 Montpelier Montpelier City Hall 2,368.55 Montpelier Montpelier Public Works 19,246.64 Montpelier Montpelier Stove Works 7,932.00 Montpelier Neely Office Bldg 4,398.00 Montpelier Norma Hall 16,877.06 Montpelier Pedrozo Property 17,201.40	11,018.41						•
Montpelier Lipman Residence 4,608.47 Montpelier Main Street Middle School 22,219.55 Montpelier Manion Residence 18,305.38 Montpelier McKenna Residence 7,490.15 Montpelier Molla Property 10,673.60 Montpelier Montpelier City Hall 2,368.55 Montpelier Montpelier Public Works 19,246.64 Montpelier Montpelier Stove Works 7,932.00 Montpelier Neely Office Bldg 4,398.00 Montpelier Norma Hall 16,877.06 Montpelier Pedrozo Property 17,201.40	157,158.03				157,158.03	Jacobs' Property	Montpelier
Montpelier Main Street Middle School 22,219.55 Montpelier Manion Residence 18,305.38 Montpelier McKenna Residence 7,490.15 Montpelier Molla Property 10,673.60 Montpelier Montpelier City Hall 2,368.55 Montpelier Montpelier Public Works 19,246.64 Montpelier Montpelier Stove Works 7,932.00 Montpelier Neely Office Bldg 4,398.00 Montpelier Norma Hall 16,877.06 Montpelier Pedrozo Property 17,201.40	25,000.00					=	
Montpelier Manion Residence 18,305.38 Montpelier McKenna Residence 7,490.15 Montpelier Molla Property 10,673.60 Montpelier Montpelier City Hall 2,368.55 Montpelier Montpelier Public Works 19,246.64 Montpelier Montpelier Stove Works 7,932.00 Montpelier Neely Office Bldg 4,398.00 Montpelier Norma Hall 16,877.06 Montpelier Pedrozo Property 17,201.40	4,608.47					•	
Montpelier McKenna Residence 7,490.15 Montpelier Molla Property 10,673.60 Montpelier Montpelier City Hall 2,368.55 Montpelier Montpelier Public Works 19,246.64 Montpelier Montpelier Stove Works 7,932.00 Montpelier Neely Office Bldg 4,398.00 Montpelier Norma Hall 16,877.06 Montpelier Pedrozo Property 17,201.40	22,219.55 18,305.38						
Montpelier Molla Property 10,673.60 Montpelier Montpelier City Hall 2,368.55 Montpelier Montpelier Public Works 19,246.64 Montpelier Montpelier Stove Works 7,932.00 Montpelier Neely Office Bldg 4,398.00 Montpelier Norma Hall 16,877.06 Montpelier Pedrozo Property 17,201.40	7,490.15						
MontpelierMontpelier City Hall2,368.55MontpelierMontpelier Public Works19,246.64MontpelierMontpelier Stove Works7,932.00MontpelierNeely Office Bldg4,398.00MontpelierNorma Hall16,877.06MontpelierPedrozo Property17,201.40	10,673.60						
Montpelier Montpelier Stove Works 7,932.00 Montpelier Neely Office Bldg 4,398.00 Montpelier Norma Hall 16,877.06 Montpelier Pedrozo Property 17,201.40	2,368.55						
Montpelier Neely Office Bldg 4,398.00 Montpelier Norma Hall 16,877.06 Montpelier Pedrozo Property 17,201.40	19,246.64				19,246.64	•	Montpelier
MontpelierNorma Hall16,877.06MontpelierPedrozo Property17,201.40	7,932.00					•	
Montpelier Pedrozo Property 17,201.40	4,398.00					,	•
	16,877.06 17,201.40						•
Montpeller Pratt Residence 22.597.05	22,597.05				22,597.05	Pratt Residence	Montpelier
Montpelier Ricker Residence 3,927.67	3,927.67						•
Montpelier Sherwin Williams 24,977.65	24,977.65						•
Montpelier Taylor Appliance 7,833.82	7,833.82						
Montpelier Tisdale Property 27,077.94	27,077.94						
Montpelier Trading Post 11,234.27	11,234.27					•	
MontpelierUnion Elementary School38,684.58MontpelierVowles Residence19,997.40	38,684.58 19,997.40					-	
Montpeller Vowies Residence 19,997.40 Montpeller VT Liquor Control Office 4,286.59	4,286.59						
Montpelier Walker Motors Ford 19,481.58	19,481.58					·	

Site Location	PCF Site Name	Remediation UST Loans	AST Assistance	UST Assistance	Total
Montpelier	Williams Residence	5,433.30			5,433.30
Montpelier	Wright Residence	7,927.02			7,927.02
Moretown	798 Rte. 100B	78.75			78.75
Moretown	Ferris Residence Moretown Common	18,715.25			18,715.25
Moretown Moretown	Town Clerks	2,887.78 9,832.90			2,887.78 9,832.90
Moretown	Verna Seguin Trust Property	4,777.05			4,777.05
Morristown	American Legion Post # 33	5,982.34			5,982.34
Morristown	AOT Morrisville	5,581.96			5,581.96
Morristown	Bornemann & Green Maching Shop	39,841.09			39,841.09
Morristown	Desjardins	12,469.90			12,469.90
Morristown	Goddard Residence	5,380.78			5,380.78
Morristown	Godfrey Property	1,811.55			1,811.55
Morristown	Houle Residence	6,487.51			6,487.51
Morristown	Huebener Residence	28,160.02			28,160.02
Morristown	Jones Residence Miller Residence	8,185.62 813.08			8,185.62
Morristown Morristown	Rand Property	9,988.93			813.08 9,988.93
Morristown	Rosenthal Residence	13,601.10			13,601.10
Morristown	Sweet & Burt	6,097.11			6,097.11
Mount Holly	Belmont General Store	15,138.36			15,138.36
Mount Holly	DeGregorio Spill	423.54			423.54
Mount Holly	Fahey Residence	5,584.09			5,584.09
Mount Holly	Flego Residence	5,198.77			5,198.77
Mount Holly	Wilson Property	10,340.25			10,340.25
New Haven	Dagenais Residence	5,142.78			5,142.78
New Haven	Monty Gas Station	1,708.45			1,708.45
New Haven New Haven	New Haven Mills Spill New Haven Mobil	7,180.79 45.75			7,180.79 45.75
New Haven	Paul & Suzanne Audy	8,973.69			8,973.69
New Haven	Stan Katz Residence	19,800.55			19,800.55
New Haven	Sugarhouse Motel	10,596.55			10,596.55
New Haven	Former Dog Team Tavern	8,965.18			8,965.18
Newark	Fried Residence	3,537.26			3,537.26
Newbury	Taylor Chevrolet	5,176.39			5,176.39
Newbury	Taylor Residence	25,000.00			25,000.00
Newfane	Flynn Residence	24,726.24			24,726.24
Newfane	Mantel Residence	3,148.46			3,148.46
Newfane Newfane	Puglia Residence Smokehouse	4,754.08 36,551.24			4,754.08 36,551.24
Newfane	Wilson Residence	5,521.12			5,521.12
Newport City	Bob Brosseau	12,534.59			12,534.59
Newport City	Bowen Residence	5,775.34			5,775.34
Newport City	Brasseur Residence	4,518.25			4,518.25
Newport City	Chaffee Residence	7,759.18			7,759.18
Newport City	Champine Residence	8,512.54			8,512.54
Newport City	Elderly Apartments	7,112.63			7,112.63
Newport City	Former HP Hood Building	2,084.67			2,084.67
Newport City	Gilman Housing Trust Gosselin Residence	1,352.57			1,352.57
Newport City Newport City	Gov Prouty Apts	10,049.68 2,884.46			10,049.68 2,884.46
Newport City	Hamblett Residence	12,252.00			12,252.00
Newport City	Hennessy Property	10,570.08			10,570.08
Newport City	Lancaster Residence	24,770.48			24,770.48
Newport City	LaRose Residence	3,952.20			3,952.20
Newport City	Outlook Street Spill	750.00			750.00
Newport City	Pamela Ruigh Residence	2,458.30			2,458.30
Newport Town	Ash Residence	10,177.13			10,177.13
Newport Town	Collins Residence	1,883.50 14,604.13			1,883.50
Newport Town Newport Town	Prue Residence Royer Residence	14,604.13 17,985.97			14,604.13 17,985.97
Newport Town	Vicky LaClair Rental Property	5,447.40			5,447.40
North Hero	Baldwin Spill	820.00			820.00
North Hero	Lindsey Julow	22,929.64			22,929.64
North Hero	Otto William Heise Trust Property	5,847.75			5,847.75
Northfield	Baraw Residence	6,010.63			6,010.63
Northfield	Eastman Residence	25,166.84			25,166.84
Northfield	Former Mandlekorn Residence	4,629.81			4,629.81
Northfield	Gillespie Fuels	10,196.66			10,196.66

Site Location	PCF Site Name	Remediation UST Loans	AST Assistance	UST Assistance	Total
Northfield	Green Mountain Family Practice	33,480.04			33,480.04
Northfield	Kelley Residence	14,946.12			14,946.12
Northfield	Matheson Residence	11,856.11			11,856.11
Northfield	Northfield Falls Mobil Home Park	1,246.58			1,246.58
Northfield Northfield	Norwich Universtiy Osborne Residence	677.30 7,505.97			677.30 7,505.97
Northfield	Pan Property	15,037.37			15,037.37
Northfield	Staab Residence	7,405.40			7,405.40
Northfield	Wall Goldfinger, Inc.	16,448.62			16,448.62
Norton	Isabelle Property	23,682.13			23,682.13
Norton	Roy Crum Farm	5,720.70			5,720.70
Norwich	Agway Norwich	18,111.14			18,111.14
Norwich	Currier Residence	15,255.56			15,255.56
Norwich	Guest Property	956.50			956.50
Norwich	Marion Cross School	24,643.10			24,643.10
Norwich	Miller Residence	2,077.85			2,077.85
Norwich	Poisson Residence	50,126.53			50,126.53
Orange	Caughey Residence	17,813.38			17,813.38
Orange	Gomo Residence	24,139.60			24,139.60
Orwell	Almeida Residence	8,974.85			8,974.85
Orwell	Dufur Residence	25,000.00			25,000.00
Orwell	McLane Residence	3,896.69			3,896.69
Orwell Pawlet	Orwell Fire Department Blain Residence	2,966.80 1,853.73			2,966.80 1,853.73
Pawlet	Chicken Alley	3.20			3.20
Pawlet	Estate of Joshua Nelson	12,922.16			12,922.16
Pawlet	French Residence	13,223.33			13,223.33
Pawlet	Harrington Residence	6,668.62			6,668.62
Pawlet	Munson Residence	6,228.65			6,228.65
Pawlet	Nelson Residence	2,573.16			2,573.16
Pawlet	Rob Blaine Residence	24,988.70			24,988.70
Peacham	Cavanaugh/Vilandre Residence	17,475.72			17,475.72
Peacham	Groton State Park Maint. Shed	11,139.63			11,139.63
Peacham	Manahan Residence	7,696.84			7,696.84
Peacham	Peacham Elementary School	1,940.41			1,940.41
Peru	Hapgood Store	12,576.05			12,576.05
Peru	Parrish Residence	6,322.86			6,322.86
Peru	Welch Property	511.45			511.45
Peru	Schow Residence	2,882.89			2,882.89
Pittsfield Pittsford	Alvarez Residence Adams Residence	5,798.90 7,030.38			5,798.90
Pittsford	Larson Property	7,930.28 3,912.76			7,930.28 3,912.76
Pittsford	Lowery Residence	13,001.57			13,001.57
Pittsford	Old Colony Condominium	4,076.73			4,076.73
Pittsford	St. Alfonsus Parish	257.30			257.30
Plainfield	Brook Rd House	13,398.91			13,398.91
Plainfield	Goddard College - Sculpture Building	66,746.31			66,746.31
Plainfield	Goodard College Community Center	9,934.59			9,934.59
Plainfield	Nelson Residence	25,000.00			25,000.00
Plainfield	Parmenter Property	7,432.00			7,432.00
Plymouth	Geraghty Residence	7,422.68			7,422.68
Plymouth	Gleason Residence	2,166.76			2,166.76
Plymouth	Hamilton Residence	1,759.77			1,759.77
Plymouth	Metersky Residence	8,831.43			8,831.43
Pomfret	Antel	13,033.92			13,033.92
Pomfret	Judge Residence	1,707.47			1,707.47
Pomfret Pomfret	N. Pomfret Store	10,011.66 18,672.56			10,011.66
Pomfret	Teago General Store Tenney Residence	18,672.56 2,334.00			18,672.56 2,334.00
Poultney	Bixbys	25,000.00			25,000.00
Poultney	Duffy Residence	10,307.08			10,307.08
Poultney	Green Mountain College	235,210.05			235,210.05
Poultney	Staco / Chase	1,992.76			1,992.76
Pownal	Brookes Residence - Evergreen Trailer Park	1,798.76			1,798.76
Pownal	Evergreen Trailer Park	12,372.25			12,372.25
Pownal	Greenwald Residence	7,719.72			7,719.72
Pownal	Jeff Miller Residence	14,543.78			14,543.78
	John Doon Posidones	22,587.62			22,587.62
Pownal	John Dean Residence	22,307.02			22,307.02

Site Location	PCF Site Name	Remediation UST L	
Pownal	Pownal Elementary School	48,081.74	48,081.74
Pownal	Rebideau Property	9,114.10	9,114.10
Pownal	Route 346	6,628.57	6,628.57
Pownal	Royal Pine Villa	5,668.76	5,668.76
Pownal	Sunflower St Spill	1,130.50	1,130.50
Pownal	Tovani Residence	10,577.11	10,577.11
Proctor	2 Willow St	580.05	580.05
Proctor	7 Willow St	1,611.00	1,611.00
Proctor	Beyette Residence	23,371.58	23,371.58
Proctor	Capen Residence	6,594.65	6,594.65
Proctor	Former Welch Property	13,259.89	13,259.89
Proctor	King Residence	6,470.10	6,470.10
Proctor	Proctor High School	286,547.95	286,547.95
Proctor	Proctor Water Supply	25,000.00	25,000.00
Proctor	Walkins Residence Brookside Campground	4,110.75 22,559.37	4,110.75 22,559.37
Putney Putney	Melvin Lowell Residence	11,814.38	11,814.38
Putney	Our Lady of Mercy	12,356.56	12,356.56
Putney	Putney Town Hall	4,503.60	4,503.60
Putney	Rayno Property	2,903.01	2,903.01
Putney	Simmonds Residence	15,429.85	15,429.85
Randolph	40 School St	18,416.91	18,416.91
Randolph	Als Pizza & Deli	4,546.85	4,546.85
Randolph	Backus Residence	11,317.65	11,317.65
Randolph	Crowley Rental	24,750.00	24,750.00
Randolph	LaFrance Estate	3,195.00	3,195.00
Randolph	Lawrence Camp Property	24,777.01	24,777.01
Randolph	Scheck Residence	8,692.31	8,692.31
Randolph	Stagecoach Facility	8,540.59	8,540.59
Randolph	The Rose Bowl	8,698.57	8,698.57
Randolph	Watson Residence	10,937.52	10,937.52
Reading	199 Benjamin Drive	6,592.75	6,592.75
Reading	Ellis Residence	600.00	600.00
Richford	Conner Residence	12,529.00	12,529.00
Richford	Fiske Residence	11,400.00	11,400.00
Richford	Passman Residence	3,225.25	3,225.25
Richford	Sandi Murphy	1,460.50	1,460.50
Richford	Fusco Residence	2,879.73	2,879.73
Richmond	449 East Hill Rd	24,437.52	24,437.52
Richmond	Andrews Residence	16,629.42	16,629.42
Richmond	Condon Residence	101.25	101.25
Richmond	Dillon Residence	19,683.57	19,683.57
Richmond	G.C. Morris Residence	5,287.43	5,287.43
Richmond	Garrow Residence	14,869.00	14,869.00
Richmond	Gravelin Property	6,476.21	6,476.21
Richmond	Houle Residence	5,537.28	5,537.28
Richmond	Mayville Residence	1,988.39	1,988.39
Richmond	Michele Bombardier Residence	21,038.94	21,038.94
Richmond Richmond	Peters Residence Richmond Dental	6,023.44 6,300.49	6,023.44 6,300.49
Richmond Richmond	McGowan Residence	6,300.49 4,095.42	4,095.42
Ripton	Pierce/Hendersen Residence	16,103.80	16,103.80
Ripton	Silver Towers Camp	13,850.37	13,850.37
Rochester	Lee Residence	7,957.57	7,957.57
Rochester	Moomjiam Property	6,017.62	6,017.62
Rochester	Wilber Residence	15,447.99	15,447.99
Rockingham	Allen Property	3,983.22	3,983.22
Rockingham	Clayton Residence	8,577.11	8,577.11
Rockingham	former Frink Residence	10,241.26	10,241.26
Rockingham	Gleason Residence	2,154.39	2,154.39
Rockingham	Joyce Kennett Residence	13,771.20	13,771.20
Rockingham	King Residence	12.45	12.45
Rockingham	Mahell Property	9,332.18	9,332.18
Rockingham	Main St Arts	25,000.00	25,000.00
Rockingham	Shari Pulitano Residence	20,817.66	20,817.66
Royalton	Crawford Residence	10,978.91	10,978.91
Royalton	Crawford's Autoland	10,038.72	10,038.72
Royalton	Crino Residence	5,270.72	5,270.72

Site Location	PCF Site Name	Remediation UST Loans	AST Assistance	UST Assistance	Total
Royalton	Orphan Tanks	3,221.50			3,221.50
Royalton	_Soler Residence	14,703.62			14,703.62
Rutland City	12 Giorgetti Blvd	8,772.70			8,772.70
Rutland City Rutland City	Alexander Residence Becks Property	1,173.05 7,430.99			1,173.05 7,430.99
Rutland City	Bisson Property	5,839.50			5,839.50
Rutland City	Blanchard Residence	2,939.99			2,939.99
Rutland City	Carris Reels	12,810.93			12,810.93
Rutland City	Citizens Bank	90,533.06			90,533.06
Rutland City	Deblasio Residence	3,566.29			3,566.29
Rutland City	Derosia Property	2,292.95			2,292.95
Rutland City Rutland City	E & M Realty Hammilton Residence	8,492.61 8,943.78			8,492.61 8,943.78
Rutland City	Hawley Residence	21,045.00			21,045.00
Rutland City	Helo Residence/Wilk Rental Property	4,556.78			4,556.78
Rutland City	Illiano Residence	3,318.51			3,318.51
Rutland City	Kupferer & Martin Prop	8,583.50			8,583.50
Rutland City	Lacroix Property	3,081.81			3,081.81
Rutland City Rutland City	Mac Residence Marotti Residence	9,051.53 5,541.75			9,051.53 5,541.75
Rutland City	Mary Hall Residence	12,520.50			12,520.50
Rutland City	Mazzariello Residence	4,010.87			4,010.87
Rutland City	Melanson Companty	461,404.55			461,404.55
Rutland City	Merchants Row	221,603.56			221,603.56
Rutland City	Murphy Property	3,568.72			3,568.72
Rutland City Rutland City	Myron Jones Apartments Park Place Florist	1,098.20 1,976.62			1,098.20 1,976.62
Rutland City	Patch Residence	7,367.85			7,367.85
Rutland City	Pomykala residence	9,735.63			9,735.63
Rutland City	Pond Meadow Park	6,970.14			6,970.14
Rutland City	Pray Residence	4,837.16			4,837.16
Rutland City	Rabideau Residence	2,310.40			2,310.40
Rutland City Rutland City	Ramada Inn Ramsay Residence	8,664.43 6,531.16			8,664.43 6,531.16
Rutland City	Regency Manor	30,862.33			30,862.33
Rutland City	Reith Residence	5,744.16			5,744.16
Rutland City	Rutland Community Land Trust	25,000.00			25,000.00
Rutland City	Rutland County Comm Land Trust	25,537.00			25,537.00
Rutland City	Rutland Masonic Temple Rutland Middle School	23,317.82			23,317.82
Rutland City Rutland City	Rutland Parks - White Pool	12,495.10 19,601.31			12,495.10 19,601.31
Rutland City	Sargent Residence	13,561.86			13,561.86
Rutland City	Smart Property	8,219.26			8,219.26
Rutland City	Steibly Residence	3,828.59			3,828.59
Rutland City	Templewood Court	16,207.96			16,207.96
Rutland City	Tice Residence	20,342.48			20,342.48 7.768.63
Rutland City Rutland City	Travel Inn Trolley Barn Square	7,768.63 24,697.94			24,697.94
Rutland City	Two J's and Four M's Inc	362.00			362.00
Rutland City	Utley Res 15 Baxter St	382.50			382.50
Rutland City	VT Achievement Center	15,118.89			15,118.89
Rutland City	Wisch Property	11,039.76			11,039.76
Rutland City Rutland City	Wolvern Residence Pier Point Learning Center	21,940.12 4,946.87			21,940.12 4,946.87
Rutland City	Aldous Funeral Home	4,940.67			4,297.10
Rutland City	Trust Company of Vermont	8,489.84			8,489.84
Rutland Town	Keenan Residence	4,518.40			4,518.40
Rutland Town	Bradley Residence	4,302.45			4,302.45
Ryegate	Balko Residence	4,768.94			4,768.94
Ryegate Salisbury	_ Davidson Residence	5,646.63			5,646.63
Shafsbury	_ LaRock Residence Adelberg-Miller Residence	27,984.63 6,438.36			27,984.63 6,438.36
Shafsbury	Adelberg-Miller Schoolhouse	6,525.01			6,525.01
Shaftsbury	Berkeley Residence	7,090.32			7,090.32
Shaftsbury	Forbes Residence	9,507.33			9,507.33
Shaftsbury	former Thompson Garage	9,418.59			9,418.59
Shaftsbury	Gardner Property	11,527.51			11,527.51
Shaftsbury Shaftsbury	Laplaca Property Mance Residence	608.75 6,733.78			608.75 6,733.78
- Crianassary	Mario Residence	0,700.70			0,700.70

Site Location	PCF Site Name	Remediation	UST Loans	AST Assistance	UST Assistance	Total
Sharon	Blakeman's Residence	5,689.51				5,689.51
Sharon	Durkee Residence	10,122.72				10,122.72
Sharon	Sharon Aldrich Residence	4,303.50				4,303.50
Shelburne	Babbot Residence	5,631.12				5,631.12
Shelburne	Bakeman UST	1,326.73				1,326.73
Shelburne	Barkeaters Restaurant	491.10				491.10
Shelburne Shelburne	Bill Boisvine Residence/Shelburnwood Co-op Burroughs Residence	8,956.22 5,616.95				8,956.22 5,616.95
Shelburne	Clapp Residence	8,365.08				8,365.08
Shelburne	Crone Residence	4,892.80				4,892.80
Shelburne	Cucina Antica	2,152.82				2,152.82
Shelburne	Deutscher Residence	2,898.00				2,898.00
Shelburne	Fisher Residence	13,803.32				13,803.32
Shelburne	Frechetta Residence	20,372.61				20,372.61
Shelburne	Kelly Residence	2,250.26				2,250.26
Shelburne	Loeffler Residence	14,385.36				14,385.36
Shelburne	McNeil Property	3,666.72				3,666.72
Shelburne	Murray Residence	2,027.00				2,027.00
Shelburne	Ouellette Residence	7,682.96				7,682.96
Shelburne	Precourt & Investment Co	1,387.47				1,387.47
Shelburne	Richardson Residence	9,527.82				9,527.82
Shelburne Shelburne	Rite Aid Shelburne Corp	1,701.41 138,031.82				1,701.41 138,031.82
Shelburne	Shelburne Inn	22,091.18				22,091.18
Shelburne	Shelburne Museum	8,838.89				8,838.89
Shelburne	Sheppard Residence	4,815.67				4,815.67
Shelburne	Thomas Koerner Residence	3,210.00				3,210.00
Shelburne	Vermont Day School	24,750.00				24,750.00
Shelburne	High Acres Farm	5,520.70				5,520.70
Sheldon	Phyllis LaCoste Spill	7,588.30				7,588.30
Sheldon	Wolcott Residence	5,155.80				5,155.80
Shrewsbury	_Joseph Orlich	25,000.00				25,000.00
	n 929 Shelburne Rd	42,098.87				42,098.87
	n Coats Residence	1,217.51				1,217.51
	n Dandurand Residence	715.00				715.00
_	n DeMaroney Residence	5,929.09				5,929.09
	n Dooley Residence	3,860.62 4,829.17				3,860.62 4,829.17
_	n Dubois Property n Farrell Residence	7,827.06				7,827.06
	n Fisher Residence	10,536.35				10,536.35
_	n Former Alco Equipment Building	85,863.43				85,863.43
	n Handy's Twnhse Motel	2,937.83				2,937.83
	n Hoechner/Shelburne Road Gulf	18,947.64				18,947.64
South Burlington	n Kleh Residence	4,391.86				4,391.86
South Burlington	n Lawler Residence	750.00				750.00
South Burlington	n Mason Residence	4,770.24				4,770.24
	n McCrae Property	14,150.68				14,150.68
	n Merrill Residence	15,054.83				15,054.83
South Burlington		6,365.29				6,365.29
_	n Peden Residence	350.00				350.00
	n Peters Residence	750.00				750.00
_	n Poole Residence n Rochleau Property	10,999.24 160,217.38				10,999.24 160,217.38
	n Sarvak Residence	5,629.10				5,629.10
_	n Sherwin Williams Plaza	21,835.87				21,835.87
-	n Stonehedge Condo Complex	11,034.45				11,034.45
	n Szczerbak Residence	544.20				544.20
South Burlington		6,052.54				6,052.54
South Burlington	<u>n</u> Whitmore Property	2,427.50				2,427.50
South Hero	Dallas Property	18,571.15				18,571.15
South Hero	Fay Residence	5,658.47				5,658.47
South Hero	Harvey Property	6,198.38				6,198.38
South Hero	Laughlin Property	31,906.17				31,906.17
South Hero	Melcher Property	112,063.31				112,063.31
South Hero	_ Summers Residence	3,161.61				3,161.61
Springfield	2 Valley Street Property	6,896.35				6,896.35
Springfield	Bartley Property Batchelder Residence	12,197.37				12,197.37
Springfield Springfield		2,343.76 9,925.42				2,343.76
Springfield	Black River	9,925.42				9,925.42

Site Location	PCF Site Name	Remediation UST Loans	AST Assistance	UST Assistance	
Springfield	Bosley Residence	6,370.13			6,370.13
Springfield	Callum/Maguire Residence	19,709.98			19,709.98
Springfield	Crowley Residence	1,280.45			1,280.45
Springfield	Daniel Lewis Residence Freddie Mac	4,590.45 25,000.00			4,590.45 25,000.00
Springfield Springfield	Goding Residence	25,000.00			21,891.01
Springfield	Great Brook	360.00			360.00
Springfield	Hammond Residence	2,922.07			2,922.07
Springfield	Harmer Residence	4,790.56			4,790.56
Springfield	Healthcare & Rehab Services	5,354.91			5,354.91
Springfield	Hunt Residence	13,629.08			13,629.08
Springfield	Johnson Property	3,780.95			3,780.95
Springfield	Jones & Lamson	45,178.62			45,178.62
Springfield	Mitroff Residence	2,444.37			2,444.37
Springfield	Park Residence	32,620.02			32,620.02
Springfield	Peloquin Residence	11,868.56			11,868.56
Springfield	Pierce Residence	7,472.81			7,472.81
Springfield	Springfield Humane Soc	16,426.63			16,426.63
Springfield	Thompson Residence	7,002.18			7,002.18
Springfield	Windy Hill Acres	996.42			996.42
Springfield	Wheelock Residence	10,483.28			10,483.28
St. Albans City	Decker Residence	11,384.57			11,384.57
St. Albans City	Desrochers Residence	20,159.12			20,159.12
St. Albans City St. Albans City	Dowling Warehouse Dutkiewicz Residence	4,545.95 5,779.00			4,545.95 5,779.00
St. Albans City	former Wildcat Property	12,782.35			12,782.35
St. Albans City	Franklin Apartments	4,816.16			4,816.16
St. Albans City	Gagne Residence	28,170.00			28,170.00
St. Albans City	Gibson Residence	11,112.01			11,112.01
St. Albans City	Grand Union Shopping Plaza	2,621.00			2,621.00
St. Albans City	Harrison Residence	6,814.54			6,814.54
St. Albans City	Hobbs Residence	7,447.21			7,447.21
St. Albans City	Kapic Residence	15,386.29			15,386.29
St. Albans City	Kliburn Residence	20,489.82			20,489.82
St. Albans City	Moose Lodge	384.80			384.80
St. Albans City	Shepard Residence	2,740.66			2,740.66
St. Albans City	Stell Property	14,772.92			14,772.92
St. Albans City	Wold Residence	19,900.22			19,900.22
St. Albans Town		10,462.02			10,462.02
	Graham Residence	5,634.00			5,634.00
	Greenia Residence Hopkins Residence	24,991.15 10,705.55			24,991.15 10,705.55
St. Albans Town	•	14,652.42			14,652.42
	Robinson Residence	24,500.83			24,500.83
	St. Albans Air Force Station	5,864.65			5,864.65
St. George	Cheryl Thomas Property	13,753.78			13,753.78
St. Johnsbury	Adams Residence	847.30			847.30
St. Johnsbury	Berube Property	17,060.77			17,060.77
St. Johnsbury	Black Bear Tavern	3,821.78			3,821.78
St. Johnsbury	Canterbury Inn	38,757.69			38,757.69
St. Johnsbury	Carlet, Gilson & Harley	29,238.49			29,238.49
St. Johnsbury	former House of Pizza	9,762.78			9,762.78
St. Johnsbury	Former Sears Building	1,261.08			1,261.08
St. Johnsbury	Frank Adams School	2,266.37			2,266.37
St. Johnsbury	Gochee Residence	4,386.00			4,386.00
St. Johnsbury	Grace United Methodist Church	65,685.33			65,685.33
St. Johnsbury	Jim Avery Residence	2,640.87			2,640.87
St. Johnsbury	Mary Scott Spill	2,343.65 33.706.17			2,343.65
St. Johnsbury	McCormick & Company	22,706.17 2,207.87			22,706.17
St. Johnsbury St. Johnsbury	Niles Residence Noble Residence	2,207.87 67,804.18			2,207.87 67,804.18
St. Johnsbury	Northeast Collision Center	67,804.16 21,712.51			21,712.51
St. Johnsbury	Northern Petroleum	107.75			107.75
St. Johnsbury	Palmers Dry Cleaners	8,440.17			8,440.17
St. Johnsbury	St. Johns Church	3,641.78			3,641.78
St. Johnsbury	Thurston Residence	19,826.58			19,826.58
St. Johnsbury	Wes Ward Auto Repair	4,799.96			4,799.96
St. Johnsbury	Choate Property	4,766.86			4,766.86
St. Johnsbury	Hale Residence	1,941.25			1,941.25
J. Johnsbury	. Tale Residence	1,041.20			1,041.2

Site Location	PCF Site Name	Remediation	UST Loans	AST Assistance	UST Assistance	Total
Starksboro	Chamberlain Property	4,929.03				4,929.03
Starksboro	Kamencick Property	24,555.57	•			24,555.57
Starksboro	Michaud Residence	15,174.82				15,174.82
Starksboro	Paul Residence	14,137.87				14,137.87
Starksboro	Pecor Residence	900.50				900.50
Starksboro	Rheaume Residence	382.27				382.27
Stockbridge Stockbridge	Elizabeth Gendron Residence Goodman Residence	13,972.99 22,468.55				13,972.99 22,468.55
Stockbridge	Tweed Rover	5,093.71				5,093.71
Stowe	Barber Residence	2,645.41				2,645.41
Stowe	Bensley Residence	1,917.70				1,917.70
Stowe	Berry Residence	5,064.57				5,064.57
Stowe	Berson Property	8,189.03	i			8,189.03
Stowe	Bouramia Residence	6,494.47	•			6,494.47
Stowe	Breeden Residence	4,019.65				4,019.65
Stowe	Brookwood Residential Care Facility	19,710.14				19,710.14
Stowe	Cady Hill Road	10,497.43				10,497.43
Stowe	Cape Cod Rd	3,645.13				3,645.13
Stowe Stowe	Chelsea Acres Comey Residence	3,700.98 5,724.91				3,700.98 5,724.91
Stowe	Dann Residence	36,933.64				36,933.64
Stowe	Darkside Snowboards	2,355.72				2,355.72
Stowe	Davis Residence	5,017.15				5,017.15
Stowe	Drury Residence	1,796.17				1,796.17
Stowe	Dumont Residence	17,289.86	i			17,289.86
Stowe	Dunn Residence	1,827.45	i			1,827.45
Stowe	Eliason Residence	4,074.85	i			4,074.85
Stowe	Fagan Residence	1,219.84				1,219.84
Stowe	Ferguson Residence	2,237.45				2,237.45
Stowe	Foreman Residence	2,799.88				2,799.88
Stowe Stowe	Foster's Place Gallaher Residence	14,093.19 422.40				14,093.19 422.40
Stowe	Gerard Residence	535.50				535.50
Stowe	Golden Eagle Resort	6,874.76				6,874.76
Stowe	Gorham Residence	9,508.69				9,508.69
Stowe	Grant Residence	14,597.18				14,597.18
Stowe	Griffiths Residence	234.14				234.14
Stowe	Hall Property	5,346.80				5,346.80
Stowe	Haslam Residence	4,359.49				4,359.49
Stowe	Heath Residence	58,286.39				58,286.39
Stowe	Herrington Residence	39,644.46				39,644.46
Stowe Stowe	Hullfish/LuPone Residence John Henzel Residence	17,693.95 24,801.14				17,693.95 24,801.14
Stowe	Le Chateau Briand Condo	28,288.28				28,288.28
Stowe	Lewia Residence	2,268.99				2,268.99
Stowe	Libby Residence	8,156.12				8,156.12
Stowe	McCarthy Residence	16,145.89				16,145.89
Stowe	McIntyre Residence	5,801.89	1			5,801.89
Stowe	Mendez Residence	8,319.40				8,319.40
Stowe	Miller Residence	3,093.01				3,093.01
Stowe	Moran Residence	23,781.87				23,781.87
Stowe	Mountain Rd Resort	6,729.10				6,729.10
Stowe Stowe	Napolitano Residence Notchbrook Condos	9,912.78 1,083.97				9,912.78 1,083.97
Stowe	Partridge Residence	4,442.25				4,442.25
Stowe	Pratt Residence	2,392.23				2,392.23
Stowe	President's House	2,220.36				2,220.36
Stowe	Rauch Residence	2,954.76	i			2,954.76
Stowe	Riley Residence	7,538.22				7,538.22
Stowe	Spear Residence	4,604.32				4,604.32
Stowe	Stoneybrook Condos	15,468.42				15,468.42
Stowe	Stowe Motel	4,607.24				4,607.24
Stowe	Stowe Rec Center	11,620.93				11,620.93
Stowe	Stowe Village Apartments	5,807.94 7,375.58				5,807.94 7,375.58
Stowe Stowe	Sweet & Burt Bulk Facility Ten Acres Lodge	7,375.58 9,280.89				7,375.58 9,280.89
Stowe	Toll House Conference Center	46,801.63				46,801.63
Stowe	Town & Country Resort	8,142.28				8,142.28
Stowe	Vermont Ski Dorm	3,006.67				3,006.67
		0,000.01				5,000.01

te Location	PCF Site Name	Remediation	UST Loans	AST Assistance	UST Assistance	Total
Stowe	Weaver Residence	5,342.85				5,342
Stowe	Winchell Residence	8,107.54	8,107.54			8,107
Strafford	Brick Store	4,293.88	3			4,293
trafford	Delfino Residence	23,978.94	ļ			23,978
trafford	Gramling Residence	558.38				558
tratton	Richter Residence	7,263.94				7,263
Stratton	Stratton Mountain Corp.	21,140.34	ļ			21,140
Sudbury	Sudbury Town Hall	21,822.82	2			21,822
underland	Bacon Residence	470.93	3			470
Sunderland	Estate of Adam John Mugni Sr	17,752.16	3			17,752
Sunderland	Moore Residence	6,316.93	3			6,316
Sunderland	Nemchek Property	2,010.85	5			2,010
utton	Garret Keizer Residence	21,630.37	•			21,630
utton	Hendricks Residence	3,622.34	ļ			3,622
utton	King George Ranch	16,432.45	j			16,432
utton	Pauline Rivers	12,469.96				12,469
utton	Richard Michaud	12,170.00				12,170
wanton	12 Lake Street	3,767.23				3,76
wanton	Barrett Residence	6,625.64				6,625
wanton	Beyor Residence	11,839.36				11,839
wanton	Cooper Residence	8,592.60				8,592
wanton	Demar Residence	20,767.12				20.76
wanton	Dulude Property	3,899.61				3,89
	' '					
wanton	Lake Champlain	7,229.13				7,22
wanton	Letourneau Residence	20,723.14				20,72
hetford	Flaherty Residence	24,735.02				24,73
hetford	McCosker Residence	5,806.42				5,80
hetford	Sanborn Property	2,729.14				2,72
hetford	Smith Residence	1,864.31				1,86
inmouth	Williams Residence	21,388.34				21,38
opsham	Caughey Residence	5,345.30)			5,34
opsham	Elias Howes Residence	16,607.92	<u>)</u>			16,60
opsham	Howes Residence	6,476.57	•			6,470
opsham	Topsham Telephone Co	4,044.00)			4,04
opsham	Brett Property	12,893.53	3			12,89
ownshend	Conlin Property	879.92	2			87
ownshend	Moyer Residence	3,092.13	3			3,09
ownshend	Smith Property	10,156.27				10,15
ownshend	Valley Cares	1,980.71				1,98
roy	Charlotte Cote Property	958.80				95
roy	Crane Residence	16,117.96				16,11
roy	Hamelin Property	8,208.96				8,20
roy	Leamy Residence	20,202.20				20,20
roy	Salimbay Property	7,990.22				7,99
-	Yeskoo Residence	23,535.30				23,53
roy unbridge						
•	Sporn Residence	1,409.94				1,40
unbridge	Chester Residence	4,642.86				4,64
unbridge	Decato/Ray Residence	11,974.12				11,97
nderhill	Brodie Residence	2,954.95				2,95
nderhill	Cilly Hill Road	5,585.25				5,58
nderhill	Fimley Residence	4,735.12				4,73
nderhill	Norton Residence	25,000.00				25,00
nderhill	Panner Residence	6,583.08				6,58
nderhill	Priscilla Brown	3,946.78				3,94
nderhill	Roberts Residence	14,765.67	•			14,76
nderhill	Trudeau Residence	6,516.27	•			6,51
ergennes	Addison County Chiropractic	39,605.42	2			39,60
ergennes	Former Hannahs Market	5,915.54	ļ			5,91
ergennes	Lake Champlain Maritime Museum	23,686.64	ļ			23,68
ergennes	Safford Residence	9,619.55				9,61
ernon	Hensel Residence	2,392.57				2,39
ershire	Colin Nichols Apartment	,				19,18
ershire	Vershire Town Garage	19,189.67 10,295.02				10,29
ictory	Rich Residence	25,000.00				25,00
	Arace Residence	11,883.06				11,88
/aitsfield						
/aitsfield	Barkan Residence	23,190.16				23,19
	Jackson Residence	3,698.79	,			3,698
		01 050 00	·			21,359
Waitsfield Waitsfield	Magoon Residence	21,359.33	}			

Site Location	PCF Site Name	Remediation UST Loans	AST Assistance	UST Assistance	Total
Waitsfield	Viens Residence	4,174.70			4,174.70
Waitsfield	Wait Farm Inn	12,091.42			12,091.42
Waitsfield Waitsfield	Whitehorse Inn Mehuron's at Village Square	12,353.89 6,970.18			12,353.89 6,970.18
Wallingford	74 River St	1,831.50			1,831.50
Wallingford	Czar Residence	1,513.71			1,513.71
Wallingford	Dubeaus Residence	6,835.26			6,835.26
Wallingford	Tiplady Residence	24,984.04			24,984.04
Waltham	Gevry Moble Home Park	174,739.74			174,739.74
Wardsboro	Fuiks Residence	2,309.05			2,309.05
Wardsboro	Williams Residence	2,237.62			2,237.62
Warren	Ambriano Property	9,646.84			9,646.84
Warren	Bethmann Residence	10,346.66			10,346.66
Warren	Bodell Fisher Property	11,576.02			11,576.02
Warren	Brinling Residence	4,051.39			4,051.39
Warren	Byrne Property	7,278.29			7,278.29
Warren	Cohen Residence	17,015.85			17,015.85
Warren	Paquin Property	10,842.77			10,842.77
Warren Warren	Powderhound Inn Price Residence	11,414.95 1,597.55			11,414.95 1,597.55
Warren	Segal Residence	48,469.28			48,469.28
Warren	Thomae Residence	3,930.80			3,930.80
Warren	Valley Area Real Estate	12,243.15			12,243.15
Warren	Ward Residence	19,213.07			19,213.07
Washington	Henrikson Residence	8,527.30			8,527.30
Waterbury	10 Randall St	14,467.33			14,467.33
Waterbury	118 South Main St	5,452.24			5,452.24
Waterbury	131 South Main St	10,542.26			10,542.26
Waterbury	132 South Main St	12,642.05			12,642.05
Waterbury	133 South Main St	19.35			19.35
Waterbury	137 South Main St	20,698.00			20,698.00
Waterbury	15 Elm St	1,197.90			1,197.90
Waterbury	15-17 Randall St	270.00			270.00
Waterbury	18 Randall St	8,526.01 123.75			8,526.01 123.75
Waterbury Waterbury	21 Randall St 25-27 Randall St	16,547.56			16,547.56
Waterbury	3 Elm St	4,811.33			4,811.33
Waterbury	33 North Main St	15,066.18			15,066.18
Waterbury	33 Randall St	9,350.03			9,350.03
Waterbury	36 Randall St	21,841.72			21,841.72
Waterbury	36 Union St	78.75			78.75
Waterbury	38 Union St	123.75			123.75
Waterbury	4 Healy Ct	101.25			101.25
Waterbury	4 O'Hear Ct	16,146.13			16,146.13
Waterbury	40 Randall St	11,874.91			11,874.91
Waterbury	42 Winooski St	191.25			191.25
Waterbury	51 South Main St	92.25			92.25
Waterbury	8 Randall St	112.50			112.50
Waterbury	89 South Main St	25,000.00 1,170.60			25,000.00
Waterbury Waterbury	93 South St 95 South Main St	1,170.69 6,574.68			1,170.69 6,574.68
Waterbury	Alex Brecher Residence	917.00			917.00
Waterbury	Burt Residence	346.56			346.56
Waterbury	Burt Residence (formaerly S2006281)	15,465.82			15,465.82
Waterbury	Daye Residence	17,185.57			17,185.57
Waterbury	Dewey/Joy Residence	36,026.80			36,026.80
Waterbury	Finucane Residence	1,948.75			1,948.75
Waterbury	Griffith Residence	17,517.58			17,517.58
Waterbury	Gunner McCain 3 Warren Court	67.50			67.50
Waterbury	Jelley Residence	13,943.17			13,943.17
Waterbury	McGreavy Residence	123.75			123.75
Waterbury	Minard Residence	8,359.82			8,359.82
Waterbury	Multiple Waterbury Sites	2,250.00			2,250.00
Waterbury	Murray Residence	8,826.15			8,826.15
Waterbury	Neudorfer Furniture	6,144.77			6,144.77
Waterbury	O'Kane Residence	22,859.60			22,859.60
Waterbury	Owen Residence	10,992.30 22,640.63			10,992.30
Waterbury	Park Row Café	22,640.63			22,640.63
Waterbury	Parker Residence	4,085.32			4,085.32

Site Location	PCF Site Name	Remediation	UST Loans	AST Assistance	UST Assistance	Total
Waterbury	Piotrowski Residence	3,236.08				3,236.0
Waterbury	Quinn Residence 6 Randall St		279.45			279.4
Naterbury	Ray's Autobody	22,882.24				22,882.2
Waterbury	Sanders Residence	7,092.20				7,092.2
Waterbury	Schnarr Residence	8,752.73				8,752.7
Waterbury	Soil Staging/Ice Rink	11,337.18				11,337.1
Waterbury	Whalley Trailer Park	8,304.52				8,304.5
Waterbury Waterford	Yavitz Residence Bugbee Residence	13,269.29				13,269.2
Waterford	Classen's Crane Service	5,437.32 113.43				5,437.3 113.4
Waterford	Farr Property	1,360.53				1,360.5
Waterville	Coons Residence	9,587.76				9,587.7
Waterville	Gray Apartment Building	23,344.70				23,344.1
Waterville	Judevine Farm	25,013.50				25,013.
Weathersfield	Deborah Reed Residence	14,168.78				14,168.7
Weathersfield	Exit 8 Mobil	312,788.20				312,788.2
Weathersfield	Mackinnon Residence	4,035.80				4,035.8
Weathersfield	Russell's Autobody	4,329.75	5			4,329.7
Weathersfield	Dolobowsky Residence	5,227.93	3			5,227.9
Wells	Rosen Property	5,009.00)			5,009.0
West Fairlee	W. Fairlee Congregational Church	5,015.96	3			5,015.9
West Fairlee	West Residence	15,688.00				15,688.0
West Rutland	Springer Residence	25,000.00				25,000.0
West Windsor	Brown Farm	6,258.16				6,258.
West Windsor	Clifford Estate	7,824.11				7,824.
West Windsor	Koerner Residence	116,110.47				116,110.4
West Windsor	MacEachern Residence	1,583.65				1,583.6
Westfield	Berry Creek Farm	24,670.59				24,670.5
Westford	Kiely Residence	1,132.50				1,132.5
Westford Westford	LaFountain Residence	3,772.53				3,772.5 513.4
Westminster	Westford School Gehly Residence	513.45 1,970.46				1,970.4
Westminster	Ina Beck Res	21,558.93				21,558.9
Westminster	Johnson Residence(Villers)	18,577.42				18,577.4
Westminster	Licygiewicz Residence	24,039.17				24,039.1
Westminster	Roadside	368.00				368.0
Westminster	Taylor Residence	3,772.52				3,772.5
Westminster	Young Residence	4,583.12	2			4,583.1
Westmore	Gwatkin Residence	7,683.22	2			7,683.2
Westmore	Nichols/Moot Residence	14,922.40)			14,922.4
Weston	Dayton Residence	1,016.95				1,016.9
Weston	Decell Residence	18,226.37				18,226.3
Weston	James Farrar Residence	531.00				531.0
Weston	MacNellis Residence	4,469.38				4,469.3
Weston	Travis Residence	1,587.50				1,587.5
Weston	Weston Post Office	45,387.19				45,387.1
Weybridge	Humphrey Residence	13,461.78				13,461.7
Weybridge Whiting	Weybridge Town Garage Kirby Residence	7,970.43 6,861.45				7,970.4 6,861.4
Whitingham	Bonnie Watson Residence	270.50				270.5
Williamstown	75 High Street	5,099.30				5,099.3
Williamstown	Cheney Residence	24,440.35				24,440.
Williamstown	Clark Residence	1,428.92				1,428.9
Williamstown	Knight Residence	3,699.56				3,699.5
Williamstown	Paige Residence	3,226.24				3,226.2
Williamstown	Williamstown Flood	2,290.38				2,290.3
Williston	Alden Bryan Residence	1,616.43	3			1,616.4
Williston	Brunelle Residence	6,669.60				6,669.
Williston	Burroughts Residence	8,315.00				8,315.0
Williston	Carpenter Residence	9,214.24				9,214.2
Williston	Christ Memorial Church	10,664.13				10,664.
Williston	Church of the Nazarene	5,337.69				5,337.
Williston	Ciosek Residence	7,063.90				7,063.9
Williston	Degree Residence	24,750.00				24,750.0
Williston	Isham Oil Spill	10,337.35				10,337.3
Williston	Klandl Residence	17,522.75				17,522.7
Williston	Lamell Residence	24,560.15				24,560.1
VA/:III:-4		4,477.10				
Williston Williston	McBournie Residence O'Brien Farm	4,477.10 112,426.11				4,477.1 112,426.1

te Location	PCF Site Name	Remediation UST Loan	s AST Assistance UST Assistance	
Williston	Park Residence	3,396.34		3,396
Williston	Raymond Residence	4,491.38		4,491
Williston	Roadside Release	577.00		577
Williston	Trombley Residence	11,621.66		11,621
Wilmington	Becker Property	355.00		355
Wilmington	Begley Residence	768.00		768
Vilmington	Bertelsen Residence	4,571.43		4,571
Vilmington	Cole Property	19,751.53		19,751
Vilmington	former Klara Simpla Store	17,671.20		17,671
Vilmington	Gaszek Residence	2,428.21		2,428
Vilmington	Higley Hill Rd	11,696.44		11,696
Vilmington	Horizon Inn	31,891.21		31,891
/ilmington	Nidos Service Station	1,719.00		1,719
/ilmington	Walowit Residence	447.87		447
/indham	Donahoe Property	6,532.87		6,532
/indham	Sahin Residence	9,760.37		9,760
/indsor	18 Central St	16,209.78		16,209
/indsor	65 State St	66,981.27		66,981
/indsor	Bunker Hill Community Co-op MHP	4,919.66		4,919
indsor	Cummings Residence	24,749.21		24,749
/indsor	George Residence	5,544.35		5,544
/indsor	Johnson Residence	4,164.89		4,164
/indsor	Land Air Express	4,925.31		4,92
/indsor	Lori Residence	24,774.07		24,774
/indsor	Namco Building	17,245.15		17,24
/indsor	Putnam Building	4,998.21		4,998
/indsor	Townsend Residence	21,336.36		21,330
/inhall	Bellman Residence	7,146.62		7,146
/inhall	Bromley Knolls	7,887.72		7,88
/inhall	Fawcett Residence	8,476.37		8,476
/inhall	Intervale Condo Owners	1,563.30		1,56
/inhall	Rubenstein Residence	1,764.82		1,764
/inhall	Shapiro Residence	14,875.75		14,87
/inhall	Sherrif Residence	6,093.33		6,093
/inhall	Stone Lodge	10,685.87		10,68
/inhall	Stones Lodge	9,547.35		9,54
/inhall	William Brett Property	12,091.44		12,09
/inhall	Fuchs Residence	3,133.32		3,13
/inooski	Boisjoli Property	10,808.86		10,808
/inooski	Edward Jones Investments	6,030.84		6,030
/inooski	Niguette Property	11,568.55		11,568
/inooski	Parent Property	1,686.44		1,68
/inooski	Wiggens Concrete	3,094.86		3,09
/olcott	Lloyd Property	16,971.38		16,97
/olcott	Merrill Residence	6,600.31		6,600
olcott	Wolcott Store	20.75		2
loodbury	Bottinelli Residence	19,206.38		19,20
oodbury	Payette Residence	1,663.37		1,66
loodbury	Whalen Residence	20,334.60		20,334
loodbury	Celley Sugarhouse	4,722.35		4,72
loodford	Residence	1,299.67		1,29
oodford	Woodford Lake Estates	6,968.19		6,96
oodstock	5394 Rte. 4 Woodstock Rd	2,186.40		2,18
oodstock	Alicia Patterson Estate	1,451.10		1,45
oodstock	Billings Residence	1,995.18		1,99
oodstock	Blake Hill Condos	1,981.79		1,98
oodstock	Farlow Residence	1,088.05		1,08
oodstock	Former Cabot Building	10,800.90		10,800
oodstock	Goode Residence	9,808.20		9,80
oodstock	Gordon Clow	5,493.92		5,49
oodstock	Grew Residence	585.00		58
	Hathorn Hill Condo Unit 1 & 2			
oodstock		511.64 0.555.40		51 ⁻
/oodstock	Kendall Residence	9,555.49		9,555
Voodstock	Lyczak Residence	2,784.95		2,784
Voodstock	McGrade Residence	2,053.50		2,053
Voodstock	Rte. 4 Bridge 44	360.51		360
Voodstock	Schimmelpfennig Residence	3,676.29		3,676
/oodstock	Sharp Residence	22,708.56		22,708
Voodstock	Smith Residence	3,902.09		3,902

Site Location	PCF Site Name	Remediation	UST Loans	AST Assistance	UST Assistance	Total
Woodstock	Steiner Residence	1,006.10				1,006.10
Woodstock	White Cottage Snack Bar	1,585.00				1,585.00
Woodstock	Woodstock Elementary School	260,005.53				260,005.53
Woodstock	Woodstock Rec Center	9,426.18				9,426.18
Woodstock	Woodstock Resort Spill	11,597.56				11,597.56
Woodstock	Woodstocker Inn	3,008.03				3,008.03
Worcester	Morse Residence	14,098.98				14,098.98
Worcester	Rachel Young Property	15,963.80				15,963.80
Statewide	H580GRANTS	155,016.25		2,738,517.94	1,166,848.38	4,060,382.57
Statewide	Loan Program		56,938.55			56,938.55
Statewide	PCF1926	39,979.04				39,979.04
Total		21,471,810.52	56,938.55	2,738,517.94	1,166,848.38	25,434,115.39

Attachment 3B Expenditures by Site - July 2017 Through June 2018 Heating Oil

Site Location	PCF Site Name	Remediation	AST Assistance	UST Assistance	Total
Barre City	Washington Apartments	6,528.05			6,528.05
Barre City	Trow & Holden	3,997.25			3,997.25
Barre City	Gingras Residence	9,834.80			9,834.80
Barre City	Pride Inc Property	17,862.61			17,862.6
Barre City	Badeau Residence	16,320.04			16,320.04
Barre Town	Kelty Residence	21,227.08			21,227.08
Barton	_ Chamberlan Residence	1,025.97			1,025.97
Bennington	Bennington Fish Culture Station	1,639.92			1,639.92
Bennington	Prouty Property	7,879.31			7,879.3
Berlin	_ Chartrand Residence	14,004.60			14,004.6
Bradford	Former Whites Milking Company	11,047.28			11,047.2
Brattleboro	_Cole Residence	10,650.51			10,650.5
Brighton	_ Brighton Town Hall	4,376.73			4,376.7
Burke	Wooster Residence	772.19			772.1
Burlington	Apt Building - Anne Keenan Property	664.35			664.3
Burlington	Gottesman Residence	4,822.96			4,822.9
Burlington	Fortune Residence	2,095.40			2,095.4
Cambridge	_Raymond Residence	16,527.29			16,527.2
Charlotte	St. Clair Group Property	1,928.03			1,928.0
Charlotte	_ Chutter Residence	5,680.10			5,680.1
Concord	Spencer Property	3,802.80			3,802.8
Concord	Charlotte Health Residence	7,716.83			7,716.8
Cornwall	_Fuller Residence	442.81			442.8
Derby	_ Citizens Utilities Pine Hill Warehouse	-7,427.09			-7,427.0
Dover	United Reform Church	1,880.52			1,880.5
Enosburg	Fiske Residence	997.00			997.0
Essex	Gunelic Property	1,455.03			1,455.0
Essex	James Residence	5,309.03			5,309.0
Essex	_Flex-A-Seal	19,113.99			19,113.9
Fair Haven	Boyce Residence	6,755.92			6,755.9
Fayston	Eurich Residence	3,513.85			3,513.8
Ferrisburg	_ White Residence	5,463.15			5,463.1
Greensboro	_Utevsky Residence	8,329.01			8,329.0
Hardwick	Leach Residence/Donna Property	250.00			250.0
Hardwick	_ Judkins Residence (Evergreen Manor)	22,497.73			22,497.7
Hinesburg	Nosset Residence	2,616.50			2,616.5
Holland	Berry Residence	8,734.84			8,734.8
Hubbardton	Dartley Residential Property 2	2,774.80			2,774.8
Johnson	Cote Residence	747.00			747.0
Killington	Pico Administration	1,375.81			1,375.8
Killington	Orourke Residence	3,716.54			3,716.5
Landgrove	_ Jeffrey Residence	1,803.80			1,803.8
Londonderry	_ Haight Property	4,118.29			4,118.2
Ludlow	McBride Residence	1,617.47			1,617.4
Lunenburg	_Lewis Residence	11,017.03			11,017.0
Lyndon	_Blair Residence	2,248.34			2,248.3
Middlebury	Hunt Farm	500.00			500.0
Middlebury	Former ACA Building/MNFC	2,010.00			2,010.0
Milton	Guay Residence	24,999.35			24,999.3
Milton	_ Monohan Residence	1,149.45			1,149.4
Montpelier	_ Jacobs' Property	1,923.55			1,923.5
Orange	Gomo Residence	24,139.60			24,139.6
Peru	Schow Residence	2,882.89			2,882.8
Pittsford	_St. Alfonsus Parish	257.30			257.3
Plainfield	Goddard College - Sculpture Building	30,743.89			30,743.8
Pownal	_ Jeff Miller Residence	648.03			648.0
Richford	_Fusco Residence	2,879.73			2,879.7
Richmond	McGowan Residence	4,095.42			4,095.4
Dutland City	Melanson Companty	4,157.60			4,157.6
-	Merchants Row	2,571.70			2,571.7
Rutland City Rutland City					7,088.2
-	Tice Residence	7,088.28			7,000.2
Rutland City		7,088.28 4,946.87			
Rutland City Rutland City	Tice Residence				4,946.8
Rutland City Rutland City Rutland City Rutland City Rutland City	Tice Residence Pier Point Learning Center	4,946.87			4,946.8 4,297.1
Rutland City Rutland City Rutland City Rutland City	Tice Residence Pier Point Learning Center Aldous Funeral Home	4,946.87 4,297.10			4,946.8 4,297.1 8,489.8 4,518.4

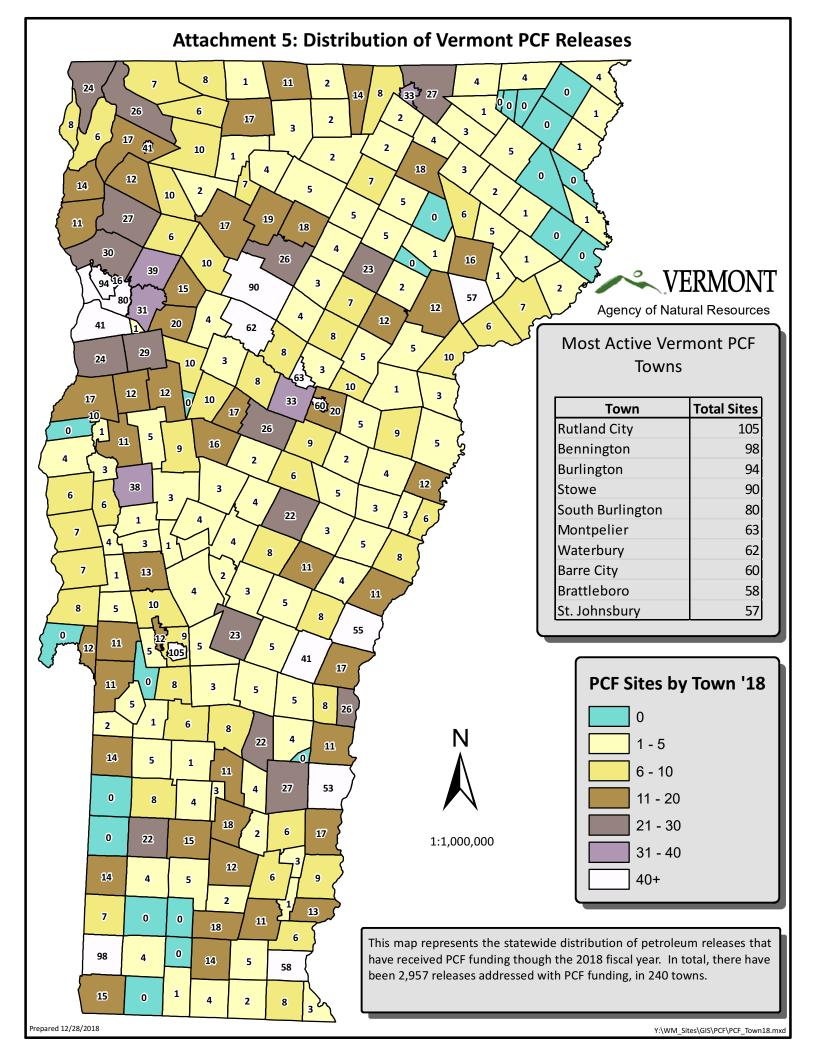
Attachment 3B Expenditures by Site - July 2017 Through June 2018 Heating Oil

Site Location	PCF Site Name	Remediation	AST Assistance	UST Assistance	Total
Salisbury	LaRock Residence	2,195.23			2,195.23
Shelburne	Shelburne Museum	1,950.45			1,950.45
Shelburne	High Acres Farm	5,520.70			5,520.70
South Burlington	Dubois Property	-37,918.56			-37,918.56
South Burlington	Stonehedge Condo Complex	80.00			80.00
Springfield	Peloquin Residence	901.72			901.72
Springfield	Wheelock Residence	10,483.28			10,483.28
St. Albans City	Kapic Residence	4,530.70			4,530.70
St. Johnsbury	Berube Property	1,126.41			1,126.41
St. Johnsbury	Jim Avery Residence	2,640.87			2,640.87
St. Johnsbury	Choate Property	4,766.86			4,766.86
St. Johnsbury	Hale Residence	1,941.25			1,941.25
Stowe	Darkside Snowboards	2,355.72			2,355.72
Stowe	Toll House Conference Center	13,067.88			13,067.88
Sunderland	Nemchek Property	2,010.85			2,010.85
Sutton	King George Ranch	960.42			960.42
Topsham	Brett Property	12,893.53			12,893.53
Tunbridge	Chester Residence	4,642.86			4,642.86
Tunbridge	Decato/Ray Residence	11,974.12			11,974.12
Waitsfield	Viens Residence	4,174.70			4,174.70
Waitsfield	Mehuron's at Village Square	6,970.18			6,970.18
Waltham	Gevry Moble Home Park	2,017.01			2,017.01
Waterbury	Ray's Autobody	345.00			345.00
Weathersfield	Dolobowsky Residence	5,227.93			5,227.93
West Windsor	Koerner Residence	580.85			580.85
Wilmington	Becker Property	355.00			355.00
Wilmington	former Klara Simpla Store	2,712.50			2,712.50
Windsor	65 State St	1,461.62			1,461.62
Windsor	Townsend Residence	738.00			738.00
Winhall	Fuchs Residence	3,133.32			3,133.32
Woodbury	Celley Sugarhouse	4,722.35			4,722.35
Woodstock	Woodstock Elementary School	13,888.48			13,888.48
Statewide	H580GRANTS	155,016.25	60,509.54	10,336.27	225,862.06
Total		663,824.40	60,509.54	10,336.27	734,670.21

Attachment 4									
		cted Receptors from Pet							
Year	Public Water Supply	Private Water Supplies	Surface Water	Indoor Air					
1987	3	2	10	8					
1988			10	2					
1989		9		4					
1990		9	16	4					
1991	6	22	15	3					
1992		14	15	2					
1993		6	7	3					
1994	1	8	8	3					
1995		5	6	1					
1996		11	17	20					
1997		3	7	6					
1998		3	8	4					
1999		6	4	3					
2000		10	6	6					
2001	1	4	2	8					
2002		9	8	10					
2003		2	7	5					
2004		8	13	8					
2005		3	2	12					
2006		11	10	8					
2007		3	2	7					
2008		5	4	9					
2009		3	0	1					
2010	_	3	1	4					
2011	0	4	3	1					
2012		4	1	2					
2013	0	2	9	1					
2014	1	4	2	4					
2015		1	0	5					
2016		5	4	7					
2017		1	3	8					
2018		0	3	24 (22)1					
Total	48	182	211	193					

For each site with an affected receptor the number of actual Vermonters exposed to contamination can vary. The actual users for public water supplies can be as low as 25 people per system to as high as many thousands of users. For sites with affected private water supplies, the number of contaminated wells depends on the specific conditions of the site. On average there are approximately three contaminated wells discovered per site, with an average of 3 users per household. However, one of the 182 sites listed above involved contamination to over 80 wells affecting approximately 240 users, and a site discovered in 2002 involves contamination to over 30 wells, including a public water supply, affecting hundreds of users. Surface water impacts can affect both public health and the environment. High concentrations of petroleum in a stream can cause detrimental affects to biota, and lead to an increased exposure to stream users. Lastly, sites with indoor air impacts can lead to the greatest risk to public health. Petroleum vapors entering a home can be at levels that are explosive. More often petroleum vapors reach levels that pose a serious health risk. Of the 193 sites with indoor air impacts, the number of exposed individuals varied from site to site. An average site involves three homes affected with approximately three persons per home.

¹ Number in parentheses are cases from basement AST releases that were larger than 20 gallons



Attachment 6

Annual Petroleum Cleanup Fund Income							
			(throu	gh June 20			
Year	License Fee	Tank Fee	Interest	Loan	Heating Oil	Cost	General
				payment	Fee	Recovery	Fund
1988		\$441,300	400.004				\$700,000
1989		\$571,800	\$68,864	# 40 500			
1990		\$518,005	\$174,126	\$46,562			
1991		\$539,000	\$204,167	\$168,290			
1992		\$561,700	\$116,667	\$240,924			
1993		\$535,025	\$111,584	\$319,607			
1994		\$475,550	\$130,118	\$245,669		\$323,674	
1995		\$462,242	\$218,385	\$330,432		\$225,696	
1996		\$474,733	\$152,532	\$429,496		\$130,623	
1997		\$433,518	\$193,119	\$390,547		\$66,146	
1998		\$438,095	\$195,893	\$393,595		\$45,920	\$700,000
1999		\$370,543	\$175,642	\$458,178		\$19,555	
2000		\$361,870	\$101,228	\$457,173		\$92,687	
2001	\$3,967,028	\$361,308	\$103,062	\$400,964		\$36,332	
2002	\$4,351,115	\$366,134	\$62,461	\$464,577		\$1,221,789	
2003	\$4,115,480	\$364,060	\$26,111	\$366,651		\$21,650	
2004	\$4,194,500	\$371,130	\$23,111	\$304,680	\$92,930	\$2,750,216	\$530,000
2005	\$4,312,855	\$365,135	\$124,872	\$268,794	\$930,367	\$19,664	
2006	\$4,072,175	\$367,843	\$226,302	\$228,804	\$784,813	\$48,394	
2007	\$4,139,310	\$199,640	\$227,481	\$206,653	\$722,878	\$148,762	
2008	\$3,900,705	\$203,900	\$229,621	\$200,807	\$719,180	\$148,762	
2009	\$3,936,309	\$179,650	\$14,736	\$172,764	\$704,387	\$519,870	
2010	\$3,893,424	\$172,000	\$3,176	\$212,219	\$796,400	\$61,355	\$750,000
2011	\$3,963,019	\$165,400	\$2,189	\$235,600	\$1,629,573	\$19,592	\$300,000
2012	\$3,831,313	\$193,375	\$4,068	\$216,169	\$1,180,852	\$82,656	\$750,000
2013	\$3,852,948	\$178,350	\$2,804	\$198,268	\$1,301,595	\$25,260	
2014	\$3,938,237	\$86,125	\$7,334	\$221,441	\$1,411,280	\$13,467	
2015	\$3,951,463	\$366,950	\$6,507	\$257,474	\$1,359,213	\$22,779	
Adj	ustment made fr	om Calendar t	o Fiscal Year	(data below	for January th	rough June	2016)*
*FY2016	\$1,813,848	\$2,375	\$12,317	\$153,817	\$842,361	\$205,213	
FY2017	\$3,818,310	\$204,850	\$35,852	\$354,381	\$1,361,478	\$22,557	
FY2018	\$3,843,003	\$181,825	\$76,933	\$535,838	\$1,349,650	\$543,006	
Total	\$112,321,011	\$10,513,431	\$3,031,262	\$8,480,374	\$15,186,957	\$6,815,625	\$3,730,000

Attachment 6

Annual Petroleum Cleanup Fund Expenses									
			(through J	lune 2018)					
Year	Motor Fuel	Heating Fuel	3rd Party	UST Loans	UST/AST	MF to HF	Legislative		
	(MF)	(HF)	(MF)	(MF)	Grants	Transfers	Transfers		
1989	\$954,767			\$104,725			(\$700,000)		
1990	\$854,456			\$1,091,742			\$1,000,000		
1991	\$1,667,352		\$91,356	\$568,875			\$1,975,000		
1992	\$2,735,743		\$246,653	\$473,567			\$750,000		
1993	\$3,338,482		\$163,207	\$254,550					
1994	\$4,134,140	\$440,183	\$128,579	\$669,144					
1995	\$3,500,732	\$345,593	\$201,995	\$524,100					
1996	\$3,310,563	\$488,150	\$102,564	\$428,431			\$700,000		
1997	\$3,214,204	\$204,487	\$183,473	\$989,125					
1998	\$3,522,001	\$229,284	\$180,275	\$208,740	\$6,412		(\$700,000)		
1999	\$3,738,822	\$409,768	\$548,796	\$349,800	\$20,600				
2000	\$5,118,522	\$813,761	\$229,195	\$80,000	\$52,000				
2001	\$5,257,006	\$676,352	\$394,092	\$234,245	\$80,665				
2002	\$3,106,777	\$297,238	\$216,969	\$322,418	\$120,211		\$1,776,000		
2003	\$4,207,188	\$467,880	\$313,835	\$114,170	\$79,860				
2004	\$4,252,202	\$904,078	\$184,517	\$132,596	\$116,502		(\$530,000)		
2005	\$2,903,051	\$1,314,386	\$201,811	\$64,591	\$165,201	\$750,000			
2006	\$2,395,493	\$1,226,169	\$263,432	\$40,000	\$133,652	\$750,000			
2007	\$3,133,207	\$1,186,023	\$390,125	\$103,298	\$96,938	\$750,000			
2008	\$4,140,308	\$1,788,703	\$228,681	\$384,680	\$192,131	\$750,000	\$2,807,618		
2009	\$4,576,012	\$1,330,821	\$687,895	\$103,730	\$281,101	\$400,000	(\$750,000)		
2010	\$4,644,337	\$1,271,377	\$258,278	\$401,494	\$181,284		(\$300,000)		
2011	\$3,029,500	\$1,257,481	\$263,049	\$161,312	\$332,908				
2012	\$2,425,452	\$1,345,474	\$364,641	\$30,850	\$297,945		(\$750,000)		
2013	\$3,838,131	\$982,446	\$319,623	\$10,900	\$389,704				
2014	\$3,203,625	\$1,028,485	\$312,522	\$481,371	\$334,880				
2015	\$4,117,293	\$1,414,817	\$178,063	\$831,025	\$315,597				
Adju	stment made	from Calendar	to Fiscal Yea	r (data below	for January t	hrough June	2016)*		
*FY2016	\$1,555,503	\$674,883	\$82,669	\$150,000	\$156,665				
FY2017	\$3,338,555	\$910,049	\$376,849	\$901,853	\$479,808	\$120,000			
FY2018	\$2,674,151	\$613,914	\$284,662	\$667,879	\$274,474				
Total	\$98,887,575	\$21,621,802	\$7,397,806	\$10,879,211	\$4,108,538	\$3,520,000	\$5,278,618		