

Number of State Designations: 232



Village Centers: 194



Downtowns: 23



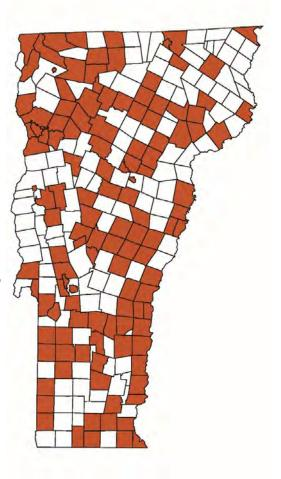
New Town Centers: 2



Neighborhood Development Areas: 7



Growth Centers: 6



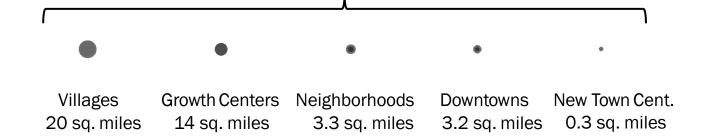
23 Designated Downtowns



Relative Size of Land Areas

Vermont 9623 sq. miles

Area of Designated Centers is 1/400 total area of Vermont

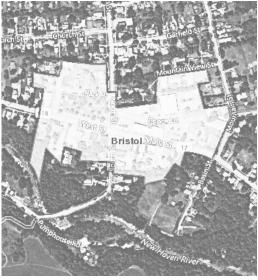


Size of Downtowns

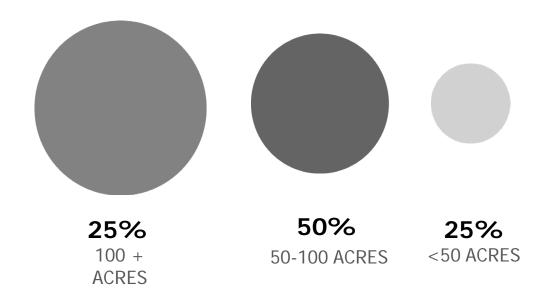
Burlington



Bristol

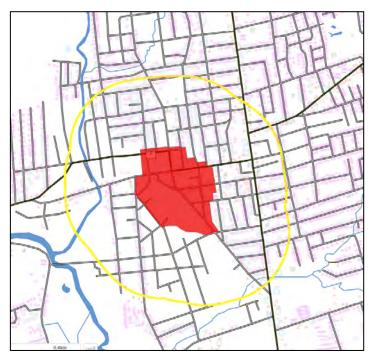


About half of Vermont's downtowns are between 50 and 100 acres.



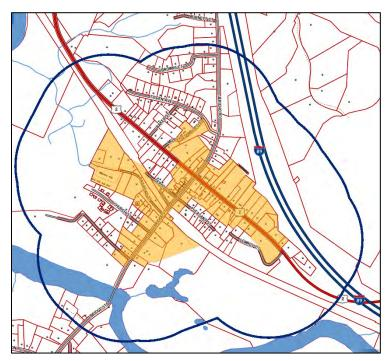


Neighborhood Development Areas



Downtowns - 1/2 mile

15 min walk



Village Center - 1/4 mile

5-10 min walk



Neighborhood Development Areas





Neighborhood Development Areas

1		Barre	*
	•	Danc	

2. Berlin

3. Bristol

4. Cabot

5. Castleton

6. E. Montpelier

7. Fair Haven

8. Fairlee

9. Hinesburg*

10. Hyde Park

11. Jericho*

12. Johnson

13. Lyndon

14. Middlebury*

15. Middlesex

16. Montpelier*

17. Putney

18. Richmond

19. Rutland

20. Shoreham

21. South Hero*

22. Swanton

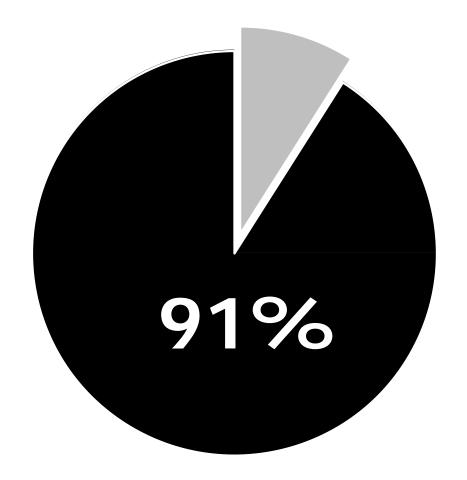
23. Vergennes*

24. Waterbury

25. Stowe

26. Randolph*

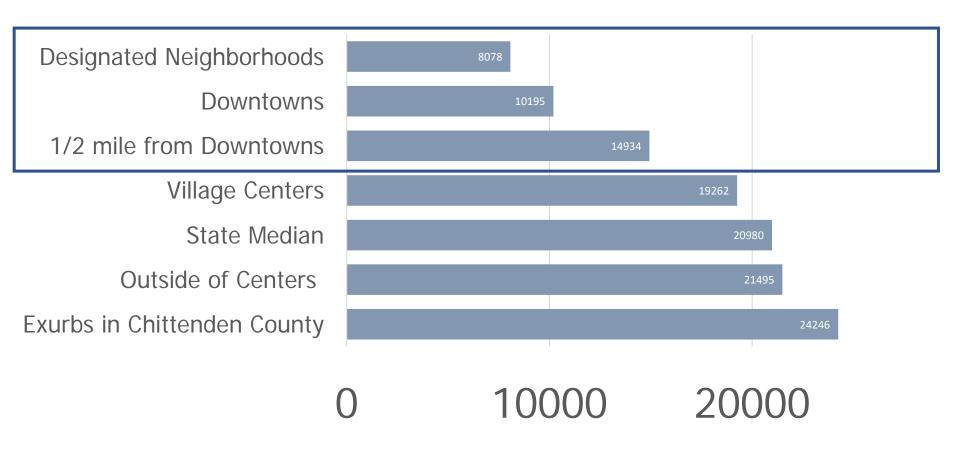
I would walk to work, school, shopping or other activities if they were close enough...



Most Needed Housing Types



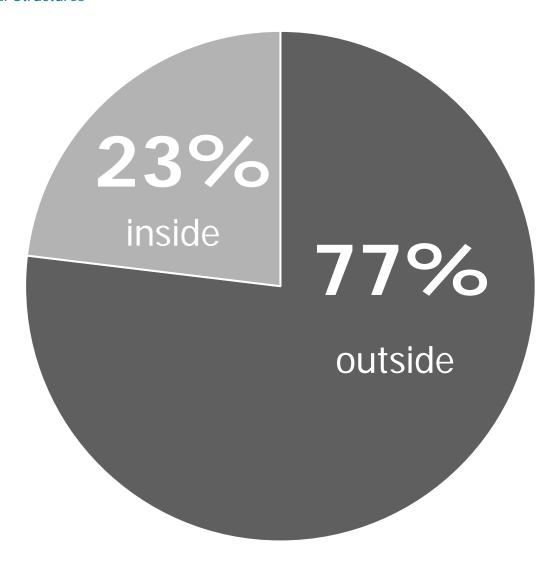
Median Household Annual Vehicle Miles Traveled by Area

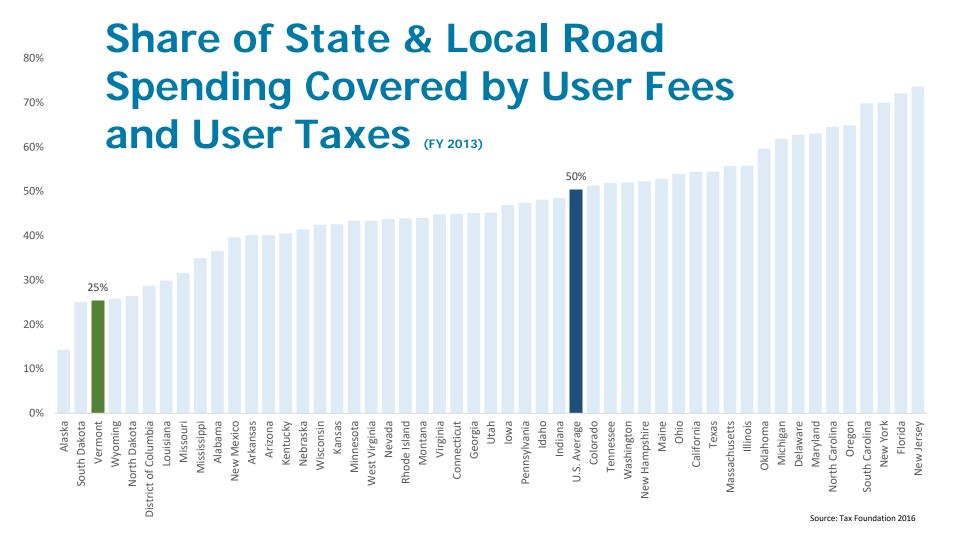


Source: AHTS 2009

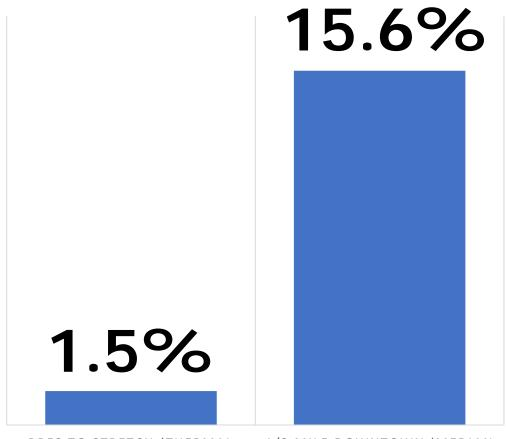
Residential Growth 2004-2014

Residential Structures





% Reduction in Total Energy Cost for Vermont Households

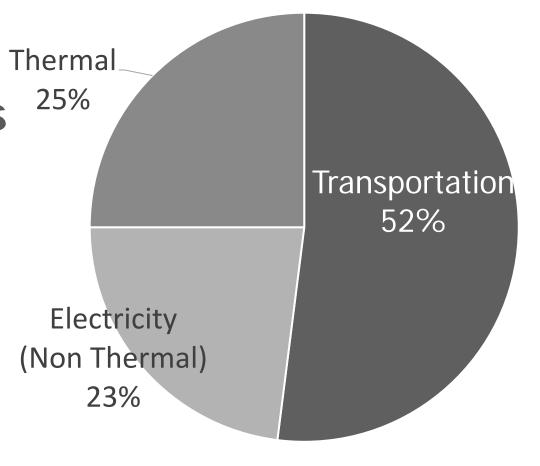


RBES TO STRETCH (THERMAL EFFICIENCY)

1/2 MILE DOWNTOWN (MEDIAN LOCATION EFFICIENCY FROM REDUCED VEHICLE MILES TRAVELED)

Components of Total Energy Cost for Vermont Households

VEIC 2016



Location Affordability

