

### Data Needs Related to Impervious Surface / Parcel Fees

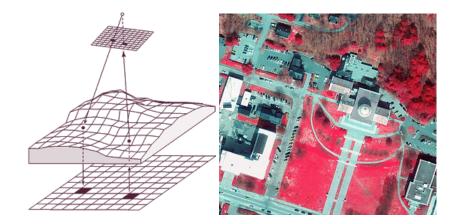
HOUSE COMMITTEE ON WAYS AND MEANS

FEBRUARY 7, 2018


JOHN E. ADAMS







**ORTHOIMAGERY** 





**IMPERVIOUS SURFACE** 

(Early 2019)

STATEWIDE PARCEL DATA (January 2020)



Data needs for an impervious surface stormwater fee

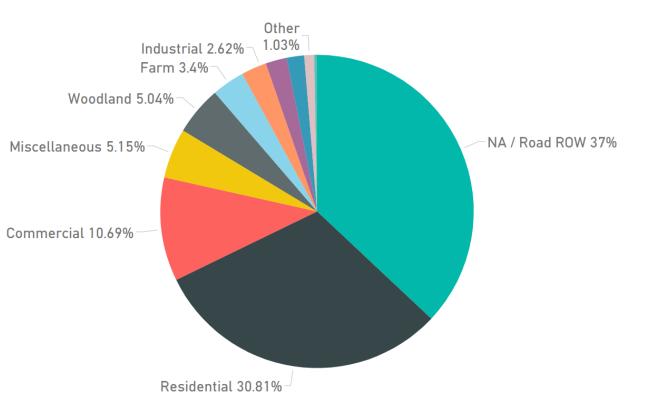


Bonisteel et al. 2009

# **Impervious Surface**

STATUS: 1st Draft Complete

- Estimated 142,236.45 acres
- 14% from buildings, 1% railroad, and 85% from roads and other paved surfaces.
- Initial review completed and UVM Spatial Analysis Lab reprocessing based on feedback.
- Next version expected by 3/1/19



Source of Impervious Surface as Categorized by Grand List for 107 Municipalities




# **Impervious Surface**

#### STATUS: 1<sup>st</sup> Draft Complete

#### **Ongoing Maintenance:**

- Frequency and extent of necessary updates to the data needed to successfully administer an impervious surface fee is currently unknown.
- Significant percentage of development in Vermont is not subject to any State permit/review, updates would likely need to come from orthophotography.
- Costs associated with updating the dataset may vary widely and are dependent on a several variables related to program specifics and advancements in technology.



30M Resolution Land Cover





# **Impervious Surface**

STATUS: 1<sup>st</sup> Draft Complete

#### **Considerations:**

- The definition of what qualifies as impervious surface could have significant impact on data needs. If the definition differs from mapped land cover classifications, it may be challenging if not impossible in any economical way to update the data.
- A process for updating and/or appealing any measurements must be clearly defined.



Statehouse



National Life Campus

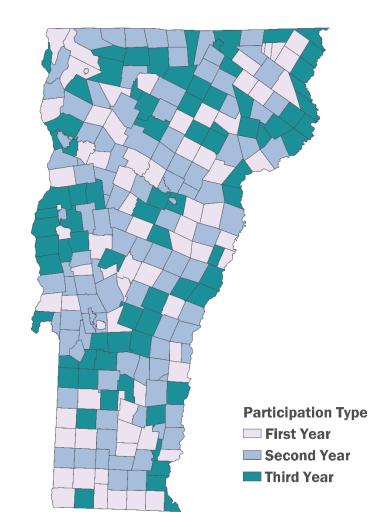


## **Statewide Parcel Data**

#### STATEWIDE COVERAGE GOAL: End of 2019

**Ongoing Maintenance:** 

- Annual updates necessary.
- Many municipalities currently do not update their parcel data on a regular basis.
- Information required to update data is typically only available in a paper format in the municipal land records.
- VCGI is working with State Parcel Advisory board to develop maintenance program to keep up to date.



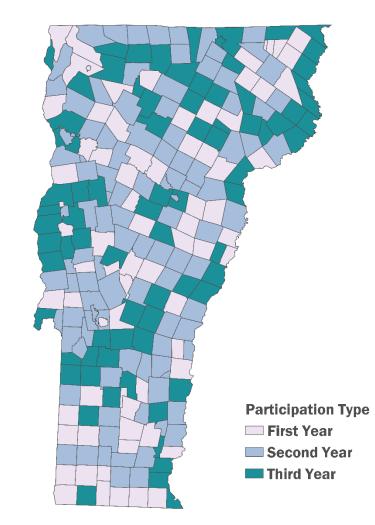


## **Statewide Parcel Data**

### STATEWIDE COVERAGE GOAL: End of 2019

#### **Considerations:**

- Parcel data will vary in quality and the boundaries represented are approximate.
- Differences in how municipalities maintain their grand lists may create challenges in consistently assigning an impervious surface value to certain kinds of properties, such as 'unlanded parcels' and common lands.
- The definition of a parcel, "all contiguous land in the same ownership, together with all improvements thereon," is problematic when certain span numbers become 'inactive' and not reflected on the grand list.





### **QUESTIONS?**

### john.e.adams@vermont.gov

