

Mapping, Town Highway Maps, and Route Logs Vermont Agency of Transportation Mapping Section February 2018

Annual Mileage Certificates

District 3

CERTIFICATE OF HIGHWAY MILEAGE YEAR ENDING FEBRUARY 10, 2015

Fill out form, make and file copy with the Town Clerk, and mail ORIGINAL, before February 20, 2015 to: //ermont Agency of Transportation, Division of Policy, Planning and Intermodal Development, One National Life Drive, Monopelier, VT 05633.

We, the members of the legislative body of CLARENDON in RUTLAND County on an oath state that the mileage of highways, according to Vermont Statutes Annotated, Title 19, Section 305, added 1985; is as follows:

	Town Highways	Previous Mileage	Added Mileage	Subtracted Mileage	1 1 Total	Scenic Highways
	Class 1	0.000	1		1	0.000
	Class 2	23.370	0.84	1 1.02	1 23.19	0.000
	Class 3	25.06	.82	1	25.88	0.000
	State Highway	14.441	1.028	0.839	14.630	0.000
	Total	62.871	1		63.700	0.000
	* Class I Lane	0.000	1	1	1	1
	* Class 4	2.73	1	. 82	1.91	0.000
	Legal Trail	0.00	1		1	
	* Unidentified Corridor	0.00	1	1	1	i

PART II - INFORMATION AND DESCRIPTION OF CHANGES SHOWN ABOVE. Adjustments by

1. NEW HIGHWAYS: Please attach Selectmen's "Certificate of Completion and Opening". 5, Mou lion 3/23/2015

2. DISCONTINUED: Please attach SIGNED copy of proceedings (minutes of meeting).

182 mail	EDIREMEASURED: Please attach SIGNED copy of proceedings (minutes of meeting). 2-4 Her Resettentian Rand E T. 14. 149] Acchaetaful from Closer 4 3- The Constitution Rand is record to Coss 3 Rando How Her, Red and An scientians, we the Rulland Tocox by the interestion of Walson Net. Red and An MWAYS: Please attach a copy of order designating/discontinuing Scenic Highways, Quarterlove Red HWAYS: Please attach a copy of order designating/discontinuing Scenic Highways, Quarterlove Red
IF THERE ARE NO	CHANGES IN MILEAGE: Check box and sign below. []
Selectmen/ Alder T/C/V Clerk Signat	TURES - PLEASE SIGN. nen/Trustees Signatures: Licet & A.
AGENCY OF TRA	INSPORTATION APPROVAL: Signed copy will be returned to T/C/V Clerk.
APPROVED;	DATE: DATE:

Annual processing of the Mileage Certificates for 270 municipalities, including towns, cities, gores, grant, and incorporated villages.

Changes include additions, alterations, reclassifications and discontinuances of highways and trails.

An annual mileage summary is produced and feeds the Certified Public Highway Mileage Report.

http://vtrans.vermont.gov/planning/maps/publications

Certified Public Highway Mileage

Annually, Mapping compiles the Certified Public Highway Mileage and submits the report to the Federal Highway Administration (FHWA) on or before June 1st.

This mileage table is a key input to the mileage used by the Highway Performance Monitoring System (HPMS) used by the VTrans Asset Management & Performance Bureau.

VERMONT AGENCY OF TRANSPORTATION DIVISION OF POLICY, PLANNING AND INTERMODAL DEVELOPMENT

STATE OF VERMONT - HIGHWAY MILEAGE - FOR YEAR OF 2016

Summarized by TOWN and COUNTY Figures reported as of February 10, 2016

County	Class 1 Lane Highway	Class 1	Class 2	Class 3	Class 4	Legal Trail	Unidentified Corridor	State Highway	Total Class 1,2,3 and St Hwy	Scenic Highway
ADDISON	0.510	7.964	243.840	582.73	\$9.94	19.10	0.00	188.830	1,023.364	14.418
BENNINGTON	0.597	12.921	149.400	454.15	65.38	37.67	0.00	169.475	785.946	0.000
CALEDONIA	0.046	8.269	195.005	701.13	151.57	36.06	0.00	214.830	1,119.234	0.000
CHITTENDEN	12.568	16.409	287.510	715.10	36.58	10.60	0.00	174.514	1,193.533	3.050
ESSEX	0.102	1.709	60.455	172.70	71.45	20.70	0.00	121.302	356.166	0.000
FRANKLIN	0.249	12.197	221.050	583.41	\$3.94	12.48	0.00	211.385	1,028.042	0.000
GRAND ISLE	0.000	0.000	44.960	83.22	3.17	0.32	0.00	45.100	173.280	0.000
LAMOILLE	0.405	4.371	95.150	380.05	\$8.00	18.97	0.00	121.639	601.210	22.025

MILEAGE PROOF

PUBLIC ROAD MILEAGE: Vermont, Calendar 2015 AS OF FEBRUARY 10, 2016

State Certified Mileage			FEDERAL-AID	Functional Class		Proposed
CLASS 1 TOWN HWY.	139	1_/	SYSTEM	FC Code	Miles	Miles
CLASS 2 TOWN HWY.	2,785					1
CLASS 3 TOWN HWY.	8,539		Interstate	1	320	
STATE HWY.	2,709					
			PA-Other Freeways/Express.	2	18	
SUB-TOTAL	14,172					
			PA-Other	3	425	13
Army	12					
Nat'l Forest Service	78		Minor Arterial	4	879	
Fish & Wildlife Service	41					
Navy	0.04		Major Collectors	5	2,227	
Army Corps of Engineers	32					
Other US Government Highway**	0.21		Minor Collectors	6	16	
SUB-TOTAL	164					
			TOTAL F.A. SYSTEM		3,885	13
TOTAL	14,336					
LESS RAMPS	76					
LESS OTHER FACILTIES*	9		LESS F.A. SYSTEM	3,885		
TOTAL PUBLIC ROAD MILES	14,252		TOTAL OFF SYSTEM	10,367		

1 _/ Does not include 23.969 class 1 town highway lane mileage.


"Added "LESS OTHER FACILITIES" because Approach, Spurs, Jughandles included in mileage totals and these need to be backed out and non-inventory direction

** 0.211 miles of Border Patrol/Customs in Richford not accounted for in VTrans mileage and not appearing in FEDMILE report.

26-May-16

Town Highway Maps

The Mapping Section produces 319 individual Town Highway Maps of each municipality in Vermont.




ile <u>E</u> dit <u>V</u> iew History <u>B</u> ookmarks <u>T</u> ools <u>H</u> elp			-								
Town Highway Maps Age 🗙 🕂											
O vtrans.vermont.gov/planning/maps/town-maps	🖾 🥝 Search	☆ 🖻 🖡 🎓 🛡 😑									
💁 Most Visited 🛞 Getting Started											
VERMONT OFFICIAL STATE WEBSITE		VERMONT 1	•								
		SEARCH									
STATE OF VERMONT		CONTACT									
Agency of Transportation	on	Contact									
		E									
Home	TOWN HIGHWAY MAPS										
A-Z Browse	View the current Town Highway Maps										
About	Maps include:										
Maintenana C. Onantina	Total of 319 maps: Towns - 242 Villages - 37 Cities - 9 Gores - 4 Urban Compacts * - 24 * Urban compacts are not political jurisdictions. They show densely developed parts of certain towns.										
Maintenance & Operations											
Policy, Planning & Research											
	Map Year:										
Maps	In 2015, a full set of town highway maps were produced which replaced the previous editions of the										
Town Highway Maps	maps. In 2016, 92 new maps were generated to reflect the changes reported to us during the 2016 mileage										
Publications	certificate process. The maps from 2015 are still valid for the towns that did not report changes in 2016. The link above leads to the latest town highway map for a municipality and notes the year of the map in										
Mapping Section Maps											
Map Archive	its filename. To view maps: The maps are in PDF format and require the <u>Acrobat Reader</u> to view them. More information about features and production of these maps:										
Mileage Certificates											
Route Logs											
General Statistics											
Highway History											
Resources	Features and data shown on the maps										
Ancient Roads	Highway information:										
25 101	Click here to view more on Microsoft Exchange										
- Share T.	9 10 70 (V = 0.000 / 0.0		22								
	i de i	No. 1 Ale Total	10.00								
	the state of the s		1								
	E.	1 the the									
at a different state of the second state of th											

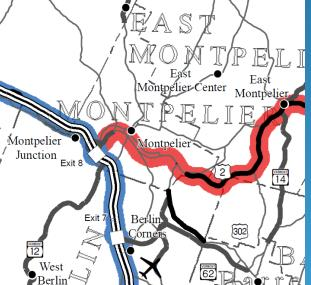
http://vtransmaps.vermont.gov/mapsftp/current.asp

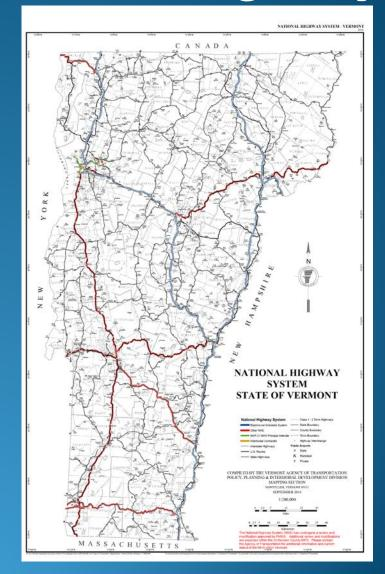
National Highway System and Functional Classification of Highways

In 2016, the Mapping Section took over the responsibility of mapping the National Highway System (NHS) and the Functional Classification of the highways. This includes coordination with Regional Planning Commissions and EHWA

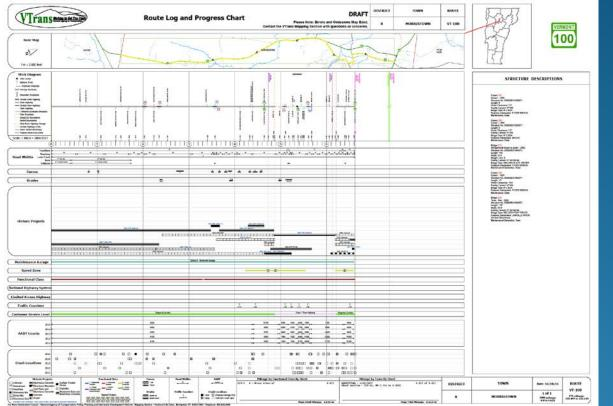
and FHWA.



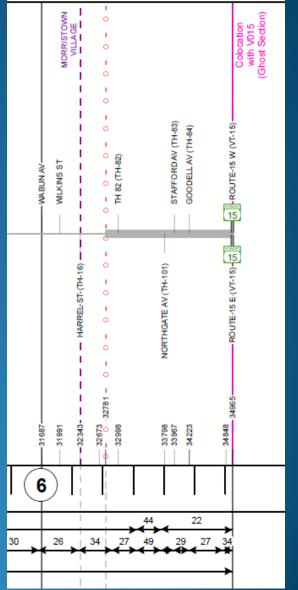




Route Logs – Straight Line Diagrams

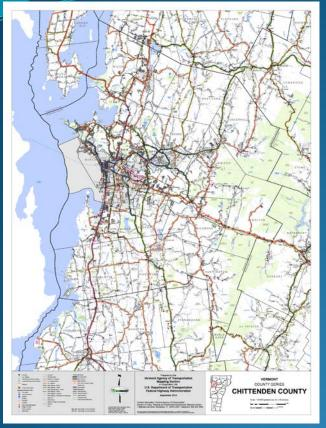


The Section produces approximately 1600 Route Logs, which are straight line diagrams of the federal aid highway system, providing detail on geometrics, projects, AADT, crashes and other pertinent information.




http://vtrans.vermont.gov/planning/maps/route-logs

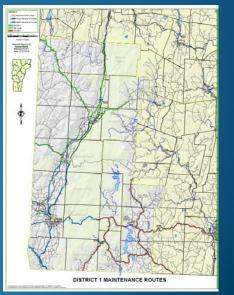
Standard Map Production





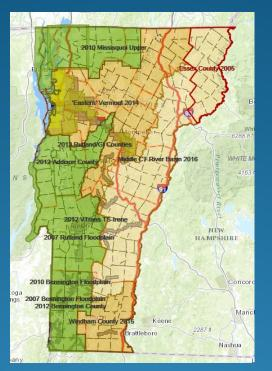
Mapping produces a series of standard maps that are available on-line, including the Town & County Map Series, Federal Urban Area Maps, State Highway Map, District Map, and more.







Additional Mapping Related Projects

Mapping has worked on the statewide acquisition of lidar data, which is high resolution terrain data, with the Vermont Center for Geographic Information (VCGI), US Geologic Survey, and a group of stakeholders. Currently all of Vermont has been acquired, and delivered. The Missisquoi Basin, Addison County, and **Bennington County have** been acquired at the 0.7 meter resolution.









Questions???

Johnathan Croft Johnathan.Croft@vermont.gov (802) 828-2600

Sara Moulton Sara.Moulton@vermont.gov (802) 828-2109

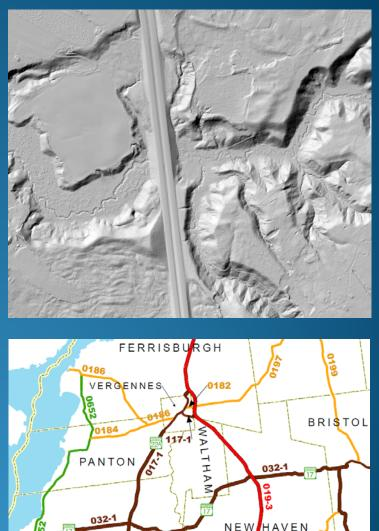
Michael Trunzo <u>Michael.Trunzo@vermont.gov</u> (802) 828-3974

Kerry Alley Kerry.Alley@vermont.gov (802) 828-3666

Kevan Grimaldi <u>Kevan.Grimaldi@vermont.gov</u> (802) 828-5363

VT Agency of Transportation Policy, Planning & Intermodal Development Division -Mapping Section





More details available on-line at the Mapping Section's web pages at http://ytrans.vermont.gov/planning/maps