Land Use Planning in Vermont

An Overview

Commission on Act 250 October 25, 2017

Presented in Collaboration with:

VT Association of Planning & Development Agencies

VT Dept. of Housing & Community Development

VT League of Cities & Towns

VT Natural Resources Council

VT Planners Association



Three Part Presentation:

- Historical Perspective
- Planning Today
- Planning and Act 250



UVM Landscape Change Program

Part I

HISTORICAL PERSPECTIVE

The Setting: Climate and Geology



Credit: Walking Distance: Extraordinary Hikes for Ordinary People.

Robert and Martha Manning (http://extraordinaryhikes.com/)

The Law

- Common Law, Public Trust—access to resources
- Federal, State Constitutions—protected rights
 - Freedoms of speech, religion, public gathering
 - Property rights (takings)
 - Equal treatment, due process
- Federal, State Statutes
 - Protected classes, uses, restrictions
- Delegated Authority (Dillon State)
 - Municipal charters
- ➤ Police power = ability to plan, regulate
- > Public interest, good (plan) = basis for regulation



The Layout

Bolton, Vermont

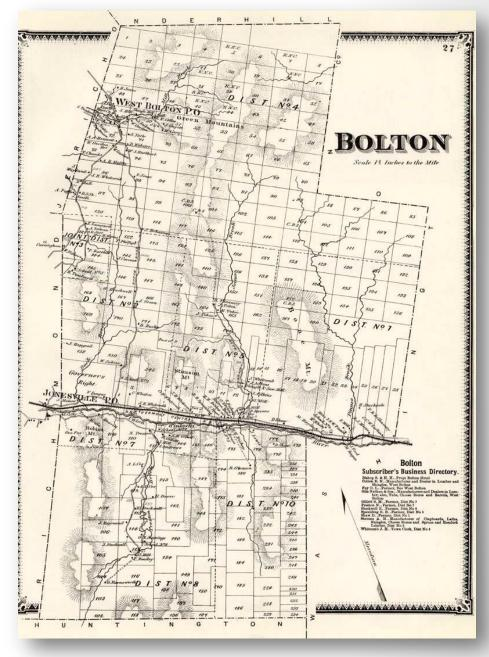
Chartered: 1763

- 6 miles square
- 72 equal shares
- Glebe, school, governor lots
- 1-Acre "town lots" in center
- Allowance for highways
- Cultivate 5 acres w/in 5 years
- Annual meeting— 2nd Tuesday in March

Population 1860: 645

Population 1960: 237

F. W. Beers Map, 1869



The Land: 19th Century Landscape



Photographer: Homer Locke, Jonesville, Vermont, c. 1910

Source: Town of Bolton

1850: Pop. 314,120

1930: Pop. 359,611



Fig. 3. This may draw the approximate distribution of the \$10,100 quarks also lies. Veryont in \$100, Comparison with Fig. 3 draw the thinking of precipion in total stress and the recommendate in this stress and larger Phages.



Fig. 3. This may show the approximate distribution of the 100,411 geople who fived in Varymore in 1930. Through road population has decreased associately some 1010, the population of the state as a whole has consessed some than 10 popular.

Village Improvement

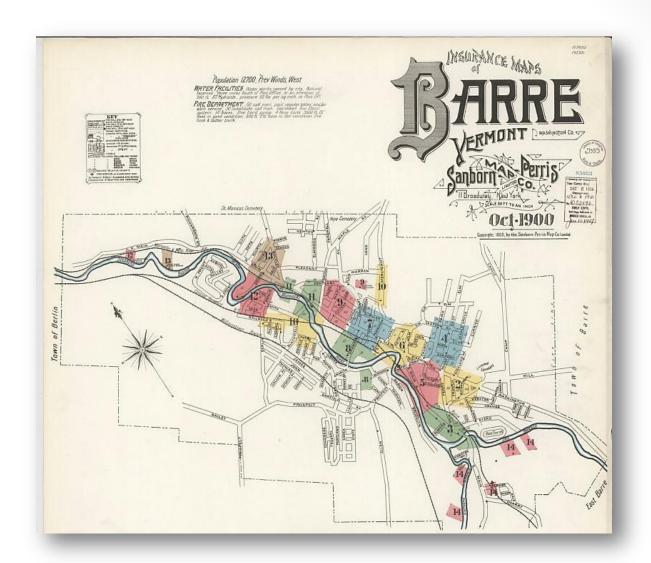
- Village Incorporations –
 water, sewer, lighting
- Village Improvement Societies beautification, restoration



- Call for more "orderly development"

 Town Planning: A Program for Civic Preparedness for Vermont
 Communities—K.R.B. Flint (1919)
- Vermont Planning Act (1921)

 To prepare or acquire a plan for the future development of the city, town or incorporated village which shall be based primarily upon convenience, utility and public welfare.




Sanborn Fire Insurance Map

Source: Library of Congress

VT Country Life Commission (1928)

The immediate purpose of the Commission is that of scientific planning for action leading towards higher goals...

> State Planning Board (1935-45)



Land Conservation

- Camels Hump State Park (1911)
- Long Trail (1912)
- Mount Mansfield State Forest (1914)
- Town Forest Act (1915)
- Green Mountain National Forest (1932)

Green Mountain Parkway (1933-36)



Credit: VT Historical Society

Mid-Century Modern...



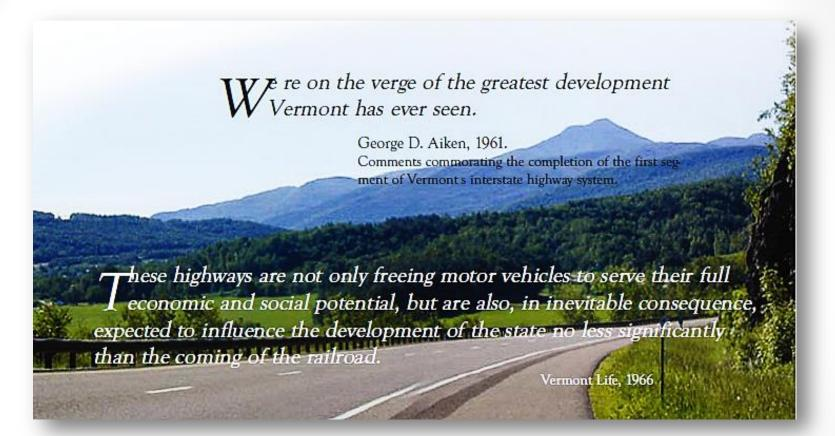






Photos: UVM Landscape Change Program, Vermont Historical Society

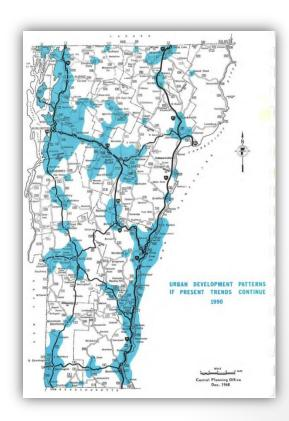
Jon Allen



Source: *Vermont Interstate Interchange Planning and Development Guidelines,* VT DHCA (2004)

Golden Era

- HUD 701 Grant Program—Federal \$ for county, city planning
- Central Planning Office (1965)
 - Coordinate state, regional, local growth management
 - Technical assistance, reports, legislation
- Vision and Choice (1968)
 - State planning goals
 - Development patterns, guidelines
- Gibb Commission Report (1970)
 - State Development Plan
 - Statewide development, environmental regulations
- State Planning Office (1970)
 - Act 250 plans



Planning & Development Act (1968)

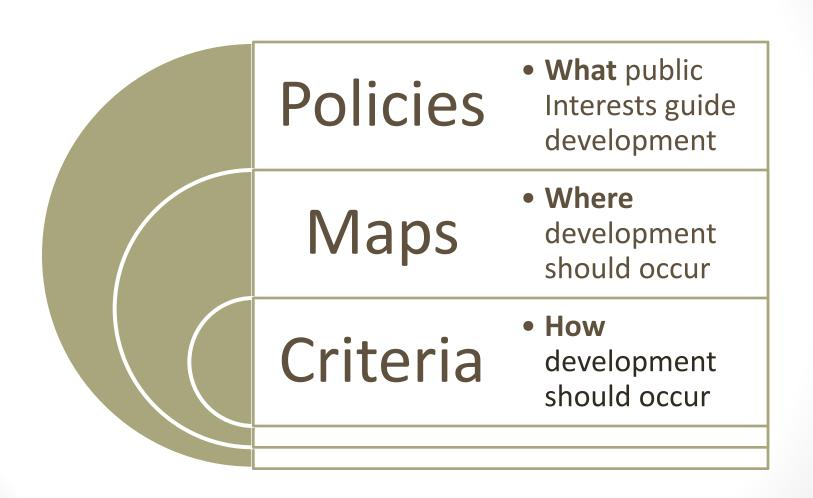
24 V.S.A. Chapter 117 or "Chapter 117"

- Purpose "appropriate development" of all lands
- Regional planning commissions
- Regional plans required
- Municipal planning commissions optional
- Municipal plans optional, required for bylaws
- Municipal bylaws zoning, subdivision, etc.
- Bylaw administration and enforcement
- Appeals to Superior Court
- Viewed as broadly enabling, with limitations

Act 250: State Land Use Act (1970)

- Interim Land Capability Plan classify land based on physical suitability for development (1971)
- Capability and Development Plan also consider economic, social factors—planning policies (1973)
- State Land Use Plan, Map designating lands best suited for agriculture, forestry, recreation, urban development (drafted, not adopted—repealed 1984)
- 10 criteria including project conformance with local, regional and state plans (criteria 9, 10)

State Land Use Act (Act 250)



Capability & Development Plan (1973)

Statement of Legislative Intent and Findings (1973, No. 85 § 7):

In order to provide **general and uniform policies on land use and development** to municipal, regional and state governmental agencies... and to provide the basis for the Vermont land use plan ... the general assembly hereby finds and declares as follows...

19 policy statements:

- Planning for Land Use and Economic Development (8)
- Resource Use and Conservation (6)
- Government Facilities and Public Utilities (5)
- Legislative findings shall not be used in consideration of applications (under criterion 9)

"No" to State Land Use Plan




Abandoned 1976, Repealed 1984

Guidelines for Growth (1988)

A Process to Guide Vermont into the Future...

Key Finding:

A coordinated, comprehensive planning process and policy framework must be established to guide decisions by local governments, regional planning commissions and state agencies.



Growth Management Act (Act 200)

Framework for coordinated planning:

- State planning goals (32)
- State agency "Act 200" plans (17)
- Regional review/approval of municipal plans (local option)
- Regional confirmation of municipal planning
- Council of Regional Commissions—state, regional plans
- Municipal and Regional Planning Fund
- State, regional, approved municipal plans must be "consistent" with state planning goals, and "compatible" with other plans.

State Planning Goals (24 V.S.A. § 4302)

- 32 Goals, Policy Statements ("reduced" to 12, 2 added)
- (1) To plan development so as to maintain the **historic** settlement pattern of compact village and urban centers separated by rural countryside.

...

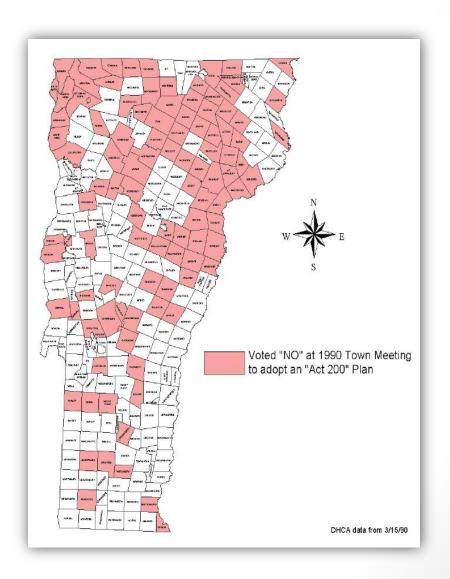
- (6) To maintain and improve the quality of air, water, wildlife, forests, and other land resources.
 - (A) Vermont's air, water, wildlife, mineral and land resources should be planned for use and development <u>according to the</u> <u>principles set forth in 10 V.S.A. § 6086(a).</u>

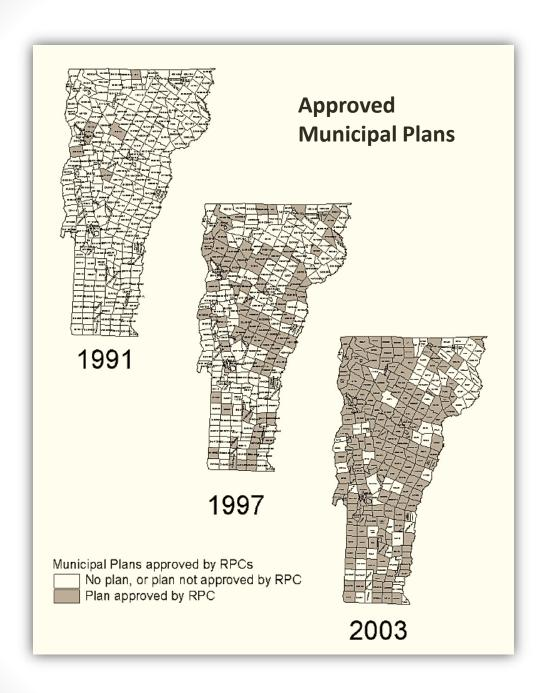
Required Plan Elements

- Policies for growth, development, environmental protection
- Land Use Plan, Map (Designations 2013; Forests, Wildlife 2015)
- Transportation Plan, Map
- Utility and Facility Plan, Map
- Educational Facilities Plan, Map (municipal plans)
- Policies to preserve historic, natural, scenic resources
- Energy Plan (optional "Enhanced" Energy Plan, Map 2016)
- Housing Plan
- Economic Development Plan (2011)
- Flood Resilience Plan (2013)
- Regional Coordination, Relationships
- Implementation Program

"No" to Act 200 Plans...

Towns voting "no" to Act 200 planning in 1990...






Status Report: Land Use Planning in Vermont 15 Years after Act 200, VT DHCA (2004)

Endangered Vermont (1993)

Threats:

- Commercial strip development
- Leapfrog housing development
- Big box development






Smart Growth Vermont

Revitalization of our communities and downtowns and dealing effectively with sprawl are among the most urgent and difficult issues facing Vermonters.

-- Gov. Howard Dean, MD





Downtowns, Village Centers

Core Designations




Village Centers (2003)



Downtowns (1998)



New Town Centers (2003)



Add-On Designations (must have a core designation to qualify):



Neighborhood Development Areas (2013)




Growth Centers (2006)

Source: VT DHCD

Working Landscape

There is a tremendous opportunity for Vermont to build a farm and forest Renaissance as a foundation for the future of the land, culture, and economy of the state...

VT Working Landscape Partnership (2011)



Permit Reform (2003)

Chapter 117 Update: Plan Implementation

- Regulatory tools
- Nonregulatory tools

Codify "Consistency Doctrine" in statute:

All regulatory and nonregulatory tools adopted to implement a plan "shall be in conformance with the plan..." [§ 4401]

> As "conformance with the plan" is defined in statute...



Chittenden County RPC

Part II

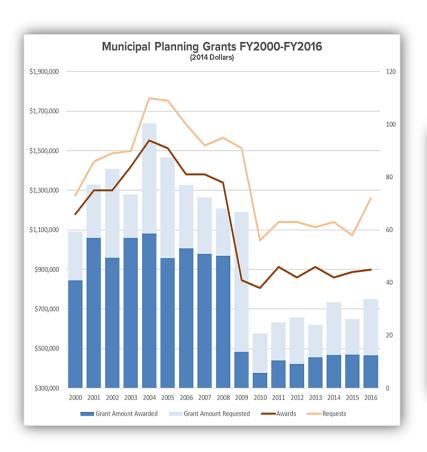
PLANNING TODAY

VT Planning Community

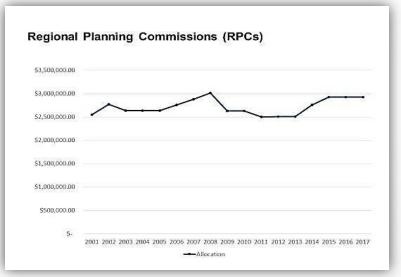
Groups	Members
Volunteers (Local Commissions, Boards)	2,300
Vermont Planners Association	190
American Planning Association	87
Northern New England Chapter (VT, NH, ME)	98
American Institute of Certified Planners (AICP-VT)	67

- VT Dept. of Housing and Community Development
- VT Association of Planning and Development Agencies Regional Planning Commissions
- VT League of Cities and Towns
- VT Natural Resources Council –Sustainable Communities
- University of Vermont, Center for Rural Studies
- Education and Training Collaborative (ad hoc)- VT Planning Information Center

Municipal & Regional Planning Fund



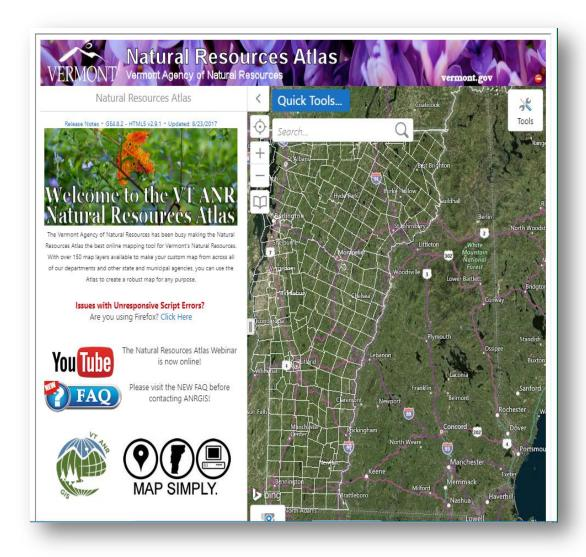
Notwithstanding...



Planning Info, Data Sources

- State Data Center, Data Collaborative UVM Center for Rural Studies
- Vermont Center for Geographic Information—ACCD
- Planning manual, guides, program information—DHCD
- Population data, vital statistics—VDH
- School Data Education
- Housing Data—VHFA
- Tax, income data—Tax Department
- Natural Resource Atlas, Biofinder, databases, guides—ANR
- Transportation system information, maps, data—VTrans
- Economic data, profiles—VDL, Ag Agency, VT Food Atlas
- VT Planning Information Center (website)
- Vermont Insights—Building Bright Futures
- Community Energy Dashboard—Energy Action Network, VSJF
- ➤ No central warehouse; no consistent/adopted population, housing, employment projections for use in local, regional state planning

VT Geographic Information System



State Planning

- State Planning Office—still on the books, does not exist (3 V.S.A. § 2104)
- State Agency Planning (3 V.S.A. Ch. 67) plans must be consistent with state planning goals, compatible with regional, approved municipal plans (still on the books, no longer in effect?)
- ➤ Agency, Department Plans as required under federal programs, state statutes, or by current administration

State Plans

- HUD Consolidated Plan | Housing Needs Assessment
- Historic Preservation Plan
- Comprehensive Economic Development Strategy
- Farm to Plate Strategic Plan
- Long Range Transportation Plan | Sector Plans
- Comprehensive Energy Plan
- Electric Plan
- Telecommunications Plan
- Healthy Vermonters 2020 | State Health Improvement Plan
- State Hazard Mitigation Plan
- Statewide Comprehensive Outdoor Recreation Plan (SCORP)
- Air Quality Implementation Plans
- Lake Champlain TMDL Implementation Plan
- Tactical Basin Plans
- Wildlife Action Plan
- Forest Action Plan


SCORP: I-89 = Scenic Corridor




ptvermont.org

Basis for initial Act 250 denial of a proposed motel at Exit 4, under Criterion 8 (late 1970s)

State Policies, Programs

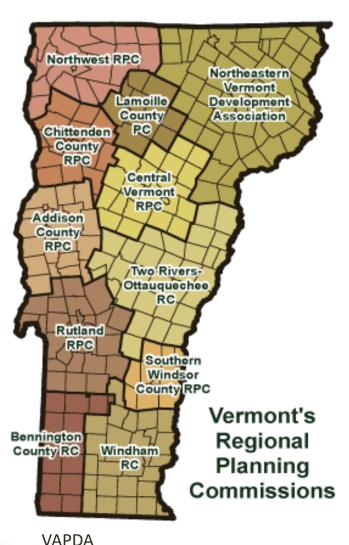


VT DHCA (2004)



VT Smart Growth Collaborative (2007)

Regional Planning



- 11 Commissions
- Governed by member municipalities
- No taxing, regulatory authority
- MRPF, Contracts, Grants, Local \$
- 8-Year regional plans
- Plan implementation:
 - Municipal technical assistance
 - Regional programs, projects
 - Collaborations
 - ➤ Participation in Act 250, 248

Regional Programs

- Municipal Planning, Plan Implementation
- Regional Planning
- Brownfields
- Economic and Community Development
- Transportation Planning
- Emergency Preparedness and Disaster Recovery
- Geographic Information Services
- Energy Planning, Conservation and Development
- Watershed Planning and Project Development
- Special Projects

VAPDA Annual Reports

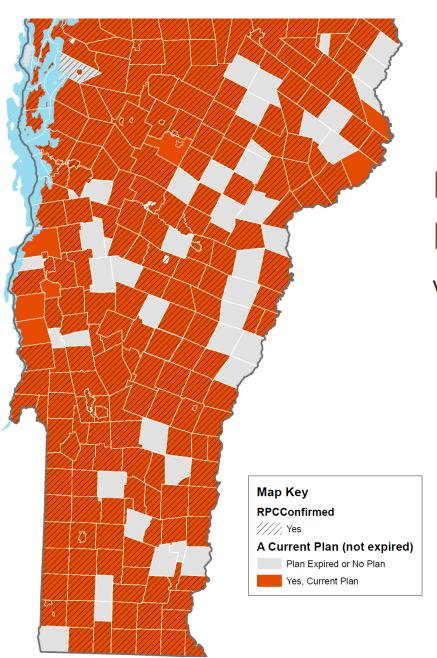
Municipal Planning

Optional – communities are not required to plan

- Planning commission—appointed or elected volunteers
- Commission prepares plans, bylaws, improvement programs
- Plan—updated/readopted every 8 years

Must have a plan in effect to:

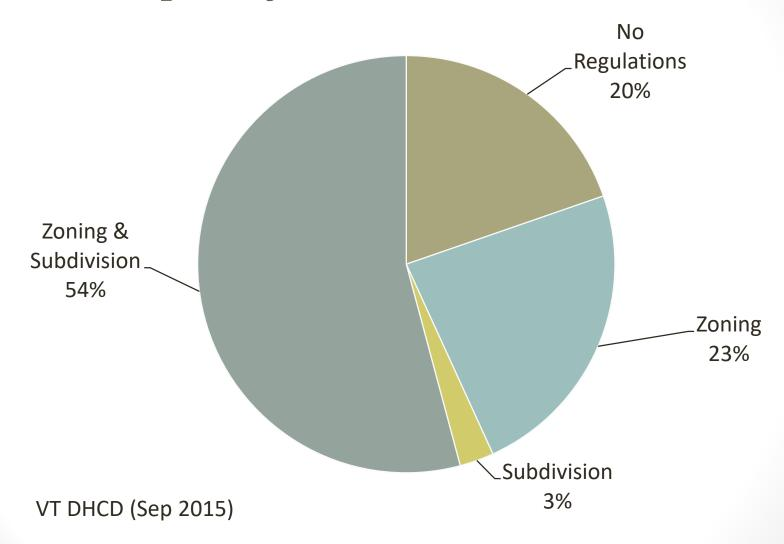
- Adopt/update zoning, subdivision regulations
- Apply for state designations, planning grants
- Be considered in Act 250 (Criterion 10), Section 248
- Conduct "Local Act 250" reviews
- Local planning capacity, staff, resources vary greatly



Municipal Plans

VT DHCD (Oct 2017)

Municipal Bylaws



State Designations: 159



Village Centers: 123



Downtowns: 23



New Town Centers: 2

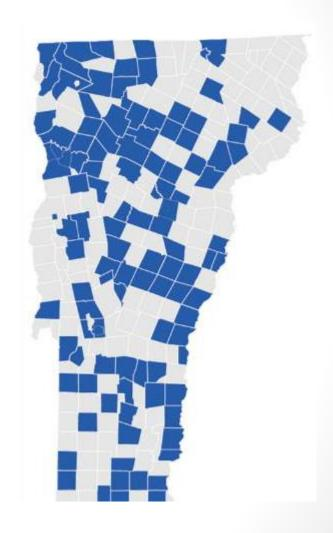


Neighborhoods: 6



Growth Centers: 6

VT DHCD (June 2017)




Act 200 Assessment (2004)

Good:

- Goals framework
- State planning \$
- GIS mapping
- Improved municipal, regional plans


Not so good:

- No coordination
- CORC (repealed 2009)
- State agency plans (consistency w/goals)




Vermont by Design (2006)

- Promise of Act 200 unfulfilled
- No state commitment to longterm planning
- Poor vertical, horizontal communication
- No coordinated state planning
- RPC plans inconsistent
- Process unwieldy, inefficient
- Plans vague, hard to interpret
- Reinstate Office of Planning Coordination
- > Update planning statutes



Regional Planning Assessments





REGIONAL SERVICES REPORT

January 15, 2011

Prepared by the
Vermont Association of Planning & Development Agencies
c/o Two Rivers-Ottauquechee Regional Commission
3117 Rose Hill
Woodstock, VT 05091
802-457-3188

Municipal Planning Surveys



In Sum

Planning today is more...

- Comprehensive
- Technical and sophisticated
- Complicated and messy
- Legally driven

Challenges include...


No state coordination

Median Population, VT Towns: 1,222



VT DHCD

- Planning capacity—volunteers, staff, resources, training
- Lack of good info, commonly accepted forecasts
- Technology, social media
- Community engagement



Part III

PLANNING AND ACT 250

117 Act 250: Party Status

"Parties by Right" under Act 250 include:

- Municipality (legislative body)
- Municipal planning commission
- Regional planning commission
- Affected state agencies
- ➤ Each may address or appeal any or all of the ten Act 250 criteria

117 Act 250: RPC Duties

§ 4345a. Duties of regional planning commissions

A regional planning commission... **shall**:

- (13) Appear before District Environmental Commissions to aid them in making a determination as to the conformance of developments...with the criteria of 10 V.S.A. § 6086.
- (17) As part of its regional plan, define a substantial regional impact, This definition shall be given due consideration, where relevant, in State regulatory proceedings.

117 Act 250: Jurisdiction

Act 250 jurisdiction varies for:

- "10-Acre Towns"—zoning and subdivision (or unified) regulations
 - Commercial, industrial on > 10 acres
 - Subdivisions creating 10+ lots of any size
- "1-Acre Towns" only zoning or subdivision, or no regulations
 - Commercial, industrial on > than 1 acre
 - Subdivisions creating 6+ lots of any size
- State Designated Centers
 - Ex: priority housing projects

117 Act 250: Criteria

 Party status under all 10 criteria – plan policies, maps may inform each

Criterion 10:

- Conform to local, regional plans, improvement program
- If municipal plan is ambiguous, shall consider bylaws that implement, are consistent with plan

Other criteria often considered in relation to plans:

- 5 Traffic
- 6 Educational services
- 7 Municipal, governmental services
- 8 Aesthetics (Quechee Test), Wildlife
- 9A (Growth impacts), 9B (ag soils), 9H (scattered development), 9K (public investments), 9L (settlement patterns)

117 Act 250: Local/State Review

Conditional Use Review (24 V.S.A. § 4414)

One or more review criteria under **10 V.S.A. § 6086** may be adopted as standards for use in conditional use review

Local Act 250 Review (24 V.S.A. § 4420)

- On the record review of municipal impacts caused by "development" or "subdivision" as defined under Act
 250 under criteria 6, 7, 10
- Local determinations serve as presumptions under Act 250

117 Act 250: Regional v. Municipal

In Act 250 proceedings, when the provisions of a regional or municipal plan are relevant to the determination of any issue:

- (1) the provisions of the regional plan shall be given effect to the extent that they are not in conflict with the provisions of a duly adopted municipal plan;
- (2) to the extent that such a conflict exists, the regional plan shall be given effect if it is demonstrated that the project under consideration...would have a substantial regional impact.

Quechee Highlands: Exit 1



Source: VT Agency of Natural Resources

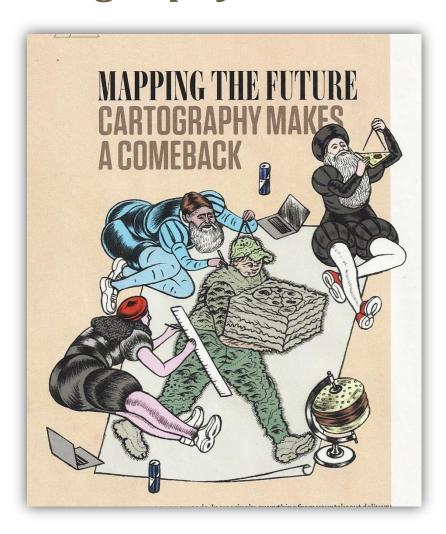
The Exit 1 interchange is not an 'existing or planned settlement center' under the regional plan, and therefore, it is not an appropriate location for major development.

VT Supreme Court, In re B&M Realty (2016)

117 Act 250: Plan Language

- 1979 ...Plans are not written like zoning bylaws...but this does not mean that they are legally meaningless
- 1996... a "specific" plan policy:
 - Pertains to the area
 - Guides or proscribes conduct or land use within the area
 - Is sufficiently clear to guide the conduct of an average person, using common sense and understanding
- 2005... Despite fact that plans are abstract and advisory, Commissioners are obliged to give them regulatory effect.
 - Two questions are asked:
 - Are the plan's provisions specific or ambiguous?
 - Is the language in the plan "mandatory" or merely "guidance"? [Ex: "should" vs. "shall"]

Cartography is the New Code...



Where development occurs is as important as how it occurs – maps matter...

Wired (Nov 2017)

Is Fundamental Change Afoot...?

What we face...

- Climate change
- Effects of the past
- Diminishing, finite resources
- Aging infrastructure
- Demographic, economic, social shifts
- Rapid technological advances
- Increasing complexity
- Decreasing affordability
- Changing values?






PKSB Architects



Vermont 2075?

- ➤ How do we address changing definitions of "community" and "place"?
- How do we manage the increasing complexities and cost of governance?
- ➤ How do we adapt our 19th century landscape to meet 21st century realities and needs?



If you don't know where you are going, you'll end up someplace else.

— <u>Yogi Berra</u>