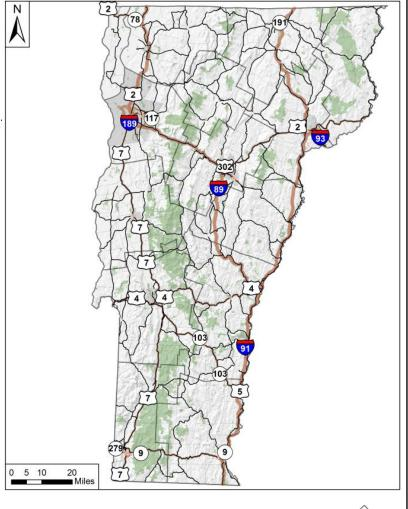


Project Purpose

Overall Project Goal: Develop a comprehensive improvement plan that identifies opportunities to enhance bicycle accommodations on the highes ranked bicycle corridors on the State highway system.

- Phase I (current phase): Classify the state highway system into three or four bicycle route tiers based on their location, connectivity, and desirability.
- Phase II: Identify critical infrastructure deficiencies and gaps in the top-tier bicycle corridors.
- Phase III: Identify specific improvements (e.g., signage, striping, widening, etc.) to address the identified gaps in the top-tier bicycle corridors.





Steering Committee

This project relies on input from a diverse group of stakeholders. To ensure we are planning around the needs of ALL cyclists, our steering committee represents many interests.

EXTERNAL

- Rutland Regional Planning Commission
- Northeastern Vermont Development Association
- Tourism & Marketing
- Agency of Commerce & Community Development
- Vermont Bicycle and Pedestrian Coalition
- VBT Bicycling & Walking Vacations
- Green Mountain Bicycle Club
- American Council of Engineering Consultants

VTrans

- Policy & Planning
- Bicycle and Pedestrian
- Operations & Maintenance
- Paving & Roadway
- Asset Management

Consultants

- RSG
- Alta Planning & Design
- Local Motion

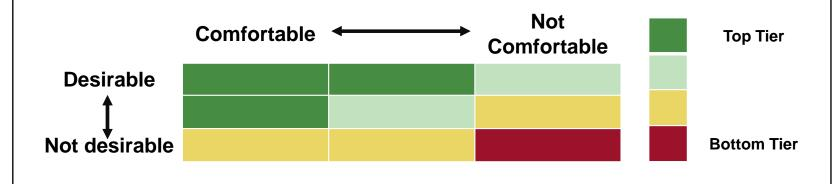


Approach to categorizing roads for on-road biking

Phase I will categorize state roads into categories or tiers based on:

"Desirability" - Where do Vermonters and visitors want to ride bikes; and

"Suitability" - Condition and safety of a roadway for bicycling



VTrans Brings for baller

Where do Vermonters want to ride?

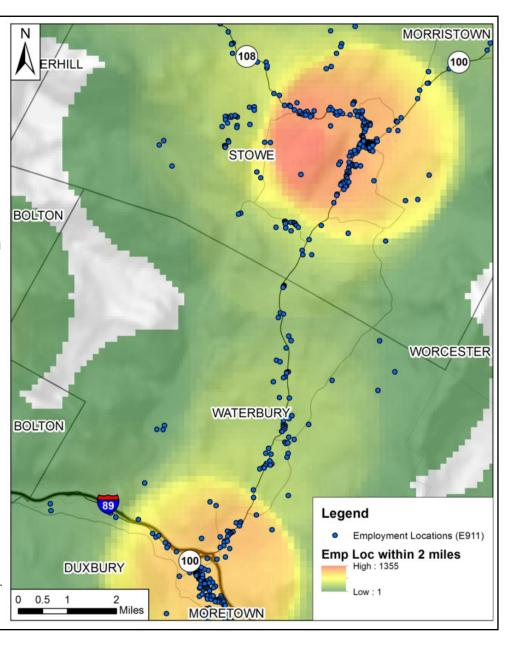
Consider destinations within typical trip length (VT 100 Example)

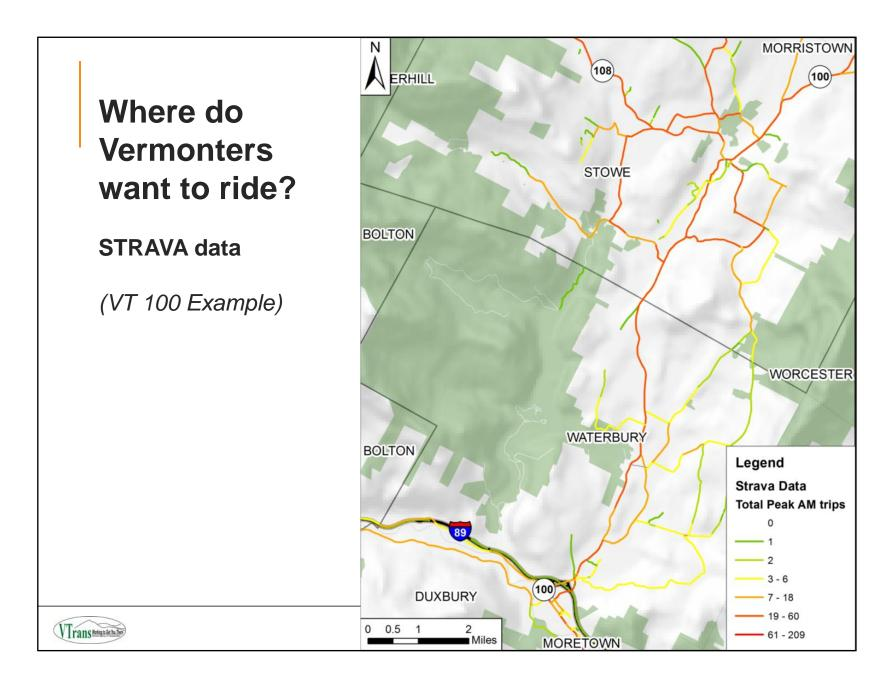
DESTINATION TYPES

- Homes
- Employment
- Shopping
- Schools
- Transit
- Libraries
- Trails

VTrans Being & Get the Ben







Where do Vermonters want to ride?

Public input

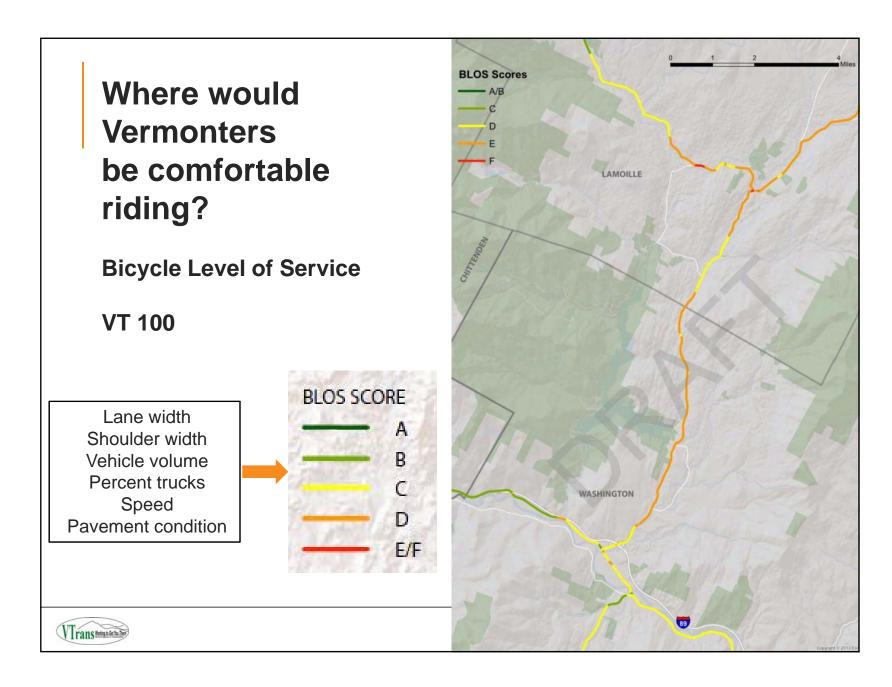
(VT 100 Example)

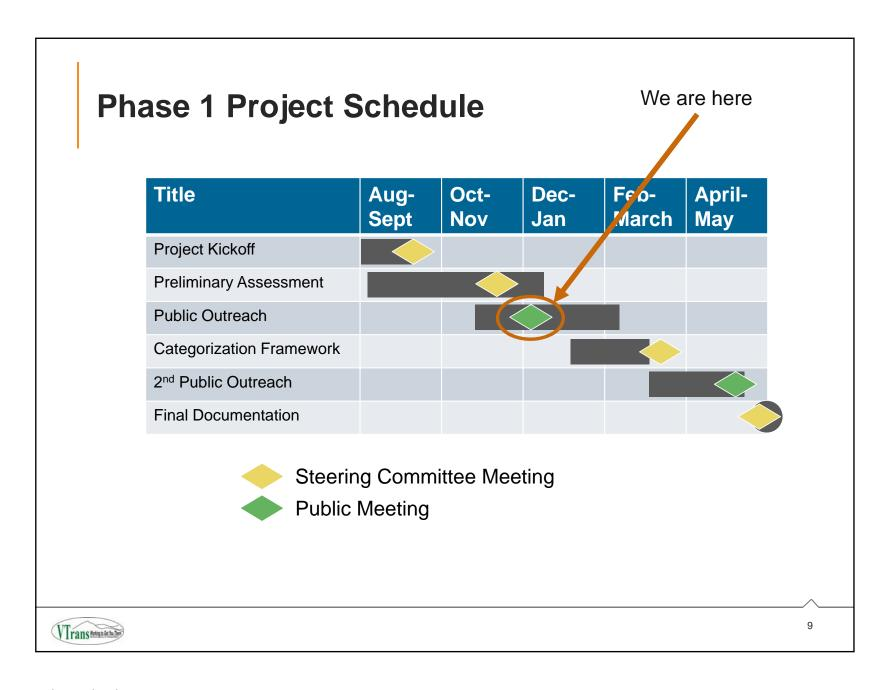
WIKI-MAP LINK





/





Project website & email address



- Project website
 - Main portal for communicating and storing information to share with the public
 - Direct access to project map
 - http://vtransplanning.vermont.gov/bikeplan
- Project email:
 - Vermontbike@gmail.com
- 2nd Public Meeting:
 - April 30, 2015 6:00-8:00 pm

