Vermont Natural Resources Conservation Districts

- State Natural Resources Conservation Council
- 14 Natural Resources Conservation Districts
- Vermont Association of Conservation Districts






LOCAL WORK, STATEWIDE PROGRESS

Conservation Districts coordinate financial, technical and educational resources locally for the conservation of soil, water and other natural resources. While our state agency, the Natural Resources Conservation Council (NRCC) manages the Conservation Districts' legislative and statutory responsibilities and works as a forum for landowners and Districts to interface with state and federal policy makers, the **14 Conservation Districts** write over 80 grants to implement projects and programs to address key local resource concerns. The Vermont Association of Conservation Districts (VACD) oversees regional and statewide programing while providing overall leadership and communications support. Together, the Conservation Districts are making critical and coordinated statewide progress toward to the goal of improving water quality and conserving Vermont's natural resources.

Annual Report

June 2015-July 2016



Key Projects & Programs
Land Treatment Planning
Stormwater Master Planning
Iutrient Management Planning Assistance
River Corridor & Basin Planning
Small Farm Outreach
Trees for Streams & Lakeshore Buffering
Portable Skidder Bridge Rentals
Aquatic Organism Passage Restoration
Rural Fire Protection
Green Stormwater Infrastructure

2016 Project Highlights & Results

STORMWATER REMEDIATION

Rainfall in developed areas has unique effects on water quality and the hydrologic balance of a watershed. Impervious surfaces—including rooftops, roads, sidewalks, parking lots, and compacted soils—increase the amount of water and pollutants entering streams that would otherwise infiltrate into the ground and reduces groundwater recharge. Conservation Districts work to **identify and install Green Stormwater Infrastructure (GSI) practices and stormwater retrofits** to increase infiltration, reduce stormwater runoff and improve water quality.

# Practices Identified	# Practices Scheduled for Implementation	# Practices Installed	# Gallons Stormwater Treated	# Acres Impervious Surface Treated	# Rainbarrels Distributed	# Landowners Partnered on Stormwater Practices	# of Towns Partnered on Stormwater Practices
100	34	11	42,768	20	81	42	11







Implementation of a stormwater mitigation project at the Rumney Memorial School in Middlesex, installed by the Winooski Conservation District

Suds found in a catch basin in St. Johnsbury which drains to the river, identified in an Illicit Discharge Detection & Elimination Study and corrected thru outreach

Infiltration gallery at Morristown Elementary School, a Green Stormwater Infrastructure (GSI) practice installed by the Lamoille County Conservation District

WATERSHED CONSERVATION & RESTORATION



Trees for Streams volunteers from Lamoille Union HS

The Conservation Districts' signature riparian buffer program, **Trees for Streams**, has been active since 1999 and expanded from a program at the Lamoille County Conservation District to a key statewide District program offered everywhere. The program focuses on installing vegetated buffers along streams to enhance riparian habitat, improve stream health and floodplain function, and protect water quality. To date the program has installed buffers along 9 linear miles of streams. Conservation Districts coordinate a wide range of watershed restoration projects to improve water quality and restore habitat, including buffer plantings on non-agricultural land, culvert replacements to restore fish passage, road erosion mitigation, stream assessments, and basin planning activities.

# Linear Feet Buffer Plantings	# Habitat Restoration Projects Installed	# Linear Feet Drainage Improved	# Culvert Designed for Replacement/ Retrofit	
24,248	6	200	5	



Gully Restoration in the Town of Hyde Park, VT



Watershed signage by Rutland NRCD



Culvert with no aquatic organism passage prepared for replacement in Danville, VT

2016 Project Highlights & Results

AGRICULTURAL WATER QUALITY ASSISTANCE



Winooski Conservation District's Aerator Rental Program, providing opportunities for farms to learn about and implement conservation tillage practices The Conservation Districts along with Vermont Association of Conservation Districts (VACD) staff are directly assisting farming operations to balance farming operations with healthy waterways. In 2016, twenty VACD technical staff helped farmers plan for and implement conservation practices to improve water quality throughout Vermont and assisted farmers in accessing financial support to complete these practices.

# Farms On-site Assistance	# Soil Samples Completed	# Manure Samples Completed	# Land Treatment Plans Completed	# Nutrient Management Plans Developed
1060	930	65	60	50

RCPP Nutrient Management Planning Assistance



Conservation Districts assisted Small Farm Operations (SFOs) develop Nutrient Management Plans (NMPs) with the collection of field and farm data, preparation of maps and organization of records.

Once prepared, farms enroll in University of Vermont Extension's winter class called, "Digging In: A Nutrient Management Class for Farmers" and write their own NMP. *Funded by USDA Regional Conservation Partnership Program (RCPP)*



Collecting soil samples in the Mississquoi Watershed with RCPP farmer and the Orleans County Conservation District

Required Agricultural Practices (RAPs) Small Farm Outreach



Conservation Districts held public meetings across the state for small farms to learn more about the new proposed RAPs and Small Farm Certification

> with staff from the Agency of Agriculture Food & Markets. The meetings involved a review of the timeline, purpose and content of the new law, and offered opportunities for feedback and resources to support small farms through the

# Linear Feet Livestock Exclusion Fencing Installed	# Acres Buffer Plantings	# Referrals to Federal & State Programs	# of Acres Conservation Tillage	# of Agricultural Best Management Practices Installed
3590	35.4	61	3787	124
3330	5514	01	5/0/	

OUTREACH & EDUCATION



Participants in the Otter Creek Conservation District's **Conservation Bus Tour**, pictured left, viewed and discussed conservation practices on farms, cover crop field trials, farm equipment use such as manure

injection, and shared resources on conservation programs for farms in Addison County and the Lake Champlain Basin.



Ottauquechee Conservation District's **River Road Show** has provided educational opportunities on river dynamics using the "flume" or river process simulator. The program was "on the road" for 162 days in 2016 with 40 training events.

PORTABLE SKIDDER BRIDGE RENTALS

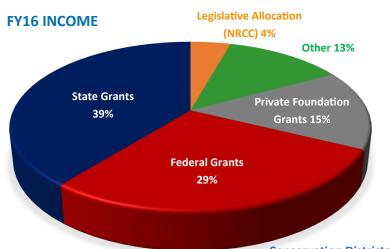


Conservation Districts around the state provide Portable Skidder Bridges for rent to help protect waterways during logging operations. Pictured is an installed bridge and discussion of proper use



and installation of bridges in the Winooski Conservation District; and students from Stafford Technical Center working with the Poultney Mettowee Conservation District after building a new bridge.

Fiscal Year 2015-2016 Financial Report



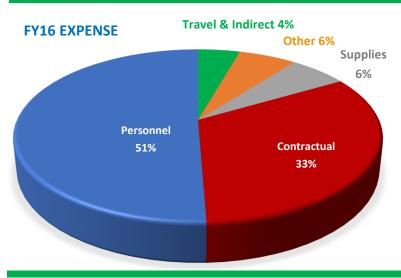
FY16 Income to Vermont Association of Conservation Districts (VACD) and 14 Conservation Districts

State Grants	\$1,020,258.82
Federal Grants	\$738,497.83
Private Foundation Grants	\$397,676.86
Other Sales, Town Appropriations, Local Contracts	\$329,522.94
Legislative Allocation State Natural Resources Conservation Council	\$112,000.00

Conservation Districts and VACD leveraged \$22 for every \$1 provided by the VT Legislature

Title 10: Conservation and Development; Chapter 31: Soil Conservation Act

Conservation Districts exist in Vermont State Statute and have specific duties and responsibilities mandated by law. Currently, Conservation Districts receive \$112,000 allocated by the legislature through the VT Agency of Agriculture Food & Markets to the State Natural Resources Conservation Council (NRCC), which provides just under \$7000 to each District. To meet their responsibilities and implement projects and programs, Conservation Districts and VACD must raise additional funding primarily through grants.



STAFF & SUPERVISORS

Each of the 14 Conservation Districts has a District Manager and a five-member Board of Supervisors who must be landowners within the District, with some additional technical staff and summer interns. VACD has 25 statewide staff



Winooski Conservation District Board of Supervisors

who work cooperatively with Conservation Districts, USDA Natural Resources Conservation Service, and the VT Agency of Agriculture to implement regional and statewide programming. The VACD board is made up of Supervisors from Conservation Districts around the state.



RURAL FIRE PROTECTION

VACD works with the Vermont Rural

Fire Protection Task Force to assist local fire departments and towns in their efforts to improve safety and welfare of Vermont communities by



Dry hydrant installed in Enosburg

reducing the risk of injury, loss of life, and damage to property and natural resources in rural areas.

# Dry Hydrants Designed	# Dry Hydrants Installed	# Towns Served
43	32	45

Thank you Partners & Financial Supporters

VT Agency of Agriculture Food & Markets USDA Natural Resources Conservation Service Ecosystem Restoration Program Vermont Watershed Grants US Fish & Wildlife Service Lake Champlain Basin Program VT Department of Public Safety VT Department of Environmental Conservation Vermont Regional Planning Commissions New England Grassroots Environmental Fund Upper Connecticut Mitigation & Enhancement Fund VT Department of Forest Parks & Recreation USDA Farm Service Agency Municipalities, Landowners & Businesses

Vermont Association of Conservation Districts

Jill Arace, Executive Director PO Box 566 Waitsfield, VT 05673-0566 802-496-5162 jillarace@gmail.com www.vacd.org

State Natural Resources Conservation Council

481 Summer Street, Suite 202 St. Johnsbury, VT 05819 802-748-3885 x110 kerry.obrien@vt.nacdnet.net

Vermont Conservation District Directory, see insert